Kenaí Península Borough

Assembly Meeting May 1, 2012 7:00 P.M.

Assembly Chambers, 144 North Binkley Street, Soldotna

May 2012 Monthly Planner

Sunday	Monday	Tuesday	Wednesday	Thursday	Friday	Saturday
1 2 8 9 15 16	Apr 2012 F S T W T F S 3 4 5 6 7 10 11 12 13 14 17 18 19 20 21 24 25 26 27 28] 7:00: PM Assembly Meeting	2 6:00 PM Cooper Landing APC	3 7:00 PM Hope/Sunrise APC	4	5
6	7 7:00 PM SBCF SA	8 12:00 PM Lowell Point Emergency SA 5:30 PM Nikiski Senior 7:30 PM Bear Creek Fire	9 7:30 PM Nikiski Fire SA	10 6:30 PM South Pen Hospital SA 7:00 PM KESA	11	12
13	14 5:30 PM Plat Committee & 7:30 PM Planning Commission	15 7:00 PM Assembly Meeting	16 7:00 PM Anchor Point APC	17 7:00 PM CES	18	19
20	21 5:30 PM CPGH SA 6:00 PM Anchor Point Fire 7:00 PM SBCF SA	22	23	24	25	26
27	28 7:00 PM North Pen RSA Borough Holiday: Memorial Day	29 5:30 PM Plat Committee & 7:30 PM Planning Commission	30	31	· · · · · · · · · · · · · · · · · · ·	m 2012 W T F S 1 2 6 7 8 9 13 14 15 16 20 21 22 23 27 28 29 30

APC = Advisory Planning Commission; FSA = Fire Service Area; SA = Service Area; MAG = Mayor's Advisory Group

June 2012

Monthly Planner

Sunday	Monday	Tuesday	Wednesday	Thursday	Friday	Saturday
	May 2012 S M T W T 1 2 3 3 3 1 2 3 6 7 8 9 10 13 14 15 16 17 20 21 22 23 24 27 28 29 30 31	F S M 4 5 1 2 0 11 12 8 9 7 18 19 15 16 4 25 26 22 23	Jul 2012 T W T F S 3 4 5 6 7 10 11 12 13 14 17 18 19 20 21 24 25 26 27 28 31		1	2
3	4 7:00 PM SBCF SA	5 7:00 PM Assembly Meeting	6:00 PM Cooper Landing APC	7 7:00 PM Hope/Sunrise APC	8	9
10	11 5:30 PM Plat Committee & 7:30 PM Planning Commission	12:00 PM Lowell Point Emergency SA 5:30 PM Nikiski Senior 7:30 PM Bear Creek Fire	13 7:30 PM Nikiski Fire SA	14 6:30 PM South Pen Hospital SA 7:00 PM KESA	15	16
17	18 5:30 PM CPGH SA 6:00 PM Anchor Point Fire 7:00 PM SBCF SA	19 7:00 PM Assembly Meeting	20 7:00 PMAnchor PointAPC	21 7:00 PM CES	22	23
24	25 5:30 PM Plat Committee & 7:30 PM Planning Commission 7:00 PM North Pen RSA	26	27	28	29	30

APC = Advisory Planning Commission; FSA = Fire Service Area; SA = Service Area; MAG = Mayor's Advisory Group

May 2012 - December 2012

Assembly Yearly Planner

May 2012									
S	Μ	Т	W	Т	F	S			
		1	2	3	4	5			
6	7	8	9	10	11	12			
13	14	B	16	17	18	19			
20	21	22	23	24	25	26			
27	28	29	30	31					

	Jun 2012									
S	Μ	Т	W	Т	F	S				
_					1	2				
3	4	6	6	7	8	9				
10	11	12	13	14	15	16				
17	18	1	20	21	22	23				
24	25	26	27	28	29	30				

		Ju	20	12		
S	Μ	Т	W	Т	F	S
1	2	9	9	5	6	7
8	9	10	11	12	13	14
15	16	17	18	19	20	21
22	23	24	25	26	27	28
29	30	31				

		Au	g 20	12		
S	Μ	Т	W			S
			1	2	3	4
5	6	0	8	9	10	11
12	13	14	15	16	17	18
19	20	1	22	23	24	25
26	27	28	29	30	31	



		Oc	t 20	12		
S	Μ	Т	W	Т		S
_	1	0	3	4	5	6
7	8	۲	10	11	12	13
14	15	16	17	18	19	20
21	22	1	24	25	26	27
28	29	30	31			

MAY

- 1 Assembly Meeting
- 15 Assembly Meeting
- 28 Borough Holiday: Memorial Day

JUNE

- 5 Assembly Meeting
- ¹⁹ Assembly Meeting

JULY

- **3** Assembly Meeting
- 4 Borough Holiday: Independence Day
- 13 7/13-7/17 NACo Annual Conf. (New Mexico)

AUGUST

- 7 Assembly Meeting
- 21 Assembly Meeting
- 28 Primary Election

SEPTEMBER

- ³ Borough Holiday: Labor Day
- 4 Assembly Meeting
- 18 Assembly Meeting (Homer)

OCTOBER

- 2 Borough Election
- 9 Assembly Meeting

23 Assembly Meeting

NOVEMBER

- **6** General Election
- 12 11/12-11/16 AML Annual Conf. (Anchorage)

Borough Holiday: Veterans Day

- **20** Assembly Meeting
- 22 Borough Holiday: Thanksgiving
- 23 Borough Holiday: Thanksgiving

DECEMBER

- 4 Assembly Meeting
- 24 Borough Holiday: Christmas Eve
- 25 Borough Holiday: Christmas



		De	c 20	12		
S	Μ	Т	W	Т	F	S
						1
2	3		5	6	7	8
9	10	11	12	13	14	15
16	17	18	19	20	21	22
23	24	25	26	27	28	29
30	31					

		Jan	20	13		
S	Μ	Т	W	Т	F	S
		1	2	3	4	5
6	7	8	9	10	11	12
13	14	15	16	17	18	19
20	21	22	23	24	25	26
27	28	29	30	31		

	Feb 2013									
S	Μ	Т	W	Т	F	S				
					1	2				
3	4	5	6	7	8	9				
10	11	12	13	14	15	16				
17	18	19	20	21	22	23				
24	25	26	27	28						

	Mar 2013									
S	Μ	Т	W	Т	F	S				
					1	2				
3	4	5	6	7	8	9				
10	11	12	13	14	15	16				
17	18	19	20	21	22	23				
24	25	26	27	28	29	30				
31										

Apr 2013									
S	Μ	Т	W	Т	F	S			
	1	2	3	4	5	6			
7	8	9	10	11	12	13			
14	15	16	17	18	19	20			
21	22	23	24	25	26	27			
28	29	30							

Assembly Meeting Schedule

TUESDAY, MAY 1, 2012

- **2:30 PM** Finance Committee
- 4:00 PM Lands Committee
- 4:15 PM Policies and Procedures Committee
- 7:00 PM Regular Assembly Meeting

Above listed meetings will be held in:

Assembly Chambers George A. Navarre Kenai Peninsula Borough Administration Building 144 North Binkley Street, Soldotna, Alaska

Finance Committee

May 1, 2012		2:30 PM	Assembly Chambers George A. Navarre Kenai Peninsula Borough Administration Building, Soldotna
Е	Bill Smith,	hair Ray Tauriainen, Vice Chair	All Assembly Members
		AGENDA	
ITEN	IS NOT	PPEARING ON THE REGULAR MEETIN	G AGENDA
	1.	Non-Departmental Budget Presentations	
		. CARTS (10 minutes)	
		. Kenai Peninsula Tourism Marketing Cou	ncil (10 minutes)
		. Kenai Peninsula Economic Development	District (10 minutes)
		. University of Alaska – SBDC Program (1	0 minutes)
М.	PUBL	C HEARINGS ON ORDINANCES	
		Ordinance 2011-19-83: Appropriating \$26,145.8 the Purchase of Supplies and Equipment by the Service Area (Mayor, McClure)	Lowell Point Emergency
		Ordinance 2011-19-84: Appropriating \$40,0 Government Capital Project Fund to Provide Remodeling of the Legal and Finance Departme Upgrades at the Borough Administration Buildin	Additional Funding for ents and \$40,000 for ADA
	7.	Ordinance 2012-11: Authorizing the Acceptance enior Citizen Grant Application for the Seldovi Mayor)	ia Senior Citizen Program
0.	NEW I	USINESS	
	1.	Bid Awards	
		a. <u>Resolution 2012-033</u> : Authorizing Roa Improvement Project: Ravenwood Str Award and Allocation (Mayor)	reet #W7RAV Contract

*b.	<u>Resolution 2012-034</u> : Authorizing Road Service Area Capital Improvement Project: Yale Street and Princeton Avenue #W6YAL Contract Award and Allocation (Mayor)
*c.	Resolution 2012-035: Authorizing Road Service Area Capital Improvement Project: Ruffed Grouse Road #W1RUF Contract Award and Allocation (Mayor)
*d.	<u>Resolution 2012-036</u> : Authorizing Road Service Area Capital Improvement Project: Juel Avenue, Nielson Street and Kenaitze Avenue #W1JUE Contract Award and Allocation (Mayor)
*e.	Resolution 2012-037: Authorizing Road Service Area Capital Improvement Project: Golden Eagle Avenue and Chisik Street #C5GOL Contract Award and Allocation (Mayor)
Resolu	ations
*с.	Resolution 2012-040: Authorizing Community Revenue Sharing Program Expenditures for the Unincorporated Community of Nanwalek (Mayor)
*d.	<u>Resolution 2012-041</u> : Authorizing Unexpended Funds from the Port Graham Landfill Feasibility Study Capital Project Be Transferred to the Central Peninsula Landfill Truck Scale Replacement Capital Project to Cover Cost in Excess of the Budgeted Amount (Mayor)
Ordina	ances
*a.	Ordinance 2011-19-86: Accepting and Appropriating a Grant in the Amount of \$432,837 from the State of Alaska Division of Homeland Security and Emergency Management on Behalf of the Road Service Area to Complete a Catch Basin and Culvert Drainage Project (Mayor) (Hearing on 06/05/12)
*d.	Ordinance 2012-19: Appropriating Funds for Fiscal Year 2013 (Mayor) (Hearings on 05/15/12 and 06/05/12)
	[Clerk's note: Finance Director requested 20 minutes for budget presentation.]
Other	
*a.	Requesting a Formal Assembly Protest to the Renewal of the Following Liquor License Due to Unpaid Taxes
	Business Name Location
	Trophy King Lodge Anchor Point, AK

*Consent Agenda Items

2.

3.

4.

Lands Committee

Sue McClure, Chair	Brent Johnson, Vice Chair	Ray Tauriainen
May 1, 2012	4:00 PM	Assembly Chambers George A. Navarre Kenai Peninsula Borough Administration Building, Soldotna

AGENDA

M. PUBLIC HEARINGS ON ORDINANCES

*Consent Agenda Items

Kenai Peninsula Borough Assembly **Policies and Procedures Committee**

May 1, 2012	4:15 PM	Assembly Chambers George A. Navarre Kenai Peninsula Borough Administration Building, Soldotna
Mako Haggerty, Cha	r Charlie Pierce, Vice Chair	Linda Murphy
	AGENDA	
K. MAYOR'S	REPORT	
1. Asser	nbly Requests/Responses - None.	
2. Agree	ments and Contracts	
a.	Authorization to Award Contract for Pro Homer High School Track Renovation to	
b.	Request for Waiver of Formal Bidding P Portable Generator from Totem Equipme	
с.	Authorization to Award a Contract for the Package for the North Peninsula Recree Playground to Playcraft Direct	eation Center Community
d.	Authorization to Award Contract for Sol Monitoring Program Professional Service	
3. Other		
a.	Revenue Expenditure Report March, 201	224
b.	Budget Revisions March, 2012	
с.	Project Reports March 31, 2012	
d.	Investment Portfolio Report March 31, 20	01251

M. PUBLIC HEARINGS ON ORDINANCES

 Ordinance 2012-07: Amending KPB Titles 2—Administration,
 4—Elections and 16—Service Areas to Provide that All Kenai Peninsula Borough Service Area Boards are Appointed Instead of Elected (Murphy)60

- 4. <u>Ordinance 2012-08</u>: Amending the Borough Code to Revise Assembly and School Board District Boundaries and Providing for Truncation of the Term for Assembly Seat Number 2, Kenai (Redistricting Committee)......138

O. NEW BUSINESS

- 2. Resolutions
 - *a. <u>Resolution 2012-038</u>: Supporting the Seward/Kenai Peninsula Highway Transportation Corridor Safety Initiative (Mayor)......228
- 3. Ordinances

- 4. Other

Business Name

Location

Longmere Lake Liquor Store

Sterling, AK

*Consent Agenda Items

Kenai Peninsula Borough

Assembly Agenda

May 1, 2012 - 7:00 PM		Regular Meeting	Borough Assembly Chambers, Soldotna, Alaska
Gary Knopp	A. B.	CALL TO ORDER PLEDGE OF ALLEGIANCE	
Assembly President Seat 1 - Kalifornsky Term Expires 2012	C.	INVOCATION	
Charlie Pierce Assembly Vice President Seat 5-Sterling/Funny	D.	ROLL CALL	
River Term Expires 2014	E.	COMMITTEE REPORTS	
Mako Haggerty Assembly Member Seat 9 - South Peninsula Term Expires 2012	F.	APPROVAL OF AGENDA AND CONS (All items listed with an asterisk (*) are considered the Assembly and will be approved by one motion of these items unless an Assembly Member so re removed from the Consent Agenda and considered	d to be routine and non-controversial by n. There will be no separate discussion equests, in which case the item will be
Brent Johnson Assembly Member Seat 7 - Central	G.	APPROVAL OF MINUTES	
Term Expires 2013		*1. April 17, 2012 Regular Assembly	Meeting Minutes1
Sue McClure Assembly Member Seat 6 - East Peninsula Term Expires 2012	Н.	COMMENDING RESOLUTIONS AND	
Linda Murphy Assembly Member Seat 4 - Soldotna		 A Commending Resolution Rec Alaskan Coastal Studies, formerl Bay Society, for 30 Years of Servi 	ly known as China Poot
Term Expires 2013 Hal Smalley Assembly Member		2. Mayor's Proclamation Declar "Motorcycle Awareness Month"	ring May, 2012 as
Seat 2 - Kenai Term Expires 2014		3. Mayor's Proclamation Declaring Awareness Month"	
Bill Smith Assembly Member Seat 8 - Homer Term Expires 2014	I.	PRESENTATIONS WITH PRIOR NO	TICE (20 minutes total)
Ray Tauriainen Assembly Member Seat 3 - Nikiski Term Expires 2013	J.	1. David B. Thomas, PE "Matti's Far PUBLIC COMMENTS ON ITEMS I AGENDA (3 minutes per speaker; 20 minutes a	NOT APPEARING ON THE

К.	MAY	AYOR'S REPORT		
	1.	Assen	nbly Requests/Responses – None.	
	2.	Agree	ments and Contracts	
		a.	Authorization to Award Contract for Professional Services for the Homer High School Track Renovation to USKH, Inc	
		b.	Request for Waiver of Formal Bidding Procedures for Purchase of Portable Generator from Totem Equipment & Supply, Inc20	
		c.	Authorization to Award a Contract for the Playground Equipment Package for the North Peninsula Recreation Center Community Playground to Playcraft Direct	
		d.	Authorization to Award Contract for Solid Waste Facilities Water Monitoring Program Professional Services to Shannon & Wilson23	
	3.	Other		
		a.	Revenue Expenditure Report March, 201224	
		b.	Budget Revisions March, 201227	
		c.	Project Reports March 31, 2012	
		d.	Investment Portfolio Report March 31, 2012	
L.	ITEM	IS NOT	COMPLETED FROM PRIOR AGENDA – None.	
М.	PUBL	 PUBLIC HEARINGS ON ORDINANCES (Testimony limited to 3 minutes per speaker) 1. Ordinance 2011-19-83: Appropriating \$26,145.80 from Fund Balance for the Purchase of Supplies and Equipment by the Lowell Point Emergency Service Area (Mayor, McClure) (Referred to Finance Committee)		
	1.			
	2.	2. <u>Ordinance 2011-19-84</u> : Appropriating \$40,000 from the General Government Capital Project Fund to Provide Additional Funding for Remodeling of the Legal and Finance Departments and \$40,000 for ADA Upgrades at the Borough Administration Building (Mayor) (Referred to Finance Committee)		

3.	Ordinance 2012-07: Amending KPB Titles 2—Administration, 4—Elections and 16—Service Areas to Provide that All Kenai Peninsula Borough Service Area Boards are Appointed Instead of Elected (Murphy) (Referred to Policies and Procedures Committee)		
	Ordinance 2012-07 (Knopp/Johnson) Substitute: Amending KPB Title 16—Service Areas to Provide for the Board Members of Each Service Area to be Appointed Instead of Elected Subject to Approval by the Voters of Each Service Area (Knopp, Johnson) (Referred to Policies and Procedures Committee)		
4.	Ordinance 2012-08: Amending the Borough Code to Revise Assembly and School Board District Boundaries and Providing for Truncation of the Term for Assembly Seat Number 2, Kenai (Redistricting Committee) (Referred to Policies and Procedures Committee)		
5.	Ordinance 2012-09: Amending KPB 4.50.015 and Designating Absentee By-Mail Precincts as Authorized in Alaska Statute 29.26.010 (Knopp at the Request of the Borough Clerk) (Referred to Policies and Procedures Committee)		
6.	Ordinance 2012-10: Authorizing a Land Exchange to Facilitate a Joint Plan of Subdivision with Cook Inlet Region, Inc. for Widgeon Woods Phase 2 Subdivision (Mayor) (Referred to Lands Committee)		
7.	Ordinance 2012-11: Authorizing the Acceptance of the FY2013 Late-Filed Senior Citizen Grant Application for the Seldovia Senior Citizen Program (Mayor) (Referred to Finance Committee)		
UNFINISHED BUSINESS - None.			
NEW	BUSINESS		
1.	Bid Awards		
	*a. Resolution 2012-033: Authorizing Road Service Area Capital		

N.

0.

- *c. <u>Resolution 2012-035</u>: Authorizing Road Service Area Capital Improvement Project: Ruffed Grouse Road #W1RUF Contract Award and Allocation (Mayor) (Referred to Finance Committee)213

- 2. Resolutions

 - *c. <u>Resolution 2012-040</u>: Authorizing Community Revenue Sharing Program Expenditures for the Unincorporated Community of Nanwalek (Mayor) (Referred to Finance Committee)......234
 - *d. <u>Resolution 2012-041</u>: Authorizing Unexpended Funds from the Port Graham Landfill Feasibility Study Capital Project Be Transferred to the Central Peninsula Landfill Truck Scale Replacement Capital Project to Cover Cost in Excess of the Budgeted Amount (Mayor) (Referred to Finance Committee)......237
- 3. Ordinances

	*b.	Ordinance 2012-13: Stating Non-Over Volunteer Fire Department Being Volunteer Fire Department to Pherometry Lowell Point Area of the Kenai (Hearing on 06/05/12) (Referred Committee)	Recognized by the State as a rovide Fire Protection in the Peninsula Borough (McClure)	
	*c.	Ordinance 2012-14: Amending KPE Description of the Kachemak Emer to Make it Consistent with the Rece Boundary Legal Description Due to on 06/05/12) (Referred to Policies a	rgency Service Area Boundary ently Amended Kachemak City	
	*d.	Ordinance 2012-19: Appropriating Funds for Fiscal Year 2013 (Mayor) (Hearings on 05/15/12 and 06/05/12) (Referred to Finance Committee)		
4.	Other			
	*a.	Requesting a Formal Assembly P Following Liquor License Due to Finance Committee)		
		Business Name	Location	
		Trophy King Lodge	Anchor Point, AK	
	*b.	Requesting a Formal Assembly P Following Liquor License Due to Ordinances and Regulations (Referr Committee)	Non-Compliance of Borough red to Policies and Procedures	
		Business Name	Location	
		Longmere Lake Liquor Store	Sterling, AK	
PUBL speaker		OMMENTS AND PUBLIC PRES	SENTATIONS (3 minutes per	
ASSEMBLY MEETING AND HEARING ANNOUNCEMENTS				
1.	May 1	5, 2012 Regular Assembly Meeting	7:00 PM Soldotna	

R. ASSEMBLY COMMENTS

P.

Q.

- S. **PENDING LEGISLATION** (This item lists legislation which will be addressed at a later date as noted.)
 - 1. <u>Resolution 2011-108</u>: Approving a New Senior Clerk Typist Classified Position in the River Center Department (Mayor) (Referred to Policies and Procedures Committee) *TABLED 01/17/12*
 - 2. Ordinance 2011-36: Amending KPB 14.40.155 Temporary Road Closure, to Clarify and Expand the Reasons and Procedure for Closing Borough Roads and Rights-of-Way (Mayor) (Referred to Policies and Procedures Committee) *TABLED 12/06/11*
 - 3. <u>Ordinance 2011-19-82</u>: Appropriating Supplemental Funding to the Borough's Health Insurance Fund to Cover Estimated Cost to be Incurred to the Borough's Health Care Plan for FY2012 (Mayor) (Hearing on 05/15/12) (Referred to Finance Committee)
 - 4. <u>Ordinance 2011-19-85</u>: Appropriating \$45,058.74 in Donations for the Nikiski Community Playground Project (Mayor) (Hearing on 05/15/12) (Referred to Finance Committee)
 - 5. <u>Ordinance 2012-06</u>: Amending KPB 21.18.081, 21.18.100 and 21.18.140 to Permit Certain Structures in Tidally Inundated Areas, and Conditionally Permit Certain Structures Within the Habitat Protection District and Adding Definitions (Smith, Haggerty) (Final Hearing on 05/15/12) (Referred to Policies and Procedures Committee)
 - 6. <u>Ordinance 2012-12</u>: Reducing Disposal Fees for AIMM Technologies, Inc. for up to 3,000 tons of Special Waste (Mayor) (Hearing on 05/15/12) (Referred to Policies and Procedures Committee)

T. INFORMATIONAL MATERIALS AND REPORTS

U. NOTICE OF NEXT MEETING AND ADJOURNMENT

The next meeting of the Kenai Peninsula Borough Assembly will be held on May 15, 2012, at 7:00 P.M. in the Borough Assembly Chambers, Soldotna, Alaska.

This meeting will be broadcast on KDLL-FM 91.9 (Central Peninsula), KBBI-AM 890 (South Peninsula), K201AO-FM 88.1 (East Peninsula).

Copies of agenda items are available at the Borough Clerk's Office in the Meeting Room just prior to the meeting. For further information, please call the Clerk's Office at 714-2160 or toll free within the Borough at 1-800-478-4441, Ext. 2160. Visit our website at www.borough.kenai.ak.us for copies of the agenda, meeting summaries, ordinances and resolutions.

Kenai Peninsula Borough

Assembly Meeting Minutes

April 17, 2012

Regular Meeting - Seward, Alaska

CALL TO ORDER

A Regular Meeting of the Kenai Peninsula Borough Assembly was held on April 17, 2012, in the Seward City Hall Council Chambers, Seward, Alaska. President Knopp called the meeting to order at 7:00 p.m.

PLEDGE OF ALLEGIANCE AND INVOCATION

The Pledge of Allegiance was recited followed by the invocation given by Ron Nitz from the Resurrection Lutheran Church.

There were present:

Gary Knopp, Presiding	Charlie Pierce	
Mako Haggerty	Hal Smalley	
Brent Johnson	Bill Smith	
Sue McClure	Ray Tauriainen	
Linda Murphy		

comprising a quorum of the assembly.

Also in attendance were:

Colette Thompson, Borough Attorney Johni Blankenship, Borough Clerk Shellie Saner, Deputy Clerk

COMMITTEE REPORTS

Assembly Member Smith said the Finance Committee met and discussed its agenda items.

(07:01:06)

Assembly Member McClure said the Lands Committee met and discussed its agenda items.

Assembly Member Haggerty said the Policies and Procedures Committee met and discussed its agenda items.

Assembly Member Smalley said the Legislative Committee met and discussed its agenda item.

MOTION:

Murphy moved to authorize our NACo Representative, Assembly Member Hal Smalley to attend the Western Interstate

Region (WIR) Conference in Sante Fe, New Mexico May 14-19, 2012.

MOTION PASSED:

Unanimous.

APPROVAL OF THE AGENDA AND CONSENT AGENDA

MOTION TO APPROVE AGENDA:

(07:23:44) Pierce moved for the approval of the agenda and consent agenda.

[Clerk's Note: President Knopp passed the gavel to Vice President Pierce and declared a conflict with Resolution 2012-029 and Resolution 2012-031 as he was the owner of G&H Construction, he noted that had bid on the projects outlined in Resolution 2012-028 and Resolution 2012-030. Vice President Pierce ruled a conflict did exist. President Knopp abstained from discussion and voting on Resolution 2012-029 and Resolution 2012-031.]

Vice President Pierce called for additions, corrections or deletions to the agenda or consent agenda.

Copies having been made available to the public, Borough Clerk Johni Blankenship noted by title only the resolutions and ordinances on the consent agenda.

- April 3, 2012 Regular Assembly Meeting Minutes
- <u>Resolution 2012-028</u>: Authorizing Road Service Area Capital Improvement Project: Georgine Lake Road #N5GEO Contract Award and Allocation (Mayor) (Referred to Finance Committee)
- <u>Resolution 2012-029</u>: Authorizing Road Service Area Capital Improvement Project: Wanda Drive and Range View Court #N5WAN Contract Award and Allocation (Mayor) (Referred to Finance Committee)
- <u>Resolution 2012-030</u>: Authorizing Road Service Area Capital Improvement Project: Ramona Road and Sondra Road #N5RAM Contract Award and Allocation (Mayor) (Referred to Finance Committee)
- <u>Resolution 2012-031</u>: Authorizing Road Service Area Capital Improvement Project: Gemstone Street #N2GEM Contract Award and Allocation (Mayor) (Referred to Finance Committee)
- <u>Resolution 2012-032</u>: Accepting Communication Equipment from the State of Alaska Division of Homeland Security and Emergency Management on Behalf of Central Emergency Services (Mayor) (Referred to Policies and Procedures Committee)
- <u>Ordinance 2011-19-82</u>: Appropriating Supplemental Funding to the Borough's Health Insurance Fund to Cover Estimated Cost to be Incurred to the Borough's Health Care Plan for FY2012 (Mayor) (Hearing on 05/15/12) (Referred to Finance Committee)

- <u>Ordinance 2011-19-83</u>: Appropriating \$26,145.80 from Fund Balance for the Purchase of Supplies and Equipment by the Lowell Point Emergency Service Area (Mayor, McClure) (Shortened Hearing on 05/01/12) (Referred to Finance Committee)
- <u>Ordinance 2011-19-84</u>: Appropriating \$40,000 from the General Government Capital Project Fund to Provide Additional Funding for Remodeling of the Legal and Finance Departments and \$40,000 for ADA Upgrades at the Borough Administration Building (Mayor) (Shortened Hearing on 05/01/12) (Referred to Finance Committee)
- <u>Ordinance 2011-19-85</u>: Appropriating \$45,058.74 in Donations for the Nikiski Community Playground Project (Mayor) (Hearing on 05/15/12) (Referred to Finance Committee)
- <u>Ordinance 2012-11</u>: Authorizing the Acceptance of the FY2013 Late-Filed Senior Citizen Grant Application for the Seldovia Senior Citizen Program (Mayor) (Shortened Hearing on 05/01/12) (Referred to Finance Committee)
- <u>Ordinance 2012-12</u>: Reducing Disposal Fees for AIMM Technologies, Inc. for up to 3,000 tons of Special Waste (Mayor) (Hearing on 05/15/12) (Referred to Policies and Procedures Committee)
- Petition to Vacate Brant Drive, a 25-Foot Public Right-of-Way Easement within Tract A-100-E1, as Recorded within Book 17 Page 256 Homer Recording District; also Shown on Brant Subdivision (Plat HM81-14); within Section 2, Township 6 South, Range 14 West; Seward Meridian, Alaska and Within the Kenai Peninsula Borough; KPB File 2012-029; Location: Off Diamond Ridge Road, Homer Area (Referred to Lands Committee)

[Clerk's Note: The Planning Commission approved the referenced vacation by unanimous consent during its regularly scheduled March 26, 2012 meeting.]

Petition to Vacate the West 3-Feet of the 33-Foot Waxwing Way Right-of-Way Adjacent to Tract 1, Veil O'Mist Subdivision No. 3 Dedicated by (Plat KN 74-66); within Section 6, Township 5 North, Range 8 West, Seward Meridian, Alaska and within the Kenai Peninsula Borough AND Vacate the West 3-Feet of the 33-Foot Section Line Easement Underlying the Above Proposed Right-of-Way Vacation Adjacent to Tract 1 of Veil O'Mist Subdivision No. 3 (Plat KN 74-66); All Within Section 5, Township 5 North, Range 8 West, Seward Meridian, Alaska; and within the Kenai Peninsula Borough; KPB Files 2012-023 and 2012-024; Location: On Waxwing Way in Sterling (Referred to Lands Committee)

[Clerk's Note: The Planning Commission approved the referenced vacation by unanimous consent during its regularly scheduled March 26, 2012 meeting.]

- Approving the Application for Restaurant Designation Permit Filed by Alaska Roadhouse Company dba Alaska Roadhouse Bar and Grill (Referred to Finance Committee)
- Authorizing an Application of Transfer, Ownership and Relocation of Liquor License Filed by Wes Sherrill dba Moose Pass Inn (Referred to Finance Committee)

Vice President Pierce called for public comment with none being offered.

AGENDA APPROVED AS AMENDED: Without objection.

[Clerk's Note: Vice President Pierce returned the gavel to President Knopp.]

COMMENDING RESOLUTIONS AND PROCLAMATIONS - None.

PRESENTATIONS WITH PRIOR NOTICE - None.

PUBLIC COMMENTS ON ITEMS NOT APPEARING ON THE AGENDA

President Knopp called for public comment.

Jenny Olendorff, PO Box 3918, Soldotna, addressed the Assembly regarding the Tobacco Intervention Network educating students in Kenai Peninsula Borough schools.

Marine Sheehan, Bayview Apartment, Seward, addressed the Assembly regarding teens smoking.

There being no one else who wished to speak, the public comment period was closed.

MAYOR'S REPORT

- 1. Assembly Requests/Responses None.
- 2. Agreements and Contracts
 - a. Authorization to Award Contract for Nikolaevsk Fire Station Standby Generator to Cook Inlet Lighting
 - b. Authorization to Award Contract for the Purchase of a Compact Track Loader to Craig Taylor Equipment
 - c. Authorization to Award Contract for Hazardous Waste Collection Contract Services to Emerald Alaska, Inc.
 - d. Authorization to Award Contract for Central Peninsula Hospital Radiation Oncology Center Professional Design Services to Soderstrom Architectures, Ltd.
- 3. Other
 - a. Litigation Status Report
 - b. Spruce Bark Beetle Program Monthly Status Report March, 2012

(07:30:56)

(07:37:53)

ITEMS NOT COMPLETED FROM PRIOR AGENDA - None.

PUBLIC HEARING ON ORDINANCES

Ordinance 2011-19-79: Appropriating Commercial Passenger Vessel Tax Proceeds Received from the State of Alaska in the Amount of \$357,552.50 and Allocating \$324,865 to the City of Seward and \$32,687.50 to the City of Homer (Mayor) (Referred to Finance Committee)

MOTION:

Smith moved to enact Ordinance 2011-19-79.

President Knopp called for public comment with none being offered.

VOTE ON MOTION TO ENACT:	
Yes:	Haggerty, Johnson, McClure, Murphy, Pierce,
	Smalley, Smith, Tauriainen, Knopp
No:	None
Absent:	None
MOTION TO ENACT PASSED:	9 Yes, 0 No, 0 Absent

(07:44:16)

<u>Ordinance 2011-19-81</u>: Accepting and Appropriating a Grant in the amount of \$230,220 from the State of Alaska Division of Homeland Security and Emergency Management to Complete a Local Hazard Mitigation Plan Annex in the Seward Bear Creek Flood Service Area (Mayor) (Referred to Finance Committee)

MOTION: Smith moved to enact Ordinance 2011-19-81.

President Knopp called for public comment with none being offered.

MOTION:	Smith moved to amend Ordinance 2011-19-81 as follows:
	The sixth whereas to read, "at its meeting on <u>February 13, 2012</u> the SBCFSA Board of Directors' [RECOMMENDED] <u>motion to approve this ordinance failed</u> ;"
MOTION TO AMEND PASSED:	Unanimous.
VOTE ON MOTION TO ENACT AS AMENDED	
Yes:	Haggerty, Johnson, McClure, Murphy, Pierce, Smalley, Smith, Tauriainen, Knopp
No:	None
Absent:	None
MOTION TO ENACT AS AMENDED PASSED:	9 Yes, 0 No, 0 Absent

Ordinance 2012-06: Amending KPB 21.18.081, 21.18.100 and 21.18.140 to Permit Certain Structures in Tidally Inundated Areas, and Conditionally Permit Certain Structures Within the Habitat Protection District and Adding Definitions (Smith, Haggerty) (Referred to Policies and Procedures Committee)

[Clerk's Note: Motion to enact Ordinance 2012-06 was on the floor from the April 3, 2012 meeting.]

President Knopp called for public comment.

The following person spoke in support of the amendments to Ordinance 2012-06.

Tim Dillon, Seldovia City Manager

There being no one else who wished to speak, the public comment period was closed.

MOTION:

Haggerty moved to amend Ordinance 2012-06 as follows:

Title to read, "An Ordinance Amending KPB <u>21.18.025(B)</u> 21.18.081, [21.18.100], and 21.18.140 to Permit Certain Structures in Tidally Inundated Areas, and Conditionally Permit Certain Structures within the Habitat Protection District and Adding Definitions"

Insert a new Section 1 to read, "<u>That KPB</u> 21.18.025 (B) is hereby amended as follows:

B. In addition to the water bodies listed in 21.18.025(A), all anadromous waterbodies within the municipal boundaries of the Kenai Peninsula Borough which are listed in the "Atlas and Catalogue of Waters Important for Spawning, Rearing, or Migration of Anadromous Fish" as periodically updated and published by the Alaska Department of Fish and Game[, EXCLUDING ALL PORTIONS OF WATER WAYS FOUND WITHIN THE SEWARD-BEAR CREEK FLOOD SERVICE AREA.] are subject to this chapter as of January 1, 2012, excluding the following:

1. All portions of waterways found within the Seward-Bear Creek Flood Service Area are

MOTION TO AMEND PASSED:

MOTION:

exempt from KPB 21.18,

2. Braided Channels, Tide Dominated Deltas, Estuaries and Lagoons which are primarily seawater and are identified as anadromous in the State of Alaska Atlas and Catalogue of Waters Important for Spawning, Rearing, or Migration of Anadromous Fish are exempt from KPB 21.18."

Renumber existing section accordingly.

Unanimous.

Haggerty moved to amend Ordinance 2012-06 as follows:

Newly renumbered Section 2 to read, "That KPB 21.18.081(B) is hereby amended by adding a new provision as follows:

• • •

10. A principal structure or an addition to a principal structure may be approved within the habitat protection district provided all the following standards are met:

a. The parcel boundaries were defined prior to January 1, 2012.

b. The parcel [IS SUBJECT TO A CITY BUILDING CODE AND] is served by a public sewer system or sewage holding tank or septic system, provided the holding tank or septic system are located entirely outside the habitat protection district.

c. The parcel has an area of .3 acres or less and less than 4,000 square feet of total developed impervious coverage.

d. The parcel has less than 4,000 square feet of suitable development area outside the habitat protection distrct.

	[D] <u>e</u> . On the portion of the parcel within the habitat protection district, the total impervious coverage may not exceed 50% of the area able to sustain native vegetation, or $[5,000]$ <u>3,000</u> square feet of area able to sustain native vegetation, whichever is less.
	[E] <u>f</u> . The standard for development is to <u>first</u> utilize suitable parcel areas outside the habitat protection district [AS A PREFERRED ALTERNATIVE TO DEVELOPMENT WITHIN A HABITAT PROTECTION DISTRICT.] Within the habitat protection district, it is preferred to minimize impact by preserving the nearshore areas which may sustain native vegetation."
MOTION TO AMEND PASSED:	Unanimous.
MOTION:	Haggerty moved to amend Ordinance 2012-06 as follows:
	Delete newly renumbered Section 3 to read, "[That KPB 21.18.100 is hereby amended by adding a new Section E. as follows:
	E. BUILDING PERMITS ISSUED BY A CITY FOR AREAS SUBJECT TO TIDAL INUNDATION, BETWEEN MEAN HIGH WATER AND MEAN HIGHER HIGH WATER, WILL CONSTITUTE A DETERMINATION THAT THE REQUIREMENTS OF KPB 21.18 ARE SATISFIED AND THE PROJECT IS EXEMPT FROM KPB 21.18 APPLICATION.]"
	Renumber remaining sections accordingly.
MOTION TO AMEND PASSED:	Unanimous.
MOTION:	Haggerty moved to amend Ordinance 2012-06 as follows:
	Insert the following additional definitions to newly renumbered Section 3, KPB 21.18.140:
	AF. "Mile Zero" The downstream beginning

point of the anadromous waters identified in 21.18, and the riparian zone defined as the habitat protection district. On riverine systems subject to tidal inundation, Mile Zero begins at the elevation of mean high tide, where not otherwise designated by KPB code or prior designations.

AG. "Estuary" means a semi-enclosed coastal body of water with a free connection to the sea and in which seawater is measurably diluted with freshwater derived from land drainage.

AH. "Braided Channels" means the intertwined branches or secondary channels of a river or stream and characterized by the separation and rejoining of two or more channels separated by bars or islands.

<u>AI. "Lagoon" means relatively shallow bodies</u> of water, mostly-enclosed, with an oceanic source, separated by a low-lying swatch of land, such as a spit or barrier island. This oceanic source may be continual or episodic, such as storm-induced overwash, and generally has a different salinity as a result of its restricted access.

AJ. "Tide Dominated Delta" means a river delta subject to tidal inundation as well as tidal and storm erosion which may be mainly submarine with prominent bars or ridges.

Unanimous.

Haggerty moved to postpone Ordinance 2012-06 until May 15, 2012.

Haggerty, Johnson, McClure, Murphy, Pierce, Smalley, Smith, Tauriainen, Knopp None 9 Yes, 0 No, 0 Absent

MOTION TO AMEND PASSED:

MOTION TO POSTPONE:

VOTE ON MOTION TO POSTPONE: Yes:

No: Absent: MOTION TO POSTPONE PASSED:

Assembly Meeting Minutes

Vol. 47, Page 581

Ordinance 2012-07: Amending KPB Titles 2 Administration, 4 Elections and 16 Service Areas to Provide that All Kenai Peninsula Borough Service Area Boards are Appointed Instead of Elected (Murphy) (Final Hearing 05/01/12) (Referred to Policies and Procedures Committee)

[Clerk's Note: Motion to enact Ordinance 2012-07 was on the floor from the April 3, 2012 meeting.]

President Knopp called for public comment with none being offered.

MOTION TO POSTPONED:	Pierce moved to postpone Ordinance 2012-07 until May 1, 2012.
VOTE ON MOTION TO POSTPONE:	
Yes:	Haggerty, Johnson, McClure, Murphy, Pierce,
	Smalley, Smith, Tauriainen, Knopp
No:	None
Absent:	None
MOTION TO POSTPONE PASSED:	9 Yes, 0 No, 0 Absent

UNFINISHED BUSINESS - None.

NEW BUSINESS - None.

PUBLIC COMMENTS AND PUBLIC PRESENTATIONS

President Knopp called for public comment with none being offered.

ASSEMBLY MEETING AND HEARING ANNOUNCEMENTS

The next meeting of the Kenai Peninsula Borough Assembly was scheduled for May 1, 2012, at 7:00 p.m. in the Borough Assembly Chambers, Soldotna, Alaska.

ASSEMBLY COMMENTS

Assembly Member Tauriainen noted that he was encouraged to see the number of items for the Kenai Peninsula Borough that were included in the State of Alaska Capital Budget.

Assembly Member McClure thanked the Assembly for enacting Ordinance 2011-19-79 on behalf of the City of Seward, she thanked the City of Seward for their hospitality. She stated Seward Legislative Information Office was located in the SeaView Plaza, and noted the April showers were needed to control the dust.

Assembly Member Murphy thanked the City of Seward for their hospitality, she stated she had lived in Seward for twenty five-years and it was always like coming home. She noted the poor conditions of the Sterling Highway between Soldotna and Seward.

(08:10:53)

(08:11:12)

(08:11:27)

Assembly Member Haggerty thanked Assembly Member Smith for the hard work he had put into Ordinance 2012-06, he noted it was a complicated ordinance; however, it was put in place to protect the salmon, a species that could not attend the meetings and speak for itself. He noted that Seldovia City Manager, Tim Dillon had shown dedicated commitment to Seldovia with is continued involvement with the Assembly and Ordinance 2012-06. He reminded everyone that on April 24, 2012 there was going to be a recycling effort of electronics, making a tour of Port Graham, Nanwalek and Seldovia. He congratulated Homer resident Randy Wiest for finishing the Boston Marathon.

Assembly Member Johnson thanked the City of Seward for their hospitality, and stated he enjoyed meeting the City Council Members. He stated he was the Vice Chair of the Lands Committee, Sue McClure was the Chair and it had been a pleasure being taught by her.

Assembly Member Smith thanked the City of Seward for their hospitality. He stated his appreciation for Mayor Navarre traveling to Juneau and his representation of the Kenai Peninsula Borough needs.

Assembly Member Smalley thanked the City of Seward for their hospitality, he noted that Seward was a favorite place of one of his grandsons. He thanked Assembly Member Smith, the River Center Staff, Administration and Seldovia for the efforts put into Ordinance 2012-06 to get all of the problems corrected. He noted that Ordinance 2012-06 was not popular when it when it was first introduced; however, continued work is fixing it. He thanked Mayor Navarre for his efforts in Juneau, and noted it had made a difference in what would be happening on the Peninsula.

Vice President Pierce said the efforts of Mayor Navarre in Juneau were evident in the State of Alaska Capital Budget. He stated that the borough funds spent to travel to Juneau in an effort to represent the constituents needs clearly made a difference. He thanked the City of Seward for their hospitality.

President Knopp thanked the City of Seward for their hospitality, and noted how much he enjoyed coming to Seward. He thanked Mayor Navarre and Chief of Staff Paul Ostrander for the work done in Juneau. He thanked Assembly Member Smith for the amendments made to Ordinance 2012-06. He stated during his time on the Assembly there had been three administration, and each administration had strived to do their best. He stated that the Williams administration had lowered mill rates and shifted the tax burden, Carey had done some nice things, and now Mayor Navarre was doing great thing early on in his tenure. He noted the benefits to the Kenai Peninsula Borough having the current representation in Juneau. He noted the monies received from the state benefited everyone economically.

ADJOURNMENT

With no further business to come before the assembly, President Knopp adjourned the meeting at 8:25 p.m.

I certify the above represents accurate minutes of the Kenai Peninsula Borough Assembly meeting of April 17, 2012.

Johni Blankenship, MMC, Borough Clerk

Approved by Assembly:_____

Introduced by: Date: Action: Vote: Haggerty, Mayor 05/01/12

KENAI PENINSULA BOROUGH COMMENDING RESOLUTION

A RESOLUTION COMMENDING THE CENTER FOR ALASKAN COASTAL STUDIES, FORMERLY KNOWN AS CHINA POOT BAY SOCIETY, FOR 30 YEARS OF SERVICE

- WHEREAS, the Center for Alaskan Coastal Studies, formerly the China Poot Bay Society, was
 founded in 1982 by Michael and Diane McBride with the intent to build an
 informed citizenry who will act as a wise steward of our coastal resources; and
- WHEREAS, the Center for Alaskan Coastal Studies is a non-profit scientific and educational
 organization designed to foster responsible interaction with our natural
 surroundings and to generate knowledge of the unique marine and coastal
 ecosystems of Kachemak Bay through science-based environmental education
 and stewardship; and
- 9 WHEREAS, the Center's goals are to educate the public regarding man's relationship with the
 10 environment, to conduct research to make informed decisions on the development
 11 of Kachemak Bay, to coordinate and distribute information on activities affecting
 12 the goals of the Center, and to preserve a portion of the Kachemak Bay coastal
 13 habitat in as natural a state as possible; and
- WHEREAS, the Center provides an array of educational and environmental services and resources including school and summer youth programs, guided tours, beach clean-ups and coastal monitoring including the annual Kachemak Bay Coastwalk which is a shoreline survey designed to document environmental changes and the impact of human activity; and

WHEREAS, the protection of our coastal resources is vital to the sustainability of the Kenai
 Peninsula Borough and its communities;

NOW, THEREFORE, BE IT RESOLVED BY THE ASSEMBLY OF THE KENAI PENINSULA BOROUGH:

- 5 SECTION 1. That the Kenai Peninsula Borough Assembly commends and congratulates the
 6 Center for Alaskan Coastal Studies in their accomplishments.
- 7 SECTION 2. That a copy of this resolution be provided to the Center for Alaskan Coastal
 8 Studies.
- 9 **SECTION 3.** This resolution becomes effective upon its adoption.

10 ADOPTED BY THE ASSEMBLY OF THE KENAI PENINSULA BOROUGH THIS 1ST 11 DAY OF MAY, 2012.

ATTEST:

Gary Knopp, Assembly President

Johni Blankenship, Borough Clerk

Yes:

No:

Absent:

Kenaí Península Borough Alaska Proclamation

WHEREAS, motorcycles are energy efficient vehicles that conserve fuel and are increasingly used as a mode of transport for commuting, touring, and recreation in the United States; and

WHEREAS, it is necessary to promote the safe operation of motorcycles due to the increased number of motorcycles on the roadways. Motorcyclists everywhere face a constant threat to personal safety caused, in part, by lack of alertness on the part of the driving public; and

WHEREAS, local chapters of Alaska Bikers Advocating Training & Education (A.B.A.T.E.), Gold Wing Road Rider Association (GWRRA), Harley Owners Group (HOG), and Women on Wheels® (WOW) are nonprofit organizations of motorcycle riders and non riders dedicated to preserving freedom of the road and their lifestyle; and

WHEREAS, the aforementioned groups goals are aimed at educating experienced and novice riders on the rules of the road; how to adopt safe, defensive and practical riding habits, and to promote and provide "Motorcycle Safety Foundation" rider courses; and

WHEREAS, the aforementioned groups promote the safety, welfare and good public image of motorcyclists and attempts to generate the publicity required to ensure automobile drivers are aware of motorcycles at all times.

NOW, THEREFORE, I, Mike Navarre, Mayor of the Kenai Peninsula Borough, do hereby proclaim May, 2012 as

Motorcycle Awareness Month

on the Kenai Peninsula, and urge all residents to drive safely, exercise extreme caution to reduce accidents and casualties this summer, and to remain sensitive to the increasing number of motorcycles on the road.

Like Stavane

Mike Navarre Kenai Peninsula Borough Mayor

Kenaí Península Borough Alaska Proclamation

WHEREAS, every spring snow melts and reveals months of built up litter along State and Borough roadways; and

WHEREAS, the annual spring cleanup in the central Kenai Peninsula starts the week of May 14th in which hundreds of volunteers will help pick up litter in an effort to beautify Kenai Peninsula roadsides; and

WHEREAS, clean highways reveal the great natural beauty of Alaska and are aesthetically pleasing to both tourists and residents; and

WHEREAS, efforts to decrease litter along Borough roadsides reduces damage to the environment and dangers to local wildlife; and

WHEREAS, a greater alertness to litter prevention will benefit all Borough residents as well as help our children understand that a clean environment is important to our quality of life here on the Kenai Peninsula.

NOW THEREFORE, I, Mike Navarre, Mayor of the Kenai Peninsula Borough, do hereby proclaim the month of May 2012 as:

Litter Awareness Month

for the Kenai Peninsula Borough, and I encourage all citizens to make an effort to prevent littering throughout the year as well as contribute to the cleanup effort this spring.

alec Shavane

Mike Navarre Kenai Peninsula Borough Mayor



KENAI PENINSULA BOROUGH

144 North Binkley St. Soldotna, Alaska 99669-7520 Toll-Free within the Borough 1-800-478-4441 Phone 907-714-2150 • Fax 907-714-2377 www.borough.kenai.ak.us

> MIKE NAVARRE BOROUGH MAYOR

MAYOR'S REPORT TO THE ASSEMBLY

TO: Gary Knopp, Assembly President Kenai Peninsula Borough Assembly Members

FROM: Mike Navarre, Kenai Peninsula Borough Mayor

DATE: May 1, 2012

Assembly Requests/ Response

None

Agreements and Contracts

- a. Authorization to Award Contract for Professional Services for the Homer High School Track Renovation to USKH, Inc.
- b. Request for Waiver of Formal Bidding Procedures for Purchase of Portable Generator from Totem Equipment & Supply, Inc.
- c. Authorization to Award a Contract for the Playground Equipment package for the North Peninsula Recreation Center Community Playground to Playcraft Direct
- d. Authorization to Award Contract for Solid Waste Facilities Water Monitoring Program Professional Services to Shannon & Wilson

<u>Other</u>

- a. Revenue Expenditure Report March, 2012
- b. Budget Revisions March, 2012
- c. Project Reports March 31, 2012
- d. Investment Portfolio Report

17



KENAI PENINSULA BOROUGH

144 North Binkley Street • Soldotna, Alaska 99669-7520 Toll-free within the Borough: 1-800-478-4441, Ext. 2260 www.borough.kenai.ak.us

> MIKE NAVARRE BOROUGH MAYOR

MEMORANDUM

TO: Mike Navarre, Mayor

- **THRU:** Craig Chapman, Finance Director Chapman Mark Fowler, Purchasing & Contracting Officer
- FROM: Kevin Lyon, Capital Projects Director

DATE: April 6, 2012

SUBJECT: Authorization to Award Contract for Professional Services for the Homer High School Track Renovation

The Purchasing and Contracting Office formally solicited and received proposals for professional design services for the Homer High School Track Renovation. Proposal packets were released on March 16, 2012 and the Request for Proposals (RFP) was advertised in the Anchorage Daily News on March 16, the Peninsula Clarion on March 16 and 20, and the Homer News on March 19, 2012.

The highest ranking proposal was submitted by USKH, Inc of Anchorage with a total design proposal of \$73,000 including bidding and construction administration phases. The proposals were evaluated on the entire design so the "Best Value" for the project could be determined. The RFP identified that only Programming, Schematic Phase, Design Development and Construction Document Phase would be awarded at this time. The proposal review committee recommends award of a contract to **USKH**, **Inc.** in the amount to \$49,000.00. Any subsequent phases will be awarded by contract amendment at the appropriate time and contingent on project construction funding.

Your approval for this award is hereby requested.

Funding for this project is in account number 400.72010.12TRC.49311.

avane

4/9/12

FINANCE DEPARTMENT FUNDS VERIFIED

RECEIVED

APR 0 9 2012

KPB FINANCE ADMINISTRATION

ACT # 400.72010.12TRC.49311 (\$49,000.00) BY: CBM DATE: 4



KENAI PENINSULA BOROUGH

144 North Binkley Street • Soldotna, Alaska 99669-7520 Toll-free within the Borough: 1-800-478-4441 PHONE: (907) 262-4441 • FAX: (907) 262-1892 www.borough.kenai.ak.us

> MIKE NAVARRE **BOROUGH MAYOR**

MEMORANDUM

TO: Mike Navarre, Mayor

THRU: Mark Fowler, Purchasing & Contracting Officer

FROM: Eric Mohrmann, Director – Office of Emergency Management

April 5, 2010 DATE:

SUBJECT: Request for Waiver of Formal Bidding - Portable Generator

This memo is to request that waiver of formal bidding procedures, per KPB Code 5.28.300, be considered for the following reasons:

Waiving formal bidding will allow the purchase of the portable generator within the restrictive amended grant deadlines. A formal bid process was conducted in April of 2011 which provided us with a list of vendors that could provide the necessary equipment for this purchase. Using a formal bid process would preclude obtaining the generator due to the required lead time to manufacture and deliver the equipment within the performance period specified by the grant. The grant, originally scheduled to end on April 30, 2012, has been amended to terminate on May 30, 2012. Further extensions are extremely unlikely.

The request for guotes was issued March 29, 2012 to five (5) vendors. Four (4) guotes were received:

> Totem Equipment & Supply Inc. Bowers Generator Systems Alaska Diesel Electric Western Shelter Systems

\$26,250.00 \$31.865.00 \$34,425.00 \$40,872.00

We request that a contract be awarded to Totem Equipment & Supply, Inc. not to exceed an amount of \$26.250.00.

All expenditures for this project will be charged to account 271.11250.12SLD.48311.

Mike Navarre, Borough Mayor

RECEIVED

APR 0 9 2012

KPB FINANCE ADMINISTRATION

Date

FINANCE DEPARTMENT **FUNDS VERIFIED**

ACT # 271.11250.12SLD.48311 - \$26,250.00

DATE: 4



KENAI PENINSULA BOROUGH 144 North Binkley Street • Soldotna, Alaska 99669-7520 Toll-free within the Borough: 1-800-478-4441, Ext. 2260 www.borough.kenai.ak.us

> MIKE NAVARRE BOROUGH MAYOR

MEMORANDUM

TO: Mike Navarre, Mayor

- THRU: Craig Chapman, Finance Director C Chap Mark Fowler, Purchasing & Contracting Officer
- FROM: Kevin Lyon, Capital Projects Director 7 David May, Project Manager

DATE: April 9, 2012

SUBJECT: Authorization to Award a Contract for the Playground Equipment package for the North Peninsula Recreation Center Community Playground

The Purchasing and Contracting Office formally solicited and received proposals for the Playground Equipment package for the North Peninsula Recreation Center Community Playground. Proposal packets were released on March 9, 2012 and the Request for Proposals was advertised in the Anchorage Daily News and the Peninsula Clarion on March 9, 2012.

The scope of the work included providing a thematic playground equipment and accessories package for the new playground located at the North Peninsula Recreation Center.

On the due date of March 30, 2012, seven (7) proposals were received and ranked by a review committee as follows:

<u>FIRMS</u>	TOTAL SCORE
Playcraft Direct (Option 1)	566
Playcraft Direct (Option 2)	517
Exerplay (Option 1)	434
NWR & Associates	412
Exerplay (Option 2)	383
Northwest Playground	377
Buell Recreation	307

The highest ranking proposal was submitted by Playcraft Direct (Option 1) with a lump sum cost proposal of \$159,989.00. The proposal review committee recommends award of a contract to **Playcraft Direct.** Your approval for this award is hereby requested.

BY:

Funding for this project is in account number 459.61110.12028.48521.

Mike Navarre, Mayor

FINANCE DEPARTMENT FUNDS VERIFIED

ACT #. 459.61110.12028.48521 (159,989.00)

DATE:

RECEIVED APR 0 9 2012

KPB FINANCE ADMINISTRATION



KENAI PENINSULA BOROUGH

144 North Binkley Street • Soldotna, Alaska 99669-7520 Toll-free within the Borough: 1-800-478-4441, Ext. 2260 www.borough.kenai.ak.us

> MIKE NAVARRE BOROUGH MAYOR

MEMORANDUM

TO: Mike Navarre, Mayor

THRU: Mark Fowler, Purchasing & Contracting Officer

FROM: Lanie Hughes, Environmental Coordinator, Solid Waste Department \mathcal{F}

DATE: April 13, 2012

SUBJECT: Authorization to Award Contract for Solid Waste Facilities Water Monitoring Program – Professional Services

The Purchasing and Contracting Office formally solicited and received proposals for the Solid Waste Facilities Water Monitoring Program. Proposal packets were released and the Request for Proposals advertised in the Peninsula Clarion and Anchorage Daily News on March 12, 2012.

The project consists of furnishing all requirements necessary to conduct the periodic monitoring and reporting associated with eight solid waste facilities in accordance with Alaska Department of Environmental Conservation permits and post-closure care requirements. The contract term is for three years, July 1, 2012 through June 30, 2015, with an option for a two year renewal.

On the due date of March 29, 2012 five (5) proposals were received and ranked by a review committee as follows:

FIRMS	TOTAL SCORE
Shannon & Wilson	283
BGES, Inc.	236
EA Engineering	208
Tauriainen Engineering	192
Nortech, Inc.	181

The highest ranking proposal, which includes a cost factor, was submitted by Shannon & Wilson with a cost proposal of \$144,440.00. The proposal review committee recommends award of contract to Shannon & Wilson. Your approval for this award is hereby requested.

Funding for this project is in the following accounts 290.32122.43015, 290.32310.43015, 290.32570.43011, 290.32150.43015 and 411.25110 pending Assembly approval of FY2013 budget.

Mike Navarre, Mavor FINANCE DEPARTMENT FUNDS VERIFIED RECEIVED ACCTS #290.32122.43015[≟]\$49,990;290.32310.43015=\$43,050; 290.32570.43015=\$17,000;290.32150.43015=\$5900; 411.25110= APR 1 3 2012 \$28,500 (FY13 for all) DATE: 4/16/12 DATE: 4/16/12 Closembly approval of FYZO13 budget. Chipst-BY: CBW KPB FINANCE ADMINISTRATION



KENAI PENINSULA BOROUGH

Finance Department 144 North Binkley Street • Soldotna, Alaska 99669-8250 PHONE: (907) 714-2170 • FAX: (907) 714-2376

> MIKE NAVARRE BOROUGH MAYOR

To: Gary Knopp, Assembly President Members of the Kenai Peninsula Borough Assembly

Thru: Mike Navarre, Borough Mayor

Thru: Craig C. Chapman, Finance Director CChap

From: Brandi Harbaugh, Controller

Date: April 12, 2012

Subject: Revenue-Expenditure Report - March 2012

Attached is the Revenue-Expenditure Report of the General Fund for the month of March, 2012. Please note that 75% of the year has elapsed, 71.21% of budgeted expenditures have been made, and 90.77% of budgeted revenues have been collected.

KENAI PENINSULA BOROUGH REVENUE REPORT FOR THE PERIOD MARCH 1 THROUGH MARCH 31, 2012

		ESTIMATED REVENUE	YTD RECEIF	A MACHINE COMPANY STATISTICS	PTD RECEIPTS	v		% COLLECTED
31100	TOTAL REAL TAX	\$ 25,255,890	\$ 24,553	3,646 \$	181,992	\$	(702,244)	97.22%
31200	TOTAL PERS TAX	1,397,706	1,509	9,307	8,948		111,601	107.98%
31300	TOTAL OIL TAX	3,145,460	3,157	7,500	-		12,040	100.38%
31400	MOTOR VEHICLE TAX	700,000	401	1,093	39,593		(298,907)	57.30%
31510	PROPERTY TAX PENALTY & INTEREST	458,937	409	9,560	40,998		(49,377)	89.24%
31610	SALES TAX	28,671,825	23,386	6,534	626,632		(5,285,291)	81.57%
33110	IN LIEU PROPERTY TAX	2,503,999	2,46	5,702	(1,055)		(38,297)	98.47%
33117	OTHER FEDERAL REVENUE	694,551	646	8,918	-		(47,633)	93.14%
34110	SCHOOL DEBT REIMBURSEMENT	1,682,639	877	7,370	(122,378)		(805,269)	52.14%
34221	ELECTRICITY AND TELEPHONE REVENUE	170,000		-	-		(170,000)	0.00%
34222	FISH TAX REVENUE SHARING	650,000	17	7,519	-		(632,481)	2.70%
34210	REVENUE SHARING	2,150,000	2,879	9,368	-		729,368	133.92%
37350	INTEREST ON INVESTMENTS	975,000	1,036	3,323	43,653		61,323	106.29%
39000	OTHER LOCAL REVENUE	257,015	152	2,644	29,765		(104,371)	59.39%
	SOLID WASTE REVENUE	8,574,900	8,66	1,048	5,396		86,148	101.00%
TOTAL RI	EVENUES	\$ 77,287,922	\$ 70,154	4,532 \$	853,544	\$	(7,133,390)	90.77%

:

KENAI PENINSULA BOROUGH EXPENDITURE REPORT FOR THE PERIOD MARCH 1 THROUGH MARCH 31, 2012

REVISED YTD PTD AMOUNT AVAILABLE % DESCRIPTION BUDGET EXPENDED EXPENDED ENCUMBERED BALANCE EXPENDED

ASSEMBLY ADMINISTRATION	\$ 494.033	3 \$ 277,641	\$ 22	.075 \$	\$ 8,780	\$ 2	207,612	56.20%
ASSEMBLY CLERK	498,575	•	•	,605	14,406		37.246	69.58%
ASSEMBLY ELECTIONS	169,938			55	10,822		24,934	78.96%
ASSEMBLY RECORDS MANAGEMENT	234,009	•		,485	6,162		68,355	68.16%
MAYOR ADMINISTRATION	578,015			410	1,582		97,524	65.55%
PURCHASING AND CONTRACTING	242,332	•	(9	,444)	2,004	1	07,289	54.90%
GENERAL SERVICES	548,196	•		,845	8,074	1	58,633	69.59%
GENERAL SERVICES - MIS	1,753,797			,707	13,668	5	68,763	66.79%
GENERAL SERVICES - GIS	518,373			,752	1,109	1	87,444	63.63%
GENERAL SERVICES - PRINT/MAIL	244,160	128,370	11	,482	15,155	1	00,635	52.58%
GENERAL SERVICES - CUSTODIAL MAINT	119,285	5 79,745	12	,553	2,368		37,172	66.85%
EMERGENCY MANAGEMENT	656,381	401,692	101	,648	60,994	1	93,695	61.20%
LEGAL ADMINISTRATION	995,57	607,357	79	,139	104,858	2	83,356	61.01%
FINANCE - ADMINISTRATION	487,15	335,776	56	,412	398	1	50,977	68.93%
FINANCIAL SERVICES	870,443	613,454	98	,299	118	2	256,871	70.48%
FINANCE - PROPERTY TAX AND COLLECTION	906,645	553,908	73	,931	84,852	2	267,885	61.09%
FINANCE - SALES TAX	510,093	371,464	40	,101	7,370	1	31,259	72.82%
ASSESSING ADMINISTRATION	1,178,023	825,410	131	,915	21,744	3	30,869	70.07%
ASSESSING APPRAISAL	1,704,002	1,046,381	156	,991	76,516	5	81,105	61.41%
RESOURCE PLANNING ADMINISTRATION	1,141,708	3 780,090	112	,333	21,486	3	340,132	68.33%
THE RIVER CENTER	763,084	503,578	83	,564	11,806	2	47,700	65.99%
MAJOR PROJECTS - ADMINISTRATION	281,772	163,979	11	,638	1,353	1	16,440	58.20%
SENIOR CITIZENS GRANT PROGRAM	491,608	350,757		-	140,851		-	71.35%
SCHOOL DISTRICT OPERATIONS	46,614,905	34,994,688	3,251	,512	-	11,6	620,217	75.07%
SOLID WASTE TRANSFER	8,781,197	5,555,344	426	,503	1,264,479	1,9	61,374	63.26%
NON-DEPARTMENTAL	2,216,757	1,359,369	37	,684	170,854	6	86,534	61.32%
	\$72.000.0E	¢ 54 0.94 222	¢ = 064	405	¢ 2.051.900	¢ 4 9 0	64 024	74 049/
TOTAL EXPENDITURES	\$73,000,053	\$ \$ 51,984,223	\$ 5,064	,195 3	\$ 2,051,809	φ10, 8	64,021	71.21%



KENAI PENINSULA BOROUGH

Finance Department 144 North Binkley Street • Soldotna, Alaska 99669-8250 PHONE: (907) 714-2170 • FAX: (907) 714-2376

> MIKE NAVARRE BOROUGH MAYOR

To: Gary Knopp, Assembly President Members of the Kenai Peninsula Borough Assembly

Thru: Mike Navarre, Borough Mayor

Thru: Craig C. Chapman, Finance Director CChapm

From: Brandi Harbaugh, Controller

Date: April 13, 2012

Subject: Budget Revisions – March 2012

Attached is a budget revision listing for March 2012. The attached list contains budget revisions between major expenditure categories (i.e., maintenance & operations and capital outlay), and one transfer between departments within General Services. Other minor transfers were processed between object codes within major expenditure categories.

	INCREASE	DECREASE
BEAR CREEK FIRE SERVICE AREA: Move funds to cover Training DVDs and booklets for Commerical Emergency Vehicle Operations.		
207.51210.00000.43260 (Training) 207.51210.00000.42263 (Training Supplies)	590.00	590.00
BEAR CREEK FIRE SERVICE AREA: Move funds to cover temporary employee.		
207.51210.00000.43011 (Contract Services) 207.51210.00000.40120 (Temporary Wages)	5,000.00	5,000.00
BEAR CREEK FIRE SERVICE AREA: Move funds to cover cost of snow removal which was more than normal.		
207.51210.00000.43780 (Buildings/Grounds Maintenance) 207.51210.00000.42222 (Fire Prevention Supplies) 207.51210.00000.42360 (Vehicle Maintenance)	2,000.00	1,000.00 1,000.00
BEAR CREEK FIRE SERVICE AREA: Move funds to cover cost of Air Pack Flow tests.		
207.51210.00000.42223 (Firefighting Supplies) 207.51210.00000.43720 (Equipment Maintenance)	265.00	265.00
BEAR CREEK FIRE SERVICE AREA : Move funds to cover cost of hardware mount kits for faceshields.		
207.51210.00000.48760 (Minor Firefighting Equipment) 207.51210.00000.42203 (Fire Fighting Supplies)	100.00	100.00
<u>CENTRAL EMERGENCY SERVICES</u> : Move funds to replace a broken fusion pump and cover needed operational supplies for all stations.		
211.51610.00000.42210 (Operating Supplies) 211.51610.00000.48750 (Minor Medical Equipment) 211.51610.00000.42223 (Fire Fighting Supplies)	2,067.00 2,350.00	4,417.00

	INCREASE	DECREASE
<u>OEM</u> : Move funds to cover the cost of replacement heaters, preventative main- tenance supplies and equipment and inspection of the AHAB tsunami siren system.		
100.11250.00000.42310 (Repair/Maintenance Supplies) 100.11250.00000.42410 (Small Tools & Equipment) 100.11250.00000.43011 (Contract Services) 100.11250.00000.43210 (Transportation/Subsistence) 100.11250.00000.43720 (Equipment Maintenance)	10,000.00 500.00 4,000.00 2,900.00	17,400.00
LOWELL POINT EMERGENCY SERVICES: Move funds to cover cost of extra snow removal.		
213.51510.00000.43764 (Snow Removal) 213.51510.00000.42110 (Office Supplies) 213.51510.00000.42263 (Training Supplies) 213.51510.00000.42410 (Small Tools) 213.51510.00000.43011 (Contract Services) 213.51510.00000.43210 (Transportation/Subsistence) 213.51510.00000.43720 (Equipment Maintenance) 213.51510.00000.43780 (Building/Grounds Maintenance) 213.51510.00000.43810 (Rents and Operating Leases)	1,102.00	137.00 230.00 100.00 200.00 200.00 100.00 100.00 35.00
MAINTENANCE: Move funds to cover unanticipated increases in expenditures.		
241.41010.00000.43011 (Contract Services) 241.41010.00000.43210 (Transportation/Subsistence) 241.41010.00000.43250 (Freight and Express) 241.41010.00000.43310 (Advertising) 241.41010.00000.43720 (Equipment Maintenance) 241.41010.00000.43760 (Building/Grounds Maintenance) 241.41010.00000.43764 (Snow Removal) 241.41010.00000.43810 (Rents and Operating Leases) 241.41010.00000.40110 (Regular Wages)	20,000.00 15,000.00 2,500.00 1,000.00 10,000.00 148,500.00 2,000.00	200,000.00
KACHEMAK EMERGENCY SERVICES: Move funds to equipment maintenance account to cover cost of copier maintenance. Had been budgeted in wrong account.		
212.51810.00000.43720 (Equipment Maintenance) 212.51810.00000.48710 (Minor Office Equipment)	600.00	600.00

KACHEMAK EMERGENCY SERVICES: Move funds to pay for unexpected repair	INCREASE	DECREASE
supplies for SCBA compressor. 212.51810.00000.42310 (Repair/Maintenance Supplies)	1,000.00	4 000 00
212.51810.00000.43780 (Building & Grounds Maintenance) LAND MANAGEMENT: Move funds to replace camera and labelwriter that no		1,000.00
longer work.		
250.21210.00000.42410 (Small Tools & Minor Equipment) 250.21210.00000.43931 (Recording Fees)	500.00	500.00
ELECTIONS: Move funds to cover training for election software upgrade.		
100.11130.00000.43011 (Contract Services) 100.11130.00000.48120 (Office Machines)	6,000.00	6,000.00
ASSESSING APPRAISAL: Move funds to cover purchase of 2 ATVs with a winch kit and plug start for conducting remote property inspections.		
100.11520.00000.48310 (Vehicles) 100.11520.00000.43210 (Transportation/Subsistence)	12,000.00	12,000.00
GENERAL SERVICES: Move funds to cover cost of 4-drawer fire resistant files to house personnel files, equipment for employee training room, and one ergonomic chair.		
100.11230.00000.48710 (Minor Office Equipment) 100.11230.00000.48720 (Minor Office Furniture) 100.11233.00000.43720 (Minor Office Furniture)	2,700.00 7,572.00	10,272.00
GIS: Move funds to correct account to cover the cost of water system.		
100.11232.00000.43810 (Rents & Operating Leases) 100.11232.00000.42210 (Operating Supplies)	50.00	50.00
ASSESSING: Transfer funds to cover shared purchase of water system for 3rd floor (shared with Planning, Land Management and GIS)		
100.11510.00000.48740 (Minor Equipment) 100.11520.00000.48740 (Minor Equipment)	415.00 540.00	
100.11510.00000.43011 (Contract Services)		955.00

	INCREASE	DECREASE
ANCHOR POINT FIRE SERVICE AREA: Transfer funds to cover departmental		
operational expenses for remainder of fiscal year.		
209.51410.00000.40120 (Temporary Wages)	5,000.00	
209.51410.00000.42220 (Medical Supplies)	1,000.00	
209.51410.00000.42230 (Fuels, Oils & Lubs)	5,000.00	
209.51410.00000.42250 (Uniforms)	2,000.00	
209.51410.00000.42360 (Motor Vehicle Repair Supply)	4,500.00	
209.51410.00000.42410 (Small Tools & Equipment)	1,500.00	
209.51410.00000.43011 (Contract Services)	1,000.00	
209.51410.00000.43140 (Postage)	100.00	
209.51410.00000.43210 (Transport/Subsistence)	1,500.00	
209.51410.00000.43310 (Advertising)	1,000.00	
209.51410.00000.43610 (Public Utilities)	5,000.00	
209.51410.00000.43720 (Equipment Maintenance)	1,000.00	
209.51410.00000.48710 (Minor Office Equipment)	1,400.00	
209.51410.00000.40110 (Regular Wages)		30,000.00
<u>GIS</u> : Transfer funds to cover shared purchase of water system for 3rd floor (shared with Planning, Assessing and Land management).		
100.11232.00000.48740 (Minor Equipment)	165.89	
100.11232.00000.43210 (Travel & Subsistence)		165.89



KENAI PENINSULA BOROUGH - FINANCE DEPARTMENT

То:	Gary Knopp, Assembly President Members of the Kenai Peninsula Borough Assembly
Thru:	Mike Navarre, Borough Mayor
Thru:	Craig Chapman, Finance Director Cchap
From:	Brandi Harbaugh, Controller

Date: April 13, 2012

Subject: Project Reports – March 31, 2012

Attached are the quarterly project reports for the Borough's capital project funds.

Fund 400-Borough and Grant Funded School Capital Projects Fund Fund 401-Bond Funded Capital Projects Fund Fund 407-General Government Capital Projects Fund Fund 409-Resource Management Capital Projects Fund Fund 411-Solid Waste Capital Projects Fund Fund 434-Road Service Area Capital Projects Fund Fund 441-Nikiski Fire Service Area Capital Projects Fund Fund 442-Bear Creek Service Area Capital Projects Fund Fund 443-CES Service Area Capital Projects Fund Fund 444-Anchor Point Service Area Capital Projects Fund Fund 446-Kachemak Emergency Service Area Capital Projects Fund Fund 455-911 Communication Capital Projects Fund Fund 459-North Peninsula Recreation Service Area Capital Projects Fund Fund 490-Central Peninsula Hospital Capital Projects Fund

Fund 491-South Peninsula Hospital Capital Projects Fund

School Revenue Projects - Fund 400

Balances through March 31, 2012

	Project	Year Authorized	Site		uthorized Amount		FY12 Budge1				Expend FY12	-	otal LTD penditures	U	nexpended Balance	-
	00046	1995	Homer Maint. Shop	\$	31,324	¢	31,324	\$	_	\$	-	\$	31,324	*		
	00048	2007	Chapman Elementary	Ψ	50,000	Ψ	50,000	φ	350	Ψ	350	Ψ	49,650			
	11550	2010	Nanwalek Teacher Hsg		30,000		5,712		5,355		29,642		358			
	12WLD	2012	Nanwalek Welding		38,505		38,505		750		750		37,755			
	06195	2006	Ninilchik Elem.		492,671		27,055		9,016		474,632		18,039			
	12CAN	2012	Skyview HS Canopy		399,372		399,372		2,388		2,388		396,985			
	08232	2008	Homer High		12,000		11,783		-		217		11,783			
	08233	2008	Homer High		10,000		10,000		-		-		10,000	*		
	12723	2012	Homer High		80,000		80,000		2,071		2,071		77,929			
	12823	2012	Homer High		100,000		100,000		-		-		100,000			
	08320	2008	West Homer Elem.		50,000		49,698		4,342		4,645		45,356			
	12KIT	2012	Kenai Hi Kitcher		73,132		73,132		1,538		1,538		71,595			
	07314	2007	Sears Elem		30,000		16,051		-		13,949		16,051			
Grt	12029	2012	Seward Elementary		5,236		5,236		5,236		5,236		-			
	07716	2007	Seward High		30,000		29,547		2,474 1,131		2,926 1,131		27,074 178,767			
	12EXP	2012	Seward HS Shop Expansion		179,898 413,000		179,898 10,668		56		402,388		10,612	*		
	08743 12748	2008 2012	Seward Middle Soldotho High		75,000		75,000		- 50		402,000		75,000			
	08491	2012	Soldotna Higł Soldotna Middle		75,000		58,596		-		16,404		58,596	*		
	11851	2000	Portables & Outbuildings		135,000		105,882		105,882		135,000		-			
	12851	2012	Portables & Outbuilding		100,000		100,000		49,334		49,334		50,666			
Grt	07009	2007	Areawide Facilities		386,064		352,918		8,980		42,126		343,938			
0.1	08782	2008	Areawide Facilities		100,000		1,375		1,375		100,000		-			
	09727	2009	Areawide Facilities		200,000		159,954		26		40,072		159,928			
	09728	2009	Areawide Facilities		100,000		1,493		1,493		100,000		-			
	09780	2009	Areawide Facilitie		70,000		6,494		4,238		67,743		2,257			
	09782	2009	Areawide Facilities		80,000		79,624		20,186		20,562		59,438			
	09801	2009	Areawide Facilitie		100,000		23,170		23,170		100,000		-			
	09802	2009	Areawide Facilities		200,000		41,509		15,597		174,088		25,912			
	09803	2009	Areawide Facilitie		100,000		59,557		16,093		56,536		43,464			
	10755	2010	Areawide Facilities		100,000		28,512		28,512		100,000		-			
	10759	2010	Areawide Facilities		300,000		2,546		-		297,454		2,546			
	10802	2010	Areawide Facilities		125,000		125,000		4.947		- 25,102		125,000 74,898			
	10803	2010	Areawide Facilities		100,000 100,000		79,845 48,035		4,947 48,035		100,000		74,090			
	10855 10856	2010 2010	Areawide Facilities Areawide Facilities		75,000		48,035		16,259		72,004		2,996			
	10850	2010	Areawide Facilities		150,000		9,914		6,584		146,669		3,331			
	11728	2010	Areawide Facilities		100,000		95,667		78,675		83,008		16,992			
	11755	2011	Areawide Facilities		125,000		117,294		71,971		79,677		45,323			
	11756	2011	Areawide Facilities		100,000		24,182		1,712		77,530		22,470			
	11758	2011	Areawide Facilities		100,000		58,605		24,202		65,597		34,403			
	11759	2011	Areawide Facilities		200,000		181,188		98,140		116,952		83,048			
	11780	2011	Areawide Facilitie		100,000		65,418		7,309		41,891		58,109			
	11801	2011	Areawide Facilities		200,000		94,068		70,188		176,119		23,881			
	11802	2011	Areawide Facilities		175,000		175,000		-		-		175,000			
	11855	2011	Areawide Facilities		62,000		49,147		47,539		60,392		1,608			
	11SEC	2011	Areawide Facilities		160,000		160,000		120,255		120,255		39,745			
	12860	2012	Areawide Facilities		100,000		100,000		24,647		24,647		75,353			
	12856	2012	Areawide Facilities		125,000		125,000		-		-		125,000			
	12728	2012	Areawide Facilities		125,000		125,000		-		-		125,000			
	12780	2012	Areawide Facilities		125,000		125,000		-		-		125,000			
	12755	2012	Areawide Facilities		125,000		125,000 100,000		- 59,982		- 59,982		125,000 40,018			
	12758	2012	Areawide Facilitie: Areawide Facilitie:		100,000 120,000		120,000		59,962		- 10,002		120,000			
	12802 12803	2012 2012	Areawide Facilities		75,000		75,000		-		-		75,000			
	AUDOR	2012	Areawide Facilities		32,585		32,585		26,006		26,006		6,579			
	SMART	2011	FY11 KPBSD Smart Bd.		154,000		18,466		13,670		149,204		4,796			
	Total		•	\$	7,099,786	\$	4,463,283	\$	1,029,714	\$	3,666,217	\$	3,433,569_			

School Revenue Projects - Fund 400

Balances through March 31, 2012

Project	Year Authorized	Site	Authorized Amount	FY12 Budget	Expend FY12	Total LTD Expenditures	U	nexpended Balance
	Beginning Fund Bala	ance 6/30/11					\$	2,347,214
	FY2012 Local Cont FY2012 Local Cont FY2012 Local Cont FY2012 Local Cont FY2012 Local Cont FY2012 Local Cont	iribution - KPBSD Ker iribution - KPBSD Nar iribution - KPBSD Sev iribution - KPBSD Sky iribution - KPBSD Aur iribution - KPBSD Por iribution - KPBSD Sm	nai Central High, FY207 hwalek Welding Shop, I ward H.S. Shop, FT201 rview H.S. Shop Canop fora, FY2011 appropria table Buildings, FY201 art Board Project	FY2012 appropria 2 appropriation 2 y, FY2012 appro tion 2010-19-45	ation 2011-19-74 011-19-74 priation 2011-19-74	\$ 950,000 73,132.00 38,505.00 179,898.00 399,372.00 32,585 75,000 18,466 374,204		2,141,162
	Funds Applied - Cu	rrent Year Expendit	ures					(1,029,714)
	Funds obligated to e	xisting projects						(3,433,569)
	Projects completed,	cancelled or other fur	nding source identified.				·	110,532
	Funds available for	appropriation and t	o satisfy future capita	al expansion pla	ns.		\$	135,625

Bond Projects - Fund 401 Balances through March 31, 2012

Project	Year Appropriated	d Site	Project Description	Authorized Amount	FY12 Budget	Expend FY12	Fotal LTD penditures	U	nexpended Balance
7ROOF	2007	McNeil Canyon Elementary	Reroof Project	\$ 750,100	\$ 95,238	\$ 95,200	\$ 750,062	\$	38
08SHB	2008	South Peninsula Hospital	FY08 SPH Cap Improv.Bonds	15,453,702	54,880	5,377	15,404,199	·	49,503
08SH1	2010	South Peninsula Hospital	SPH MRI Bldg Construction	625,000	103,081	10,991	532,910		92,090
10SWB	2010	Central Peninsula Landfill	Landfill Expansion Project	4,960,000	2,089,190	1,031,515	3,902,324		1,057,676
11SCH	2011	Areawide Roof Replacements	KPBSD Roof Replacements	16,865,000	15,176,224	2,738,761	 4,427,537		12,437,463
Total				\$38,653,802	\$ 17,518,613	\$ 3,881,844	\$ 25,017,031	\$	13,636,771
	Beginning Fu	nd Balance 6/30/11						\$	17,653,042
	Funds Provid								
		V Bond (FY10) Interest BSD Roofing Bonds Interest					\$ 150 (4,473)		
	Total Fund	s Provided							(4,323)
	Funds Applie	d - Current Year Expenditures							(3,881,844)
	Funds obligat	ted to existing projects							(13,636,771)
	Projects com	pleted or cancelled							<u> </u>
	Funds availa	ble for appropriation and to	satisfy future capital expansion pla	ns				\$	130,105
	Components	of Fund Balance							
	00 Bond Inte								1,013
	03 Solid Wa	ste Bond Interest							11,339
	06 CES Bor	nd Interest							2,610
	10 Solid Wa	ste Bond Interest							3,745
		oansion Bond Interest							13,838
		ansion Bond Interest							1,427
	08 SPH Bor								30,181
		ond Interest							43,818
		Roofing Bonds Interest						¢	22,133 130,105
	Total Fund E	salance					1	\$	130,105

General Government Projects - Fund 407 Balances through March 31, 2012

Project	Year Appropriated	Project Description		uthorized Amount	FY12 Budget	xpend FY12	Total LTD penditures	U	nexpended Balance	
08STX	2008	Sales Tax System Modification	\$	83,536	\$ -	\$ -	\$ 83,536	\$	-	,
84073	2008	Vehicle Parking		125,000	72,109	17,983	70,874		54,126	
09407	2009	Conference Rooms Upgrade		100,000	75,995	1,042	25,047		74,953	
09AIR	2009	FY09 Cooling System for MIS Computer Rm.		558,595	49,576	25,467	534,485		24,110	
09SEC	2009	Security Upgrades - Binkley Street		100,000	99,710	-	291		99,710	*
09POP	2009	SWD/Poppy Lane Bldg Remodel		250,000	210,959	-	39,041		210,959	*
10407	2010	Administration Building Remodel		139,324	61,521	43,140	128,641		10,684	
1040A	2010	Administration Building Remodel FIN/Legal		149,497	149,497	9,200	9,200		140,297	
10HVC	2010	HVAC/Fire Alarm/Sprinkler		450,000	 434,721	713	15,992		434,008	*
Total			\$1	,955,953	\$ 1,154,088	\$ 97,545	\$ 907,107.35	\$	1,048,845	1
	Beginning F	und Balance 6/30/11						\$	1,230,475	
	Funds Prov FY12 Tran	ided: sfer from General Fund					\$ -			
	Total Fun	ds Provided					 		-	
	Funds Appli	ed - Current Year Expenditures							(97,545)	
	Funds oblig	ated to existing projects							(1,048,845)	
	Projects cor	npleted or cancelled					*		744,676	
	Funds avai		\$	828,761						

Resource Management Projects - Fund 409 Balances through March 31, 2012

Appropriated	Project Description		orized ount		Y12 dget	Expend FY12	al LTD nditures		expended alance
		\$		\$		\$ -	\$ -	\$	
Beginning Fund Bala	ance 6/30/11							\$	38,132
Funds Provided: FY2012 Transfer fr Grants Awarded Total Funds Provi							\$ -	-	-
Funds Applied - Curi	rent Year Expenditures								-
Funds obligated to e	xisting projects								-
Projects completed of	or cancelled							<u> </u>	
Funds available for	appropriation and to satisfy	future ca	pital ex	pansi	on pla	ns.		\$	38,132

Solid Waste Projects - Fund 411 Balances through March 31, 2012

	Dalai	-	Walch 51, 2012		EV/40	European d	Tatal I TD	the sum and ad
	Drojact	Year Appropriated	Project Description	Authorized Amount	FY12 Budget	Expend FY12	Total LTD Expenditures	Unexpended Balance
-	09CAM	2009	Remote Monitoring @ SW Sites	\$ 135,924			\$ 135,078	\$ 846
	10GAS	2009	CPL Gas Master Plan Develop.	100,000	6,988	266	93,277	6,723 [•]
	10HOM	2010	Homer Transf. Station Design	614,736	255,557	82,867	442,046	172,690
	11PPP	2011	Pollution Prevention Program	100,000	99,801	8,280	8,479	91,521
	11PTG	2011	Pt. Graham LF Feasibility Study	185,000	181,887	64,655	67,768	117,232
	12LMS	2012	CPL Leacheate Management Study		150,000	39,757	39,757	110,243
	12SCL	2012	CPL Truck Scale Replacement	250,000	250,000	2,451	2,451	247,549
Grl	12380	2012	Homer Transfer Station	8,998,000	8,998,000	1,545,228	1,545,228	7,452,772
			-	\$10,533,660	\$ 9,954,980	\$ 1,755,405	\$ 2,334,085	\$ 8,199,575
			nd Balance 6/30/11				\$ 887,842	
		Closure/P	ostclosure Costs				4,698,979	\$ 5,586,821
								φ 5,560,621
		Funds Provid	ed:					
			nsfer from Solid Waste Operating				150,000	
			vision for Future Closure/postclosure	coste			758,929	
		Interest	n de d				84,381	
		Grants Awa Total Fund					8,998,000	0 001 210
		rotal Fund	s Provideo					9,991,310
		Funds Applie	d:					
			r Expenditures				(1,755,405)	
			r Closure/Postclosure Expenditure:					_
								(1,755,405)
		Funds obligat	ted to existing projects					(8,199,575)
		Projects com	pleted or cancelled				*	6,723
		Funds availa	ble for appropriation and to satisf	y future capita	al expansion p	olans.		\$ 5,629,874
		Closure/Pos	tclosure Liability					(5,457,908)
		Net Funds av	vailable for appropriation and to sa	atisfy future c	apital expansi	on plans.		<u>\$ 171,965</u>

RSA Capital Projects - Fund 434

Balances through March 31, 2012

Project	Year Appropriated	Project Description	Authorized Amount	FY12 Budget	Expend FY12	Fotal LTD penditures	U	nexpended Balance
Project Fu		nsfer from Lands Management		 	 	 		
W7WOO	2011	Widgeon Woods Sub., Phase 2	\$ 243,553	\$ 243,553	\$ 243,534	\$ 243,534	\$	19
2011 Stat	te Grant for Bo	orough-Wide Road Improvements (\$5,000,00	0)					
11252	2011	Borough-wide Road Improvements	4,419,800	\$ 4,419,800	\$ -	\$ -		4,419,800
N1CAB	2011	Cabin Lake Drive	262,456	253,953	211,112	219,616		42,841
W7EVE	2011	Even Lane	55,187	34,065	18,358	39,481		15,706
W7RIV	2011	River Hills	262,557	246,068	246,068	262,557		-
		rough-Wide Road Improvements (\$4,500,00	0)					
12383	2012	Borough-wide Road Improvements	4,500,000	4,500,000	-	-		4,500,000
Projects /	Associated wi	th DCCED Legislative Grant (\$8,400,000)						
9STIP**	2009	DCCED Legislative Road Improve. Grant	1,627,457	1,600,497	-	26,960		1,600,497
9KEYS	2008	Keystone Drive Improve DCCED Grant	753,322	-	-	753,322		
E2BEA	2009	Beach Drive	21,546	21,546	1,185	1,185		20,361
N3BEL	2009	Bell Ave. & Boondocker Street	8,127	8,127	8,127	8,127		-
W1JUE	2009	Juel, Kenaitze, Neilson	26,881	19,169	950	8,662		18,219
C6KBD	2010	K-B Drive & Bye Way	354,375	336,155	145,789	164,009		190,366
C10FA	2010	Fannie Mae Ave. & Reger Road -1	9,454	9,454	9,454	9,454		-
N1GAL N2MER	2010 2010	Galankan St., Thunder Rd. & Sandy Ln Mercedes Court	348,333	342,760	323,666	348,333		-
N5SMI	2010	Smith Road	74,095 127,361	62,939 43,055	62,939 12,045	74,095 127,361		-
S5SHE	2010	Sheep Drive and Charlie Drive	357,859	353,799	353,799	357,859		-
S3KAR	2010	Karen Circle	84,257	73,185	73,185	84,257		-
WIOLD	2010	Old Kasilof Rd., Yellow Brick Rd., Fox	406,763	392,345	370,491	384,909		21,854
W4RID	2010	Ridgefield Road	495,956	475,495	459,591	480,052		15,904
N1TRE	2011	Treasure Chest Ave. & Grouse Ave.	124,192	-	-	124,192		-
S7GLA	2011	Glacierview Rd. Emergency Culvert Replace.	59,622	-	-	59,622		-
C1COZ	2011	Cozy Firelight St., White Spruce, Tributary	370,348	30,438	30,438	370,348		-
C1VIO	2011	Vio Rd,AnnaLn,Elsa Ln,Eldorado	32,362	32,362	2,846	2,846		29,516
C2GRE	2011	Greenwood Court	14,507	14,507	1,466	1,466		13,041
C4RAI	2011	Rainbow Dr., Haneybee & East Lake Aves.	414,403	-	-	414,403		-
C4MAY	2011	Mayoni St & Inukshuk Ct.	19,715	19,715	118	118		19,597
C5EDD	2011	Eddy Lane Drainage	21,657	21,657	-	-		21,657
C5GOL C5NOR	2011 2011	Golden Eagle Ave. & Chisik St. N.Kobuk St.,View Ln, Mary Ave, Central	22,617 40,260	22,617 40,260	10,982 356	10,982 356		11,635 39,904
C5STR	2011	Strawberry Rd., Strawberry Ct., & Dori Lynn	20,545	20,545	1,093	1,093		19,452
C5SUT	2011	Suthard Blvd and Parkway Avenue	88,382	70,171	59,559	77,771		10,611
E3MOA	2011	Moat Way, Excalibur, Camelot	281,625	260,004	216,036	237,656		43,969
E3STA	2011	Starr Lane	14,191	14,191	593	593		13,598
E4DEP	2011	Depot Road - Moose Pass	112,548	107,984	107,984	112,548		-
N1CAB	2011	Cabin Lake Drive	458	-	-	458		-
N3SUV	2011	Suva St, Ambryn Ave, Galen Ave, Tikopia St.	33,738	33,738	617	617		33,121
N5GEO	2011	Georgine Lake Road	25,879	25,879	11,334	11,334		14,545
N5WAN	2011	Wanda Dr., & Range View Ct.	25,050	25,050	10,041	10,041		15,009
S4RID	2011	Ridge St., Ring of Fire Ave. & Spruce Circle	515,568	412,202	392,256	515,568		-
S5KAT	2011	Katamar Ave. E., Brown Drive	22,621	22,621	297	297		22,324
W1TER	2011	Territorial Rd. & Chena Dr.	19,677	19,677	516	516		19,161
W2ETA	2011	Etau Maku, Tyena Ka Rd., Kwanta Hah	99,408	99,408	64,328	64,328		35,081
W3STO	2011	Stol Rd. (Ph#2)	31,510	31,510	8,797	8,797		22,713
W6ROO W6YAL	2011 2011	Roosevelt Ave. Yale St., Princeton Ave.	356,809 16,363	321,337 16,363	203,962 5,818	239,434 5,818		117,375 10,545
W7DAN	2011	Dana Bayes Street	238,766	159,380	144,471	223,856		14,910
W7RAV	2011	Ravenwood Street	24,075	24,075	12,585	12,585		11,490
W7RIV	2011	River Hills Dr., upgrade/pave	465		,000	465		-
W7VIR	2011	Virginia Dr., and Gary Ave.	254,771	132,302	122,264	244,734		10,038
W7WOO	2011	Widgeon Woods Sub., Phase 2	308,119		-	115,713		192,405
C3G00	2012	Gooseberry Road	21,593	21,593	9,998	9,998		11,595
C4INU	2012	Inukshuk Court	14,105	14,105	593	593		13,512
N2GEM	2012	Gemstone Road	13,723	13,723	5,442	5,442		8,281
N5RAM	2012	Ramona Street	26,801	26,801	11,249	11,249		15,552
W1RUF	2012	Ruffed Grouse	17,739	17,739	6,276	6,276		11,463

	Appropriated	Project Description	Authorized Amount	FY12 Budget	Expend FY12	Total LTD Expenditures		nexpended Balance
	Associated wi							
DOTPF	2010	FY10 DOTPF GRANT	691	-	-	691 211,886		-
C10CH C10DE	2009 2009	Cherokee, Fallhaven & Stassi Lane Deville Road	211,886 69,735	-	-	69,735		_
C3LAK	2009	Lake Street	385,533	-	-	385,533		-
C3MOO	2009	Moose Ridge Ave, Amow & Kyee Streets	1,899	-	-	1,899		-
C6ARC	2009	Archie Drive	9,771	-	-	9,771		-
C6EVE	2009	Even Lane	55,423	-	-	55,423		-
C6IDI	2009	Iditarod & Nancy Streets	121,652	-	-	121,652		-
C6WOO	2009	Wood Drive	299,235		-	299,235 10,663		-
E2BEA E3STO	2009 2009	Beach Drive Stoney Creek, Bruno Bridge	10,663 423,850	-	-	423,849		-
N1INT	2009	Interlake Dr. & Shelikoff Street	195,676	-	-	195,676		-
N3BEL	2009	Bell Ave. & Boondocker Street	352,543	327,566	327,566	352,543		-
N5TAU	2009	Tauriainen Trail	254,457	-	-	254,457		-
S4SAR	2009	Sary Sue and David Lee	198,633	-	-	198,633		-
S7BON	2009	Bonnie Avenue	163,004	-	-	163,004		-
S8EAS	2009	East End Road	587,914	-	-	587,914		-
W1JUE W6LIB	2009 2009	Juel, Kenaitze, Nielson	1,300 278,036	-	-	1,300 278,036		-
C10FA	2009	Liberty, Commerce, Brumlow, Masters, etc. Fannie Mae Ave. & Reger Road -1	355,062	-	-	355,062		-
C10MO	2010	Moose Range Drive	462,304	-	-	462,304		-
C10RI		Ridgecrest Circle, Greenfield Dr.	219,034	-	-	219,034		-
C1COZ		Cozy Firelight St., White Spruce, Tributary	57,703	-	-	57,703		-
C2GRA	2010	Grandview Drive, Misty Morning Ave.	414,424	5,167	5,167	414,424		-
C4RAI	2010	Rainbow Dr., Haneybee Ave.East Lake Ave.	41,791	-	-	41,791		-
C5IRO		Irons St., Petroulias Dr., & Rasmussent Ct.	387,008	-	-	387,008		-
C6BON E3MOA	2010 2010	Bonita Ave., Knackstedt St.,Radcliff Ave Moat Way, Excalibur, Camelot	454,650 163,994	137,225	- 137,225	454,650 163,994		-
E3WOL	2010	Wolfe Trail Circle	43,461		-	43,461		-
N1TRE		Treasure Chest Ave. & Grouse Ave.	34,004	-	-	34,004		-
N1WAR	2010	Warren Avenue	116,547	-	-	116,547		-
N3BIR		Birchwood Drive & Jeffrey Ave.	130,953	-	-	130,953		-
S4RID		Ridge St., Ring of Fire Ave. & Spruce Circle	42,246	-	-	42,246		-
S5BEL	2010	Belknap Dr., Augusta Ln., Augusta Circle	181,679	-	-	181,679		-
S5SHE S7GLA	2010 2010	Sheep Drive and Charlie Drive Glacierview Road Emergency Culvert	16,487 4,294	-	-	16,487 4,294		-
W1PAT	2010	Patrick Dr. & Eastway Road	131,253	-	-	131,253		-
W2ETA		Etau Maku, Tyena Ka Rd., Kwanta Hah	224,079	117,473	117,473	224,080		-
W3CAB		Cabin Ave., Lichen St & Reggies Ave.	271,082	-	-	271,082		-
W3TRI		Tri Rd., & Denise Street	333,090	-	-	333,090		-
W4SUN	2010	Sunshine Drive	123,573	-	-	123,573		-
W4TAL	2010	Tall Tree Avenue	169,382		-	169,382		
		Totals	\$ 26,143,552	\$ 16,095,351	\$ 4,570,037	\$ 14,495,887		
	Beginning Fu	nd Balance 6/30/11					\$	1,918,738
	Funds Provide							
		sfer from Fund 250 - Land Management				51,147		
	Grants Awar EY2012 Inte	aea rest Earnings				15,194,315 2,922		
	Total Funds	•					-	15,248,384
	Funds Applied	d - Current Year Expenditures						(4,570,037)
	Funds obligat	ed to existing projects						(11,647,666)
	Projects comp	pleted or cancelled by Service Area Board Act	ion					
	Funds availa	ble for appropriation and to satisfy future o	capital expansio	n plans.			_\$	949,418
	Non-Project s	pecific STIP Grant, DOTPF Grant, and FY 20	11 State Grant					10,520,297
	Funds availa	ble for appropriation and to satisfy future o	capital expansio	n plans.			\$	11,469,715

Nikiski Fire Projects - Fund 441 Balances through March 31, 2012

-	Project	Year Appropriated	Project Description	 uthorized Amount		FY12 Budget	E	Expend FY12	lotal LTD penditures		expended Balance
Grt	10411	2010	NFSA Fire Station Construction local funding	\$ 1,500,000 54,000	\$	17,398 30,605	\$	17,398 29,711	\$ 1,500,000 53,106	\$	- 894
	8INT3	2011	Wildland Firefighting Equipment	40,907		27,438		24,960	38,429		2,478
Grt/Local		2011	Fire Alarm System at Station #1	103,040		103,040		69,966	69,966		33,075
0.010000	11411	2011	NSFA Sign Replcmnt-Stn. #1	78,000		73,882		73,863	77,981		19
	11412	2011	Glidescopes	29,875		10,386		· -	19,489		10,386
	11414	2011	Engineering Survey - Stn. #1	10,000		10,000		2,241	2,241		7,759
	12COR	2012	Sta. 2 - Corrosive Water Mitigation	30,000		30,000		6,402	6,402		23,598
Grt/Local	12411	2012	Two 4,000 GPM Tankers/Pumpers	1,050,000		1,050,000		879,320	879,320		170,680
	12412	2012	Air Bottle Replacement for SCBA's	 \$15,000		\$15,000		14,998	14,998		2
	Total			\$ 2,910,822	\$	1,367,749	\$ 1	,118,859	\$ 2,661,931	\$	248,891
		Funds Provide FY2012 Trai Grants Awar FY2012 Inte Total Funds Funds Applied Current Yea Funds obligat Projects comp	nsfer from Operating Fund rded rest Earnings s Provided		ex	pansion pl	ans		\$ 140,000 262,398 21,314	(1	,680,311 423,712 ,118,859) (248,891) - - 736,274

Bear Creek Fire Service Area Projects - Fund 442 Balances through March 31, 2012

	Project	Year Appropriated	Project Description		uthorized Amount	I	FY12 Budget		kpend FY12	•	otal LTD penditures		expended Balance
•	09421	2009	SCBA Fill Sta Replacement	\$	10,000	\$	1,919	\$	1,919	\$	10,000	\$	-
Grt	09422	2009	New Station Design		150,000		9,626		-		140,374		9,626
	09482	2009	DCCED Grt-Toward Multi-Use Facility		55,000		40,932		704		14,773		40,227
	10421	2012	Hose bed for Tanker/Pumper		7,114		7,114		-		-		7,114
	11421	2011	New Fire Station-Site Work		65,000		65,000		-		-		65,000
	12421	2012	Land for Proposed Station		100,000		100,000		1,455		1,455		98,545
	12422	2012	Mobile Radio Repeater		15,000		15,000		-		-		15,000
	Total			\$	402,114	\$	239,591	\$	4,078	\$	166,602	\$	235,512
		Funds Provide	sfer from Operating Fund ded est Earnings							\$	100,000 40,932 3,396	\$	157,923 144,328
		Funds Applied	- Current Year Expenditures										(4,078)
		Funds obligate	ed to existing projects										(235,512)
		Projects comp	leted or cancelled by Service Area Boa	ard A	Actior								
		Funds available for appropriation and to satisfy future capital expansion plans.											62,659

Central Emergency Services Projects - Fund 443 Balances through March 31, 2012

Project	Year Appropriated	Project Description		orized		FY12 Budget		kpend FY12		otal LTD penditures		expended Balance	
11033	2011	Off-Road Vehicles	\$	50,000	\$	1,009	\$	478	\$	49,469	\$	531	*
11461	2011	Mechanic Vehicle	1	52,250		4,876		4,299		151,673		577	*
11466	2011	Radio Equipment Upgrade	4	00,000		393,838	1	29,091		135,253		264,747	
12461	2012	Soldotna Sta. 1 Remodel Desig	2	00,000		200,000		377		377		199,623	
12462	2012	Training Officer Vehicle Replace	4	50,000		50,000	:	38,761		38,761		11,239	
		Ambulance				190,000		-		-		190,000	
12464		Wildland Interface Engine - Kas	6	67,226		667,226		•		667,226		-	
		•		•			1	•					*
						•							
12469	2012	Training Facility Relocatior	3	50,000		350,000		55,720		55,720		294,280	
		-	\$ 2,1	89,476	\$ 1	,986,948	\$9	97,672	\$ ^	1,200,200	\$	989,276	,
								lane	\$	900,000 201,009 17,860		1,118,868 (997,672) (989,276) 10,030	
	11033 11461 11466 12461 12462 12463	11033 2011 11461 2011 11461 2011 12461 2012 12462 2012 12463 2012 12464 2012 12465 2012 12466 2012 12469 2012 Beginning Fur Funds Provide FY2012 Trar Grants Awar FY2012 Inter Total Funds Funds Applied Funds obligate	11033 2011 Off-Road Vehicles 11461 2011 Radio Equipment Upgrade 12461 2012 Soldotna Sta. 1 Remodel Desig 12462 2012 Training Officer Vehicle Replace 12463 2012 Ambulance 12464 2012 Wildland Interface Engine - Kas 12466 2012 ECG Monitor Replacement 12468 2012 Storage Locker Replacement 12469 2012 Training Facility Relocatior Beginning Fund Balance 6/30/11 Funds Provided: FY2012 Transfer from Operating Fund Grants Awarded FY2012 Interest Earnings Total Funds Provided Funds Applied - Current Year Expenditures Funds obligated to existing projects Projects completed or cancelled by Service Are	11033 2011 Off-Road Vehicles \$ 11461 2011 Mechanic Vehicle 1 11466 2011 Radio Equipment Upgrade 4 12461 2012 Soldotna Sta. 1 Remodel Desig 2 12462 2012 Training Officer Vehicle Replace 1 12463 2012 Ambulance 1 12464 2012 Wildland Interface Engine - Kas 6 12464 2012 ECG Monitor Replacement 1 12468 2012 Storage Locker Replacement 1 12468 2012 Training Facility Relocatior 3 § 2,1 Beginning Fund Balance 6/30/11 § 2,1 Image: Figure 1 Storage Locker Replacement 3 12469 2012 Training Facility Relocatior 3 Image: 2,1 Storage Locker Replacement 3 3 Image: 2,1 Storage Locker Replacement 3 3 Image: 2,1 Storage Locker Replacement 3 3 Image: 2,1 Storage Locker Replacement 4 3	11033 2011 Off-Road Vehicles \$ 50,000 11461 2011 Mechanic Vehicle 152,250 11466 2011 Radio Equipment Upgrade 400,000 12461 2012 Soldotna Sta. 1 Remodel Desig 200,000 12462 2012 Training Officer Vehicle Replace 50,000 12463 2012 Ambulance 190,000 12464 2012 Wildland Interface Engine - Kas 667,226 12466 2012 ECG Monitor Replacement 109,000 12468 2012 Storage Locker Replacement 21,000 12469 2012 Training Facility Relocatior 350,000 \$ 2,189,476 \$ 2,189,476 \$ 2,189,476 Beginning Fund Balance 6/30/11 \$ Funds Awarded \$ FY2012 Interest Earnings Fotal Funds Provided \$ Funds Ap	11033 2011 Off-Road Vehicles \$ 50,000 \$ 11461 2011 Mechanic Vehicle 152,250 11466 2011 Radio Equipment Upgrade 400,000 12461 2012 Soldotna Sta. 1 Remodel Desig 200,000 12462 2012 Training Officer Vehicle Replace 50,000 12463 2012 Ambulance 190,000 12464 2012 Wildland Interface Engine - Kas 667,226 12466 2012 ECG Monitor Replacement 109,000 12468 2012 Storage Locker Replacement 21,000 12469 2012 Training Facility Relocatior 350,000 12469 2012 Interest Earnings Total Funds Awarded FY2012 Interest Earnings Total Funds Provided Funds obligated to existing p	110332011Off-Road Vehicles\$ 50,000\$ 1,009114612011Mechanic Vehicle152,2504,876114662011Radio Equipment Upgrade400,000393,838124612012Soldotna Sta. 1 Remodel Desig200,000200,000124622012Training Officer Vehicle Replace50,00050,000124632012Ambulance190,000190,000124642012Wildland Interface Engine - Kas667,226667,226124662012ECG Monitor Replacement109,000109,000124682012Storage Locker Replacement21,00021,000124692012Training Facility Relocatior350,000350,000124692012Training Facility Relocatior350,000350,00	110332011Off-Road Vehicles\$ 50,000\$ 1,009\$114612011Mechanic Vehicle152,2504,876114662011Radio Equipment Upgrade400,000393,83811124612012Soldotna Sta. 1 Remodel Desig200,000200,000124622012Training Officer Vehicle Replact50,00050,000124632012Ambulance190,000190,000124642012Wildland Interface Engine - Kas667,22666124662012ECG Monitor Replacement109,000109,000124682012Storage Locker Replacement21,00021,000124692012Training Facility Relocatior350,000350,000124692012Training Facility Relocatior350,00	11033 2011 Off-Road Vehicles \$ 50,000 \$ 1,009 \$ 478 11461 2011 Mechanic Vehicle 152,250 4,876 4,299 11466 2011 Radio Equipment Upgrade 400,000 393,838 129,091 12461 2012 Soldotna Sta. 1 Remodel Desig 200,000 200,000 38,761 12462 2012 Training Officer Vehicle Replace 50,000 50,000 38,761 12463 2012 Ambulance 190,000 190,000 - 12464 2012 Wildland Interface Engine - Kas 667,226 667,226 667,226 12466 2012 ECG Monitor Replacement 109,000 199,000 99,741 12468 2012 Storage Locker Replacement 21,000 21,000 1,979 12469 2012 Training Facility Relocatior 350,000 350,000 55,720 \$ \$ 2,189,476< \$ 1,986,948< \$ 997,672	11033 2011 Off-Road Vehicles \$ 50,000 \$ 1,009 \$ 478 \$ 11461 2011 Mechanic Vehicle 152,250 4,876 4,299 11466 2011 Radio Equipment Upgrade 400,000 393,838 129,091 12461 2012 Soldotna Sta. 1 Remodel Desig 200,000 200,000 377 12462 2012 Training Officer Vehicle Replact 50,000 50,000 38,761 12463 2012 Ambulance 190,000 190,000 - 12464 2012 Wildland Interface Engine - Kas 667,226 667,226 12465 2012 ECG Monitor Replacement 109,000 190,000 19,79 12468 2012 Storage Locker Replacement 21,000 21,000 1,979 12469 2012 Training Facility Relocatior 350,000 350,000 55,720 \$ 2,189,476 \$ 1,986,948 \$ 997,672 \$ 4 Beginning Fund Balance 6/30/11 Funds Awarded \$ 5 Fy2012 Interest Earnings	11033 2011 Off-Road Vehicles \$ 50,000 \$ 1,009 \$ 478 \$ 49,469 11461 2011 Mechanic Vehicle 152,250 4,876 4,299 151,673 11466 2011 Radio Equipment Upgrade 400,000 393,838 129,091 135,253 12461 2012 Stoldotna Sta, 1 Remodel Desig 200,000 200,000 377 377 12462 2012 Training Officer Vehicle Replace 50,000 50,000 38,761 38,761 12463 2012 Ambulance 190,000 190,000 - - - 12464 2012 Wildland Interface Engine - Kas 667,226 667,226 667,226 667,226 667,226 667,226 667,226 667,226 667,226 667,226 667,226 55,720 1,979 1,970 1,974 1,974 1,97,410 1,974	11033 2011 Off-Road Vehicles \$ 50,000 \$ 1,009 \$ 478 \$ 49,469 \$ 11461 2011 Mechanic Vehicle 152,250 4,876 4,299 151,673 11466 2011 Radio Equipment Upgrade 400,000 393,838 129,091 135,253 12461 2012 Soldotna Sta, 1 Remodel Desig 200,000 200,000 377 377 12462 2012 Training Officer Vehicle Replace 50,000 50,000 38,761 38,761 12463 2012 Ambulance 190,000 190,000 - - - 12464 2012 Wildland Interface Engine - Kas 667,226 667,226 667,226 667,226 667,226 667,226 667,226 667,226 667,226 667,226 667,226 667,226 667,226 667,226 667,226 667,226 667,226 667,226 667,226 65,720 55,720 55,720 55,720 55,720 55,720 55,720 55,720 55,720 55,720 52,189,476 \$1,986,948 \$997,672 \$1,200,200 \$ 900,000 <td>11033 2011 Off-Road Vehicles \$ 50,000 \$ 1,009 \$ 478 \$ 49,469 \$ 531 11461 2011 Mechanic Vehicle 152,250 4,876 4,299 151,673 577 11466 2011 Radio Equipment Upgrade 400,000 39,383 129,091 135,253 264,747 12461 2012 Soldotna Sta. 1 Remodel Desig 200,000 200,000 377 377 199,623 12462 2012 Training Officer Vehicle Replace 50,000 50,000 38,761 38,761 11,239 12463 2012 Ambulance 190,000 190,000 - - 190,000 12464 2012 Wildland Interface Engine - Kas 667,226 667,226 667,226 667,226 - 12466 2012 Storage Locker Replacement 100,000 19,979 1,979 19,021 12469 2012 Training Facility Relocatior 350,000 350,000 55,720 294,280 12469 2012 Training Facility Relocatior 350,000 350,000 55,720 294,280</td>	11033 2011 Off-Road Vehicles \$ 50,000 \$ 1,009 \$ 478 \$ 49,469 \$ 531 11461 2011 Mechanic Vehicle 152,250 4,876 4,299 151,673 577 11466 2011 Radio Equipment Upgrade 400,000 39,383 129,091 135,253 264,747 12461 2012 Soldotna Sta. 1 Remodel Desig 200,000 200,000 377 377 199,623 12462 2012 Training Officer Vehicle Replace 50,000 50,000 38,761 38,761 11,239 12463 2012 Ambulance 190,000 190,000 - - 190,000 12464 2012 Wildland Interface Engine - Kas 667,226 667,226 667,226 667,226 - 12466 2012 Storage Locker Replacement 100,000 19,979 1,979 19,021 12469 2012 Training Facility Relocatior 350,000 350,000 55,720 294,280 12469 2012 Training Facility Relocatior 350,000 350,000 55,720 294,280

Kachemak Service Area Capital Projects - Fund 446 Balances through March 31, 2012

Proiec	Year t Appropriated	Project Description		uthorized Amount	I	FY12 Budget	E	Expend FY12	otal LTD enditures	expended Balance
08481	2008	FY08 Diamond Ridge Sta. Dvlpn	\$	75,000	\$		\$	18,066	\$ 64,076	\$ 10,924
ORPTE		Repeater	,	13,750		13,750		9,637	9,637	4,113
11TKF		Tanker/Pumper		341,250		341,250		221	221	341,029
Grt/Local 12379	2012	Diamond Ridge Station - Grant		450,000		450,000		45,266	45,266	404,734
12481	2012	5 Scott SCBA 4.5 Systems		36,640		36,640		36,640	36,640	-
То	tals		\$	916,640	\$	870,630	\$	109,829	\$ 155,840	\$ 760,800
	sfy	future cap	oita	l expansi	ion	plans.	\$ 100,000 350,000 7,724	\$ 437,814 457,724 (109,829) (760,800) - - 24,908		

Communication Center 911 Projects - Fund 455 Balances through March 31, 2012

	Project	Year Appropriated	Project Description		ithorized Amount	I	FY12 Budget	Expend FY12		otal LTD enditures	U	nexpended Balance
Grt Grt	NARBN	2011 2010	Narrow Banding FY10 Comm Econ Stimulus Prog: Pub Safety	\$	359,926 634,071	\$	318,926 292,376	\$318,926 292,376	\$	359,926 634,071	\$	
	Total			\$	993,997	\$	611,302	\$611,302	\$	993,997	\$	
		Beginning Fun	d Balance 6/30/11								\$	3,255
		Funds Provide Grants Awarc Total Funds	led						\$	611,302		611,302
		Funds Applied	- Current Year Expenditures									(611,302)
		Funds obligated to existing projects										-
		Projects compl	eted or cancelled by Service Area Board Action	ר								
		Funds availab		\$	3,255							

North Pen Rec Capital Projects-Fund 459 Balances through March 31, 2012

Project	Year Project Appropriated Project Description					FY12 Budget	E	Expend FY12	otal LTD penditures	expended Balance
11459 Grt 11SHO Grt 12028 12451 12452 12453 12453 12454	2011 2011 2012 2012 2012 2012 2012 2012	Glycol Exchange System Shower Replacement Playground Equipment DCCED Grant Wind Generation Feasibility Study 3/4 Ton Truck with Plow Security Cameras for NPRSA Facilities Siding & Exterior Paint for NCRC	\$	40,000 20,000 225,000 10,000 40,000 75,000 100,000	\$	31,772 3,102 225,000 10,000 40,000 75,000 100,000	\$	20,501 3,090 4,343 1,457 - 255 116	\$ 28,729 19,988 4,343 1,457 - 255 116	\$ 11,271 12 220,657 8,543 40,000 74,745 99,884
Total			\$	510,000	\$	484,874	\$	29,762	\$ 54,888	\$ 455,112
	Funds Provie FY2012 Tra Grants Awa	ansfer from Operating Fund							\$ 40,000 228,102 10,745	\$ 631,905
		ds Provided								278,847
	Funds Applie	ed - Current Year Expenditures								(29,762)
	Funds obliga	ated to existing projects								(455,112)
	Projects con	Во	ard Action						 	
	Funds avail	able for appropriation and to satis	fy 1	uture capi	ital	expansio	n pla	ans.	1	\$ 425,878

Anchor Point Fire Service Area Projects - Fund 444 Balances through March 31, 2012

Project	Year Appropriated	Project Description	Authorized Amount		-	FY12 Budget		pend Y12		otal LTD	expended Balance
11TNK 12PMP	2011 2012	Water Storage Tank Installation Class A Pumper	\$	50,000 225,000	\$	50,000 225,000	\$	474 -	\$	474 -	\$ 49,526 225,000
Total			\$	275,000	\$	275,000	\$	474	\$	474	\$ 274,526
	Beginning Fu	nd Balance 6/30/11									\$ 208,407
		ed: nsfer from Operating Fund rest Earnings							\$	100,000 4,275	
	Total Funds	-									104,275
	Funds Applied	I - Current Year Expenditures									(474)
	Funds obligated to existing projects										(274,526)
	Projects completed or cancelled by Service Area Board Action									,	 <u> </u>
	Funds availa	ble for appropriation and to sati	ns.			\$ 37,682					

Central Peninsula Hospital Capital Projects - Fund 490 Balances through March 31, 2012

Project	Year Authorized	Project Description		Authorized Amount		FY12 Budget	l	Expend FY12	rotal LTD penditures	U	nexpended Balance
ACTIV	E PROJE	CTS									
FUNDS F 11CCD 11COR	ROVIDED B 2011 2011	Y HOSPITAL PLANT REPLACEMENT FUND Document Exchange System 166/158 W Corral Ave	\$	455,148 350,000	\$	409,633 348,000	\$	- 345,054	\$ 45,515 347,054	\$	409,633 2,946
11MD1 12ANS 12IMG 12ONC 12OPR	2011 2012 2012 2012 2012 2012	Mundel bldg improvements Hospital Equipment Renovations-Imaging Dept. Radiation Oncology Facility Operating Room (4th)	_1	750,000 671,867 980,431 4,700,000 ,067,281.00	1	427,587 671,867 980,431 4,700,000 ,067,281.00		240,722 - 72 3,038 243,547	563,135 - 72 3,038 243,547		186,865 671,867 980,359 4,696,962 823,734
TOTAL F	UNDS PROV	IDED BY HOSPITAL PLANT REPLACEMENT	FUNE_\$	8,974,727	\$	8,604,799	\$	832,434	\$ 1,202,361	\$	7,772,365
ΤΟΤΑΙ		PROJECTS	\$	8,974,727	\$	8,604,799	\$	832,434	\$ 1,202,361	\$	7,772,365
ΤΟΤΑΙ		ETED PROJECTS	\$	-	\$	-	\$	-	\$ -	\$	
ΤΟΤΑΙ	CPGH C	CAPITAL PROJECTS	\$	8,974,727	\$	8,604,799	\$	832,434	\$ 1,202,361	\$	7,772,365
	Beginning F	und Balance 6/30/11								\$	601,158
	FY2012 Int	ded: ansfer from Operating Fund/PRF budgeted erest Earnings ds Provided							\$ 8,604,799 31,766		8,636,565
		ed - Current Year Expenditures ar Expenditures									(832,434)
	Funds obliga	ated to existing projects									(7,772,365)
	Projects con	npleted or cancelled									
	Funds avail	able for appropriation and to satisfy future c	apital ex	pansion pla	ns.						632,924
	Funds Reserv	ed For Kenai Health Center Maintenance 6/30/11								\$	485,239
	Audit Service State Contrik Local Contril	putions							\$ (2,100) 21,619 13,250 8,130		
	Total Funds	Provided									40,899
	Funds reserv	ed for Kenai Health Center maintenance							:		526,138
	Net amount a	vailable for appropriations								\$	106,786

South Peninsula Hospital Capital Projects - Fund 491 Balances through March 31, 2012

Project	Year Authorized	Project Description		Ithorized		FY12 Budget	E	Expend FY12		Fotal LTD penditures		expended Balance
8SH01	2008	FY08 Emergency Equipment	\$	140,000	\$		\$	<u> </u>	\$	77,330	\$	62,670
11SHK	2011	Security System Upgrade	*	50,000	*	24,443	Ŧ	250	•	25,807	Ŧ	24,193
11SHN	2011	OR Instrument Replacement		40,000		40,000		-		· -		40,000
11SHQ	2011	IT Backup Project		51,200		51,200		51,200		51,200		-
11SHS	2011	Nurse Communication System		30,000		30,000		7,476		7,476		22,524
11SHT	2011	Health Information Mgmt. Furniture		30,000		27,401		5,638		8,237		21,763
11SHU	2011	Medical Vacuum Unit		27,300		27,300		22,225		22,225		5,075
11SHV	2011	Server Replacement (3 Depts)		25,500		25,500		-		-		25,500
12SHA	2012	Various Equipment		331,999		331,999		127,512		127,512		204,487
12SHB	2012	Digital Fluoro/Radiology Unit		550,000		550,000		511,439		511,439		38,561
12SHC	2012	Orothopedic Instrumentation & Equip. Upgra		250,000		250,000		166,547		166,547		83,453
12SHD	2012	Nurse Call System		152,000		152,000		-		-		152,000
12SHE	2012	Anesthesia Machine		96,323		96,323		96,053		96,053		270
12SHF	2012	House Med Air/O2/Vcuum expansion in LTC		72,000		72,000		- 		-		72,000
12SHG	2012 2012	DXA Bone Densitometer Medical Air Unit		60,000 44,400		60,000 44,400		59,500		59,500		500
12SHH 12SHJ	2012	Ventilation System Upgrade		40,000		44,400		42,484 27,137		42,484 27,137		1,916 12,863
128HK	2012	Draeger Vital Sign Monitor		39,000		39,000		21,101		27,107		39,000
12SHL	2012	Inpatient Medication Management		37,500		37,500		9,000		9,000		28,500
12SHM	2012	Parking Lot Stairs		35,000		35,000		33,598		33,598		1,402
12SHN	2012	Network Switches		30,000		30,000				-		30,000
12SHP	2012	Parking Lot Upgrade		30,000		30,000		24,925		24,925		5,075
12SHQ	2012	Conference Room Relocations		30,000		30,000		30,000		30,000		-
12SHR	2012	Page Writer TC 70 Cardiograph/Carts		26,785		26,785		19,608		19,608		7,177
12SHS	2012	Ceiling Life		26,000		26,000		-		-		26,000
12SHT	2012	MRI Ferromagnetic Detection System		25,600		25,600		25,600		25,600		-
Total			\$ 2	2,270,607	\$	2,165,121	\$1	,260,193	\$	1,365,680	\$	904,927
Total		-	<u>Ψ</u> 4	.,270,007	¥	2,100,121	Ψ1	,200,195	Ψ	1,303,000	4	304,921
	Beginning F	Fund Balance 6/30/11									\$	560,226
	Funds Prov											
		ansfer from Operating Fund							\$	1,625,000		
		terest Earnings nds Provided								18,856		1,643,856
	Funds Appli	ied - Current Year Expenditures										
		ear Expenditures									(1,260,193)
	Funds oblig	ated to existing projects										(904,927)
	Projects cor	npleted or cancelled									-	
	Funds a∨ai	lable for appropriation and to satisfy fu	ture	capital ex	pa	nsion plans	•				\$	38,961



KENAI PENINSULA BOROUGH - FINANCE DEPARTMENT

TO:	Gary Knopp, President Kenai Peninsula Borough Assembly Members
THRU:	Mike Navarre, Mayor
FROM:	Craig C. Chapman, Finance Director C Chap
DATE:	4/16/2012

SUBJECT: Investment Portfolio Report

Attached is a report on the Borough's investment portfolio as of March 31, 2012. The report shows the type of securities owned, percentage of each type, maturity of the securities, and average yield.

Investment Portfolio					
Securities	•				
Agencies	\$	55,730,485		35.79%	
Corporate Bonds		35,423,692		22.75%	
Municipal Bonds		14,931,684		9.59%	
U.S. Treasury		14,266,175	_	9.16%	
Total Securities		120,352,036	-	77.29%	
Cash and Cash Equivalents					
Repurchase Account		22,264,113		14.30%	
Money Market Sweep		7,158,582		4.60%	
AMLIP		73,155		0.05%	
2010 Solid Waste Bonds		1,067,310		0.69%	
2011 School Bonds		4,395,334	_	2.82%	
Total Cash and Cash Equivalents		34,958,495	_	22.45%	
					Portfolio
USAD's / RIAD's				0.00500	Yield
K-Beach Subdivision		8,039		0.0052%	6.25%
Inglebrook		2,794		0.0018%	7.00%
Tote Road and Echo Lake Road		4,270		0.0027%	6.25%
Char Subdivision		9,583	1	0.0062%	6.75%
Tustamena Subdivision		22,047		0.0142%	7.75%
Westbrook Subdivision		19,674	- 4	0.0126%	9.25%
Pollard Loop		21,311		0.0137%	9.25%
Scooter Landing		12,842		0.0082%	9.25%
Moose Range Subdivision		10,916		0.0070%	10.25%
Chinula Drive		22,164		0.0142%	7.00%
Moose Range Meadows South		172,163		0.1106%	5.25%
Cardwell Subdivision		23,272		0.0149%	5.25%
Ashton Park/Burmlow Park		84,418	_	0.0542%	5.25%
Total USAD's / RIAD's		413,493	•	0.27%	6.21%
Total Investment Portfolio	\$	155,724,024	. 💻	100.00%	
Maturity					
Less than one year		60,023,724	38.54%	38.54%	0.26%
One to five years		95,286,807	61.19%	61.19%	1.38%
USAD's		413,493	0.27%	0.27%	6.21%
TOTAL	\$	155,724,024	100.00%	100.00%	0.959%

INVESTMENT PORTFOLIO March 31, 2012

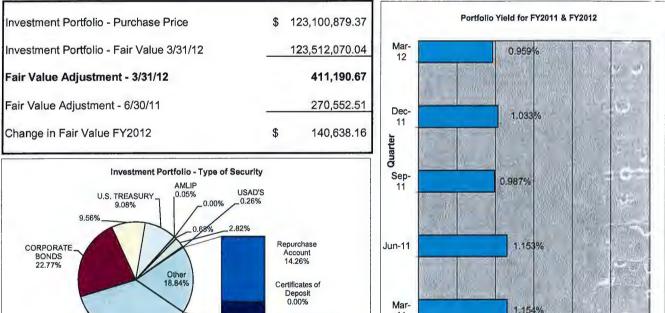
	Par Value	Purchase Price	Fair Value 3/31/12
Investments by Borough Finance Director			
CORPORATE - less than 1 year	1,000,000.00	1,055,920.00	1,000,710.00
AGENCY - less than 1 year	15,000,000.00	15,347,696.65	15,147,690.00
AGENCY - 1 to 5 years	3,000,000.00	2,999,850.00	2,998,500.00
US TREASURY - less than 1 year	5,000,000.00	5,079,750.00	5,018,920.00
US TREASURY - 1 to 5 years	0.00	0.00	0.00
Total Investment by Borough Finance Director:	24,000,000.00	24,483,216.65	24,165,820.00
Investment with External manager:			•
CORPORATE - less than 1 year	1,320,000.00	1,428,187.20	1,354,610.40
CORPORATE - 1 to 5 years	32,055,000.00	32,939,584.30	33,198,126.30
MUNICIPAL - less than 1 year	2,090,000.00	2,153,675.15	2,114,618.20
MUNICIPAL- 1 to 5 years	12,305,000.00	12,778,008.60	12,817,220.15
AGENCY - less than 1 year	.00	.00	.00
AGENCY - 1 to 5 years	36,864,904.94	37,382,938.63	37,951,440.49
US TREASURY - less than 1 year	0	0	0
US TREASURY - 1 to 5 years	9,200,000.00	9,186,425.34	9,161,391.00
MONEY MARKET less than 1 year	2,748,843.50	2,748,843.50	2,748,843.50
Total Investment with External manager:	96,583,748.44	98,617,662.72	99,346,250.04


TOTAL SECURITY INVESTMENTS & MM EXTERNAL MGR

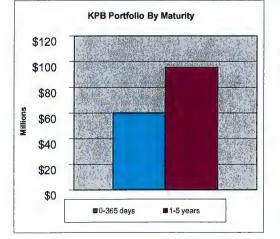
120,583,748.44

123,512,070.04

123,100,879.37

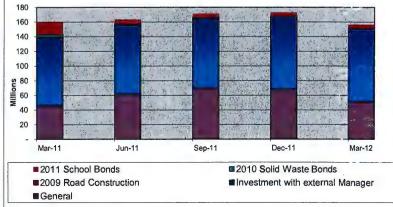






AGENCIES 35.93%





Introduced by:	
Date:	
Shortened Hearing:	
Action:	
Vote:	

KENAI PENINSULA BOROUGH ORDINANCE 2011-19-83

AN ORDINANCE APPROPRIATING \$26,145.80 FROM FUND BALANCE FOR THE PURCHASE OF SUPPLIES AND EQUIPMENT BY THE LOWELL POINT EMERGENCY SERVICE AREA

1	WHEREAS,	the Lowell Point Emergency Service Area (Service Area) ended FY2011 with an
2		available fund balance of \$26,145.80; and

- WHEREAS, on October 4, 2011, the Service Area voters voted to dissolve the Service Area
 effective July 1, 2012; and
- 5 WHEREAS, if the funds are not expended they will revert to the borough's general fund; and
- 6 WHEREAS, the Service Area board would like to appropriate the existing fund balance for the 7 purchase of supplies and equipment needed for fire and emergency services; and
- 8 WHEREAS, the Service Area board at its _____, 2012, meeting authorized the use of
 9 \$26,145.80 of fund balance in FY2012 to purchase the necessary items; and
- 10 WHEREAS, approval by the assembly is necessary to appropriate the additional funds; and
- WHEREAS, unless any purchased assets are transferred prior to June 30, 2012, it is most likely the assets would revert back to the borough and could only be used in a service area where the borough has the authorization to exercise fire and emergency services powers or be sold for market value, similar to other non-grant acquired assets owned by the Service Area;

1 NOW, THEREFORE, BE IT ORDAINED BY THE ASSEMBLY OF THE KENAI

2 **PENINSULA BOROUGH:**

3 SECTION 1. That the amount of \$26,145.80 is hereby appropriated from the Lowell Point
 4 Emergency Service Area, fund balance to the following accounts:

213.51510.00000.42310	Repair and Maintenance Supplies	\$3,378.85
213.51510.00000.42210	Operating Supplies	\$1,023.10
213.51510.00000.48740	Minor Machines and Equipment	\$1,650.00
213.51510.00000.42410	Small Tools and Equipment	\$6,265.05
213.51510.00000.42424	Safety Equipment	\$155.40
213,51510.00000.48760	Minor Firefighting Equipment	\$13,673.40

- 5 SECTION 2. That any subsequent transfer of these assets must comply with the public purpose
 doctrine as stated in Article IX, Section 6 of the Alaska Constitution and other
 applicable law.
- 8 **SECTION 3.** That this ordinance takes effect immediately upon its enactment.

9 ENACTED BY THE ASSEMBLY OF THE KENAI PENINSULA BOROUGH THIS * 10 DAY OF * 2012.

ATTEST:

Gary Knopp, Assembly President

Johni Blankenship, Borough Clerk

Yes:

No:

Absent:



KENAI PENINSULA BOROUGH

144 North Binkley Street ● Soldotna, Alaska 99669-7520 Toll-free within the Borough: 1-800-478-4441 **PHONE**: (907) 262-4441 ● **FAX**: (907) 262-1892 www.borough.kenai.ak.us

> MIKE NAVARRE BOROUGH MAYOR

MEMORANDUM

TO:Gary Knopp, Assembly President
Members, Kenai Peninsula Borough Assembly

THRU: Mike Navarre, Mayor

- **FROM:** Craig Chapman, Director of Finance *C Chapman* Sue McClure, Assembly Member
- **DATE:** April 5, 2012
- SUBJECT: Ordinance 2011-19- $\underline{83}$, appropriating \$26,145.80 in fund balance for the purchase of supplies and equipment

In the October 4, 2011, borough election the Lowell Point Emergency Service Area (Service Area) voters approved Proposition 4, abolishing the Service Area effective July 1, 2012. Assets owned by the Service Area at the time of dissolution, unless otherwise provided for, most likely will revert to the borough. Assets obtained through grants must be accounted for consistent with applicable grant requirements. Any funds not expended would be accumulated in the borough's general fund.

There are at least two relevant legal issues concerning the transfer of any assets to any entity that may wish to acquire the service area assets. Article IX, section 6 of the Alaska constitution requires that public assets only be used for public purposes. This limits the Service Area's ability to transfer the assets to either a sale at fair market value or a transfer to an entity providing public services. Additionally, the borough can only expend resources for powers it is authorized to exercise. Once the Service area is abolished the borough will no longer have the authority to provide fire and emergency services in Lowell Point. The borough would then have to utilize the assets where it has the power to do so or sell them at fair market value.

The Service Area ended fiscal year 2011 with an available fund balance of \$26,145.80. The Service Area board would like to appropriate the existing fund balance for the purchase of fire and emergency service supplies and equipment. It is recommended that any future transfer of assets to an entity that will provide public services in Lowell Point occur prior to June 30, 2012.

Shortened hearing has been requested which would allow the Service Area time to purchase and have the items on hand prior to the dissolution of the Service Area on June 30, 2012.

L	FINANCE DEPARTMENT FUNDS VERIFIED
,	Acct. No. <u>213, 27910 FB</u>
	Amount \$26, 145.80
5	By: <u>CBN</u> Date: <u>4/5/12</u>

Introduced by:	Mayor
Date:	04/17/12
Shortened Hearing:	05/01/12
Action:	
Vote:	

KENAI PENINSULA BOROUGH ORDINANCE 2011-19-84

AN ORDINANCE APPROPRIATING \$40,000 FROM THE GENERAL GOVERNMENT CAPITAL PROJECT FUND TO PROVIDE ADDITIONAL FUNDING FOR REMODELING OF THE LEGAL AND FINANCE DEPARTMENTS AND \$40,000 FOR ADA UPGRADES AT THE BOROUGH ADMINISTRATION BUILDING

- WHEREAS, \$375,000 was appropriated in FY2010 to remodel various departments at the 1 2 borough to address functionality; and 3 WHEREAS, \$241.966 was spent on remodeling the clerk's office and the risk management 4 department: and 5 WHEREAS, the cost of remodeling the legal and finance departments to address functionality 6 issues is estimated at \$186,105; and 7 WHEREAS, including a transfer of funds from a completed project of \$16,463, there is 8 currently \$149,497 available for this project; and 9 WHEREAS, the General Government Capital Project Fund has fund balance of \$40,000 that is 10 available to support this project; and 11 WHEREAS, the restrooms at the borough's administration building do not comply with ADA 12 standards; and
- WHEREAS, the administration is requesting that \$40,000 be appropriated to upgrade the
 restroom facilities near the assembly chambers; and

- WHEREAS, the General Government Capital Project Fund has fund balance of \$40,000 that is
 available to support this project; and
- WHEREAS, the ideal time for the legal and finance department remodel and ADA work on the
 restrooms near the assembly chambers is in the summer months;

5 NOW, THEREFORE, BE IT ORDAINED BY THE ASSEMBLY OF THE KENAI 6 PENINSULA BOROUGH:

SECTION 1. That \$40,000 is appropriated from the General Government Capital Project Fund, fund balance to account number 407.19010.1040A.49999 for supplemental funding for the legal and finance department remodel project.

- SECTION 2. That \$40,000 is appropriated from the General Government Capital Project Fund,
 fund balance to account number 407.19010.12ADA.49999 to bring the restrooms
 near the assembly chambers into ADA compliance.
- 13 **SECTION 3.** That this ordinance takes effect immediately upon enactment.

14 ENACTED BY THE ASSEMBLY OF THE KENAI PENINSULA BOROUGH THIS * 15 DAY OF * 2012.

Gary Knopp, Assembly President

ATTEST:

Johni Blankenship, Borough Clerk

Yes:

No:

Absent:



KENAI PENINSULA BOROUGH

144 North Binkley Street ● Soldotna, Alaska 99669-7520 Toll-free within the Borough: 1-800-478-4441 **PHONE**: (907) 262-4441 ● **FAX**: (907) 262-1892 www.borough.kenai.ak.us

MIKE NAVARRE BOROUGH MAYOR

MEMORANDUM

TO: Gary Knopp, Assembly President Members, Kenai Peninsula Borough Assembly

THRU: Mike Navarre, Mayor M^{N}

FROM: Craig Chapman, Director of Finance C Chap

DATE: April 5, 2012

SUBJECT: Ordinance 2011-19-<u>84</u>, appropriating \$40,000 from the General Government Capital Project Fund, fund balance to provide additional funding for remodeling of the legal and finance departments and \$40,000 for ADA upgrades at the borough administration building

As part of the FY2010 capital budget \$375,000 was appropriated to remodel various departments at the borough to address functionality, of which \$241,966 was spent on remodeling the clerk's office and the risk management department.

The cost of remodeling the legal and finance departments to address functionality is estimated to be \$186,105. Including a transfer of funds from a completed project of \$16,463, there is currently \$149,497 available for this project, a shortage of \$36,608. The General Government Capital Project Fund fund balance has \$40,000 that is available to support this project.

The restrooms at the borough's administration building do not comply with ADA standards. The administration is proposing that the restrooms near the assembly chambers be upgraded this summer; this will require an appropriation prior to year end. The remaining restroom upgrades would be included in the FY2013 budget. The administration is requesting that \$40,000 also be appropriated from the General Government Capital Project Fund, fund balance for this project.

Shortened hearing is being requested as this will allow the project to be completed this summer.

FINANCE DEPARTMENT FUNDS VERIFIED
Acct. No. <u>407, 27910 RB</u>
Amount <u>\$80,000,00</u>
By: <u>CIBW</u> Date: <u>4/5/12</u>



KENAI PENINSULA BOROUGH

Capital Projects Department 47140 East Poppy Lane ● Soldotna, Alaska 99669 Toll-free within the Borough: 1-800-478-4441 PHONE: (907) 262-9657 ● FAX: (907) 262-6090 www.borough.kenai.ak.us

> MIKE NAVARRE BOROUGH MAYOR

MEMORANDUM

TO: Gary Knopp, Assembly President Members, Kenai Peninsula Borough Assembly

THRU: Mike Navarre, Borough Mayor MN

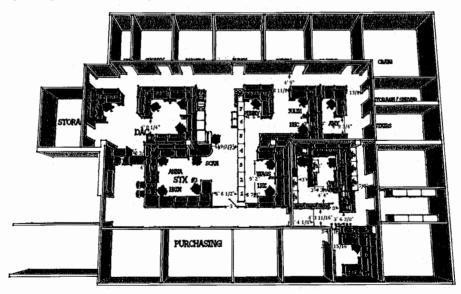
FROM: Kevin Lyon, Capital Projects Director

DATE: April 18, 2012

SUBJECT: Ordinance 2011-19-34 – Additional Information requested by Assembly

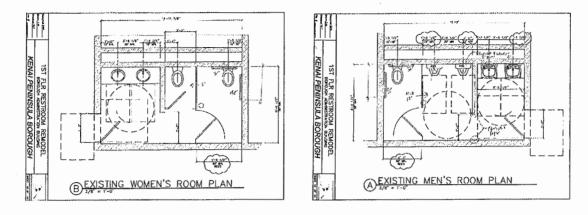
This memo is to provide additional information on the Scope of the remodel for the finance and legal department and identifies the scope of the ADA upgrades for the Borough Administration Building.

The finance and legal remodel consist of reconfiguration of the central area including wall relocations, and new: high density storage, network, electrical, new cubicles. Paint and carpet will be replaced in the entire departments. An overview of the improvements can be seen below in the attached sketch. Only the Finance and Legal Departments are impacted, as Purchasing has been recently remodeled.

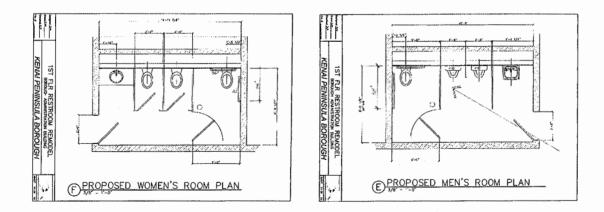


The budget consists of approximately \$80,000 in fixtures and furnishings, \$22,000 in high density storage and the remainder in building construction.

The proposed ADA upgrades begin to address the 2010 ADA Standards that took effect March 15, 2012. The Standards require that if existing spaces are altered, the accessible route to and including the restrooms, telephones and drinking fountains for areas containing a primary function to be altered for use by individuals with disabilities or at least 20% of the project must be allocated to meeting these standards. Below are existing conditions.



In the past some alterations were made to the Public Restrooms for the Assembly Chambers, these alterations never met the 1991 ADA requirements and therefore do not meet exemption clause of the 2010 ADA Standard. To meet the standards these rooms will require substantial modification including relocation of in wall piping (block wall) to achieve required clearances. Due to the destructive nature of the required remodel, the budget includes new finishes and partitions. Below are sketches of the proposed modifications.



Introduced by: Murphy Date: 03/13/12 04/03/12, 04/17/12 & 05/01/12 Hearings: Postponed as Amended Action: Until 04/17/12 Date: 04/17/12 Action: Postponed Until 05/01/12 Date: 05/01/12 Action: Vote:

KENAI PENINSULA BOROUGH ORDINANCE 2012-07

AN ORDINANCE AMENDING KPB TITLES 2—ADMINISTRATION, 4—ELECTIONS AND 16—SERVICE AREAS TO PROVIDE THAT ALL KENAI PENINSULA BOROUGH SERVICE AREA BOARDS ARE APPOINTED INSTEAD OF ELECTED

1	WHEREAS,	the Kenai Peninsula Borough currently has 14 service area boards of which 13 are
2		elected and one, the road service area board, is appointed; and
3	WHEREAS,	the Kenai Peninsula Borough is one of the few, if not the only borough in the
4		State of Alaska with elected service area boards; and
5	WHEREAS,	historically there have been numerous vacant seats for service area boards as well
6		as seats where only one person has filed to run; and
7	WHEREAS,	appointed boards may increase public interest in service on a board as potential
8		board members would not have to run or otherwise comply with the election
9		process requirements; and
10	WHEREAS,	changing from elected service area boards to appointed boards will significantly
11		reduce the time and expense involved in borough elections; and
12	WHEREAS,	the Clerk's Office has indicated that thousands of dollars would be saved by
13		eliminating these seats from the election process as this would reduce printing

- costs and time required of election judges and the Clerk's Office in reviewing and
 verifying election ballots; and
- WHEREAS, providing for an appointed board may alleviate voter confusion by reducing the
 content of the voter pamphlet and the number of ballots as many service areas
 bifurcate precincts requiring more than one ballot for each precinct; and
- 6 WHEREAS, the appointment process is likewise a public process in which the mayor would
 7 appoint interested applicants and the assembly would confirm the appointment to
 8 service area boards; and
- 9 WHEREAS, appointed boards have functioned well for the road service area and throughout
 10 other service areas in the state;

11 NOW, THEREFORE, BE IT ORDAINED BY THE ASSEMBLY OF THE KENAI 12 PENINSULA BOROUGH:

- 13 SECTION 1. KPB 2.58.010(C) is amended as follows:
- 14 **2.58.010. Definitions.**

. . .

15 ...

- 16C. 1. "Service area board members" means those persons[, WHETHER ELECTED17OR APPOINTED,] who serve upon boards of the various service areas as may18from time to time be established within the borough.
- 192. "Service area officers or employees" means an officer or employee of the20service area involved in the contractual relationship, but does not include21officers or employees of service areas other than the one with which a22contractual relationship is sought or entered.

1	SECTION 2.	KPB 2.58.035(B) is amended as follows:
2		2.58.035. Contracts or sales not constituting substantial interest.
3		
4		B. A contract in which the person has an interest if such contract was entered into
5		prior to the time he/she was [ELECTED OR] appointed as such service area
6		board member, service area officer or employee, but this exception shall in no
7		event authorize a renewal of any such contract;
8		
9	SECTION 3.	KPB 4.10.070 is amended as follows:
10		4.10.070. Votes required for election to office.
11		A. Election to the office of borough mayor is by a majority of the votes cast. If
12		no candidate for the office of borough mayor receives a majority of the votes
13		cast for that office, a runoff election will be held between the 2 candidates
14		receiving the highest number of votes.
15		B. The candidate for an assembly or school board seat receiving the greatest
16		number of votes is elected.
17		[C. THE CANDIDATE FOR AN ELECTED SERVICE AREA BOARD SEAT RECEIVING THE
18		GREATEST NUMBER OF VOTES CAST FOR THAT SEAT IS ELECTED.]
19	SECTION 4.	KPB 4.30.010 is amended as follows:

1 2 3 4 5	Α.	A candidate for borough mayor must be a qualified voter of the State of Alaska and a resident of the Kenai Peninsula Borough for 180 days immediately preceding filing for office. A person who has served as mayor for two consecutive full terms may not be reelected to that office until 180 days has intervened.
6	B.	A candidate for borough assembly must be a qualified voter of the State of
7		Alaska and a resident of the district from which the candidate seeks election
8		for at least 180 days immediately preceding filing for office.
9	C.	A candidate for school board must be a qualified voter of the State of Alaska
10		and a resident of the district from which the candidate seeks election for 180
11		days immediately preceding filing for office.
12	[D.	A CANDIDATE FOR A SERVICE AREA BOARD MUST BE A QUALIFIED VOTER OF THE
13		STATE OF ALASKA AND A RESIDENT OF THE SERVICE AREA FOR AT LEAST 180
14		DAYS IMMEDIATELY PRECEDING FILING FOR OFFICE.]
15	SECTION 5. KP	B 4.30.020(D) is amended as follows:
16	4.3	0.020. Declaration of candidacy.
17		
18	D.	Filing for elective offices of mayor, assembly, and school board [AND SERVICE
19		AREA BOARDS] shall be made by filing a declaration of candidacy with the
20		borough clerk from August 1st through August 15th, 4:30 p.m. Should August
21		15 be a Saturday or Sunday, then candidates shall have until noon on the first
22		Monday following to file their declaration.
23		

1 **SECTION 6.** KPB 4.30.030(A) is amended as follows:

2

4.30.030. Public official financial disclosure statements.

- A. Candidates for elective borough office and declared write-in candidates shall file a public official financial disclosure statement with the borough clerk as required by the provisions of AS 39.50 at the time of filing a declaration of candidacy. The name of the candidate shall be placed on the ballot by the borough clerk only after the candidate has complied with this requirement. [THIS SUBSECTION DOES NOT APPLY TO CANDIDATES FOR SERVICE AREA BOARDS.]
- 10

11 SECTION 7. KPB 16.04.060 is amended as follows:

. . .

12

16.04.060. Election to establish governmental powers required when.

13 If the borough assembly shall by ordinance establish a service area, the proposition whether or not to exercise the particular governmental power for 14 15 which the service area has been established shall be placed on the ballot at the 16 next general or a special election of the borough; except, however, an area that 17 has once been considered and rejected by the eligible voters at either a special or 18 general election shall thereafter be placed before the voters only at a subsequent 19 general election. [IF THE ORDINANCE ESTABLISHING THE SERVICE AREA HAS 20 PROVIDED FOR ELECTED BOARDS TO SUPERVISE THE FURNISHING OF SPECIAL 21 SERVICES IN THE SERVICE AREA, THEN THE CANDIDATES FOR ELECTION TO SUCH 22 BOARD SHALL BE PLACED ON THE BALLOT AT THE SAME ELECTION FOR ELECTION BY 23 THE QUALIFIED VOTERS RESIDING WITHIN THE SERVICE AREA.]

24 SECTION 8. KPB 16.04.065 is amended as follows:

1 **16.04.065.** [ELECTION] <u>Appointment</u> of board members.

2 Vacancies for service area boards [REQUIRING ELECTED BOARDS] shall be filled by 3 [THE CANDIDATE] applicants appointed by the mayor and confirmed by the 4 assembly. Prior to appointing an applicant the mayor shall solicit applicant 5 recommendations from the service area board. [RECEIVING THE HIGHEST NUMBER OF THE VOTES CAST FOR THAT SEAT]. IN THE EVENT THAT NO CANDIDATE FILES FOR 6 7 ELECTION TO A SEAT WHICH IS TO BE FILLED AT SAID ELECTION, THEN NO ELECTION 8 SHALL BE CONDUCTED FOR THAT PARTICULAR SEAT, AND THE SEAT SHALL BE 9 FILLED BY A MAJORITY VOTE OF THE REMAINING BOARD FOLLOWING 10 CERTIFICATION OF THE ELECTION.]

11 SECTION 9. KPB 16.04.080 is amended as follows:

1216.04.080. Administrative employees—Appointment, qualifications, and13removal.

14 A. Service area directors. Except as may otherwise be provided for a specific service area, the director of a service area as determined necessary by the 15 assembly and as defined by KPB 3.04.070 shall be appointed by the mayor 16 17 from a list of recommended names from the service area board. [EXCEPT FOR THE ROAD S]Service area directors shall serve at the pleasure of the mayor. 18 19 The service area board may independently make a recommendation to the mayor regarding the suspension or discharge of the service area director, 20 21 however such suspension or discharge remains within the sole authority of the 22 mayor.[, WHOSE BOARD CONSISTS OF APPOINTED MEMBERS, AND AS OTHERWISE 23 PROVIDED BELOW, ALL OTHER SERVICE AREA DIRECTORS MAY BE REMOVED BY 24 THE MAYOR WITH A CONCURRENT RECOMMENDATION FROM THE APPLICABLE 25 BOARD. SUCH ACTION BY THE SERVICE AREA BOARD SHALL REQUIRE A 26 MAJORITY VOTE OF THE BOARD MEMBERSHIP. IN THE EVENT THAT THE SERVICE 27 AREA BOARD AND THE MAYOR ARE UNABLE TO AGREE WITHIN 30 DAYS OF THE

1 DATE THE ACTION IS RECOMMENDED, THEN THE MAYOR AND THE SERVICE AREA 2 BOARD SHALL COMMUNICATE TO ATTEMPT TO RESOLVE THE IMPASSE. SUCH 3 COMMUNICATION SHALL OCCUR NO MORE THAN 60 DAYS AFTER THE DATE OF 4 THE INITIAL RECOMMENDATION FOR REMOVAL. FOLLOWING SUCH 5 COMMUNICATION, THE MAYOR SHALL HAVE THE FINAL AUTHORITY TO 6 DETERMINE WHETHER OR NOT TO REMOVE THE DIRECTOR.]

- 7 B. Other administrative employees. Other administrative employees serve at the pleasure of the mayor who may suspend or discharge such employees in his or 8 9 her sole discretion. The service area board may independently make a 10 recommendation to the mayor regarding the suspension or discharge of other 11 administrative employees; however, such suspension or discharge remains 12 within the sole discretion of the mayor.
- 13 SECTION 10. The following sections of KPB Chapter 16.08 Central Kenai Peninsula 14 Hospital Service Area are amended as follows:
- 15

16 16.08.020. Board—Established—[NOMINATION AND ELECTION] 17 Appointment.

. . .

. . .

18 There is established a board of directors for the Central Kenai Peninsula 19 Hospital Service Area composed of 7 members who shall be appointed by the 20 borough mayor and confirmed by the borough assembly. Prior to appointing an 21 applicant the mayor shall solicit applicant recommendations from the service 22 area board. [NOMINATED AND ELECTED BY THE QUALIFIED VOTERS OF THE 23 SERVICE AREA AS PROVIDED IN THE BOROUGH ELECTIONS CODE AND KPB 24 16.04.065.] 25

26

16.08.040. Board—Election of officers.

At the first regular meeting following the certification of the <u>regular borough</u> election by the assembly, and annually thereafter, the board shall elect by majority vote of the members and from the members a chairman who shall hold office until a successor is elected.

16.08.050. Board—Qualifications and terms of office.

1

2

3

4

- 6 A. Membership. Members shall be qualified voters of the borough who are 7 residents of the service area. [MEMBERS SHALL BE ELECTED TO SEAT A FOR A 8 TERM OF 1 YEAR, AND SEATS B THROUGH G FOR A TERM OF 3 YEARS, EXCEPT 9 THAT THE FIRST BOARD SHALL CONTAIN MEMBERS ELECTED TO SEATS B AND C 10 FOR INITIAL TERMS OF 1 YEAR AND TO SEATS D AND E FOR INITIAL TERMS OF 2 11 YEARS IN ORDER TO PROVIDE FOR STAGGERED TERMS.] Board of directors members shall be appointed for a term of three years and shall serve 12 13 thereafter until a successor has been appointed, qualified and sworn to 14 assume the duties of office. Applicants shall file for appointment to Seats A 15 through G for staggered terms of three years.
- 16B. Membership criteria. The following criteria shall be considered when17appointing board members.
- 18 <u>1. Familiarity with the provision of medical care within the service area.</u>
- 19 <u>2. Financial and budgetary management capabilities.</u>
- 20 **16.08.060. Board—Vacancies—Created when.**
- Vacancies on the board are created under the following conditions and upon
 declaration of vacancy by the board:

1	A. If no applicant [CANDIDATE] files for appointment [ELECTION] to a seat
2	which is to be filled [AT SAID ELECTION] or if a successful applicant
3	[CANDIDATE] fails to qualify or take office within 30 days after his or her
4	appointment [ELECTION];
5	B. If a member is physically absent from the service area for a 90-day period,
6	unless excused by the board;
7	C. If a member resigns and his or her resignation is accepted;
8	D. If a member is physically or mentally unable to perform the duties of office;
9	E. If a member is removed from office;
10	F. If a member misses 3 consecutive regular meetings unless excused; or
11	G. If a member is convicted of a felony or of an offense involving a violation of
12	his or her oath of office.
13	16.08.070. Board—Vacancies—Filling.
14	Vacancies on the board shall be filled by appointment by the mayor and
15	confirmation by the assembly. [MAJORITY VOTE OF THE REMAINING BOARD UNTIL
16	THE NEXT REGULAR ELECTION OF THE BOROUGH AT WHICH TIME A NEW MEMBER
17	SHALL BE ELECTED] The appointment shall be to fill the unexpired term or for a
18	full term if no unexpired term remains. The clerk shall provide at least twenty-
19	one days' advance public notice before [FILLING] the vacancy is filled. Public
20	notice may be provided by publication through print or broadcast media, posting
21	at the primary service area office or at the borough administration building, and
22	such other publication as [THE SERVICE AREA BOARD] deemed[s] appropriate.

- SECTION 11. The following sections of KPB Chapter 16.12 Nikiski Fire Service Area are
 amended as follows:
- 3

. . .

. . .

4 16.12.020. Board—Established—<u>Appointment</u> [ELECTION].

5 There is established a board of directors for the Nikiski Fire Service Area 6 composed of seven (7) members who shall be <u>appointed by the borough mayor</u> 7 and confirmed by the borough assembly. Prior to appointing an applicant the 8 mayor shall solicit applicant recommendations from the service area board. 9 [ELECTED BY THE QUALIFIED VOTERS OF THE SERVICE AREA AS DESIGNATED IN 10 THE BOROUGH ELECTIONS CODE.]

11

- 12 **16.12.040. Board—Election of chair and officers.**
- At the first regular meeting following certification of the <u>regular borough</u> election by the assembly, and annually thereafter, the board shall elect by majority vote of the board members and from the board members a chair and such other officers as the board shall determine to be desirable who shall hold office until successors are elected.

18 **16.12.050. Board—Qualifications and terms of office.**

19A. Members of the board of directors shall be qualified voters of the borough20who are residents of the service area. Board of directors members shall be21appointed for a term of three years and shall serve thereafter until a22successor has been appointed, qualified and sworn to assume the duties of23office. Applicants shall file for appointment to Seats A through G for24staggered terms of three years. [CANDIDATES SHALL FILE FOR ELECTION TO25SEATS A THROUGH G FOR STAGGERED TERMS OF THREE YEARS.]

1	B. Membership criteria. The following criteria shall be considered when
2	appointing board members.
3	1. Familiarity with the provision of fire and emergency services.
4	2. Financial and budgetary management capabilities.
5	16.12.060. Board—Vacancies—Created when.
6	Vacancies on the board are created under the following conditions and upon
7	declaration of vacancy by the board:
0	
8 9	A. If no <u>applicant</u> [CANDIDATE] files for <u>appointment</u> [ELECTION] to a seat
9 10	which is to be filled [AT SAID ELECTION], or if a successful <u>applicant</u> [CANDIDATE] fails to qualify or take office within 30 days after his/her
10	[ELECTION OR] appointment;
12	B. If a member is physically absent from the service area for a 90-day period,
13	unless excused by the board;
14	C. If a member resigns and his/her resignation is accepted;
15	D. If a member is physically or mentally unable to perform the duties of his/her
16	office;
17	E. If a member is removed from office;
18	F. If a member misses 3 consecutive regular meetings unless excused; or
19	G. If a member is convicted of a felony or of an offense involving a violation of
20	his/her oath of office.

1 16.12.070. Board vacancies—Filling.

2		Vacancies on the board shall be filled by appointment by the mayor and
3		confirmation by the assembly [MAJORITY VOTE OF THE REMAINING BOARD UNTIL
4		THE NEXT REGULAR ELECTION OF THE BOROUGH AT WHICH TIME A NEW MEMBER
5		SHALL BE ELECTED]. The appointment shall be to fill the unexpired term or for a
6		3-year term if no unexpired term remains. The clerk shall provide at least
7		twenty-one days' advance public notice before [FILLING] the vacancy is filled.
8		Public notice may be provided by publication through print or broadcast media,
9		posting at the primary service area office or at the borough administration
10		building, and such other publication as [THE SERVICE AREA BOARD] deemed[S]
11		appropriate.
12		
13	SECTION 12.	The following sections of KPB Chapter 16.16 North Peninsula Recreation
14		Service Area are amended as follows:
15		•••
15 16		
		16.16.020. Board—Established—[NOMINATION AND ELECTION]
16		
16 17		16.16.020. Board—Established—[NOMINATION AND ELECTION]
16 17		16.16.020. Board—Established—[NOMINATION AND ELECTION]
16 17 18		16.16.020. Board—Established—[NOMINATION AND ELECTION] appointment of members.
16 17 18 19		16.16.020. Board—Established—[NOMINATION AND ELECTION] appointment of members. There is established a board of directors for the North Peninsula Recreation
16 17 18 19 20		16.16.020.Board—Established—[NOMINATIONANDELECTION]appointment of members.Image: Composed of directors for the North Peninsula RecreationImage: Composed of 5 members who shall be appointed by the borough
16 17 18 19 20 21		16.16.020. Board—Established—[NOMINATION AND ELECTION] appointment of members. There is established a board of directors for the North Peninsula Recreation Service Area composed of 5 members who shall be appointed by the borough mayor and confirmed by the borough assembly. Prior to appointing an applicant
 16 17 18 19 20 21 22 		16.16.020. Board—Established—[NOMINATION AND ELECTION] appointment of members. Image: Composed of directors for the North Peninsula Recreation Service Area composed of 5 members who shall be appointed by the borough mayor and confirmed by the borough assembly. Prior to appointing an applicant the mayor shall solicit applicant recommendations from the service area board.
 16 17 18 19 20 21 22 23 		16.16.020.Board—Established—[NOMINATIONANDELECTION]appointment of members.ANDELECTION]There is established a board of directors for the North Peninsula RecreationService Area composed of 5 members who shall be appointed by the boroughmayor and confirmed by the borough assembly. Prior to appointing an applicantthe mayor shall solicit applicant recommendations from the service area board.[NOMINATED AND ELECTED BY THE QUALIFIED VOTERS OF THE SERVICE AREA AS
 16 17 18 19 20 21 22 23 24 		16.16.020. Board—Established—[NOMINATION AND ELECTION] appointment of members. Image: Composed of directors for the North Peninsula Recreation Service Area composed of 5 members who shall be appointed by the borough Image: Composed of 5 members who shall be appointed by the borough Mayor and confirmed by the borough assembly. Prior to appointing an applicant Image: Composed of 5 members of the service area board. Index of the mayor shall solicit applicant recommendations from the service area board. Image: Composed of 5 members of the service area board. Inominated AND ELECTED BY THE QUALIFIED VOTERS OF THE SERVICE AREA AS Image: Composed of 5 members of the service area board. Inominated AND ELECTED BY THE QUALIFIED VOTERS OF THE SERVICE AREA AS Image: Composed of 5 members of the service area board. Inominated AND ELECTED BY THE QUALIFIED VOTERS OF THE SERVICE AREA AS Image: Composed of 5 members of the service area board. Inominated In Sections 4.08.020 (D) AND 16.04.065 of this code.] Image: Composed of 5 members of the service area board. Inominated In Sections 4.08.020 (D) AND 16.04.065 of this code.] Image: Composed of 5 members of the service area board.
 16 17 18 19 20 21 22 23 24 25 		16.16.020.Board—Established—[NOMINATIONANDELECTION]appointment of members.ANDELECTION]There is established a board of directors for the North Peninsula RecreationService Area composed of 5 members who shall be appointed by the boroughmayor and confirmed by the borough assembly. Prior to appointing an applicantthe mayor shall solicit applicant recommendations from the service area board.[NOMINATED AND ELECTED BY THE QUALIFIED VOTERS OF THE SERVICE AREA ASPROVIDED IN SECTIONS 4.08.020 (D) AND 16.04.065 OF THIS CODE.]Boardmembers shall be appointed based on their familiarity with the functions of the

1 **16.16.040. Board—Election of officers.**

At the first regular meeting following certification of the <u>regular borough</u> election by the assembly, and annually thereafter, the board shall elect by majority vote of the board members and from the board members a chairman, and such other officers as the board shall determine to be desirable who shall hold office until successors are elected.

16.16.050. Board—Term of office.

A member of the board of directors shall be <u>appointed [ELECTED]</u> for a term of 3 years and shall serve thereafter until his successor has been <u>appointed</u> [ELECTED], qualified, and sworn to assume the duties of the office. <u>Applicants</u> shall file for appointment to Seats A through E for staggered terms of three years. [, EXCEPT THAT THE FIRST BOARD SHALL CONTAIN MEMBERS ELECTED FOR LESSER PERIODS AS DESIGNATED IN THE DOCUMENTS SETTING UP THE ELECTION TO PROVIDE FOR STAGGERED TERMS.]

15 16.16.060. Board —Vacancies—Cr	reated when.
--	--------------

16	Vacancies on the board are created under the following conditions and upon
17	declaration of vacancy by the board [IF A MEMBER]:

- 18A.If no applicant files for appointment to a seat which is to be filled or if a19successful applicant fails to qualify or take office within 30 days after his20or her appointment; [FAILS TO QUALIFY OR TAKE OFFICE WITHIN 30 DAYS21AFTER HIS ELECTION OR APPOINTMENT;]
- B. <u>If a member</u> [I]is physically absent from the service area for a 90-day
 period, unless excused by the board;
- 24

2

3

4

5

6

7

C. If a member [R]resigns and his resignation is accepted;

1		D. If a member [I]is physically or mentally unable to perform the duties of his
2		office;
3		E. If a member [I] is removed from office;
4		F. If a member [M]misses 3 consecutive regular meetings unless excused;
5		G. If a member [I]is convicted of a felony or of an offense involving a
6		violation of his oath of office.
7		16.16.070. Board—Vacancies—Filling.
8		Vacancies on the board shall be filled by appointment by the mayor and
9		confirmation by the assembly. [MAJORITY VOTE OF THE REMAINING BOARD
10		UNTIL THE NEXT REGULAR ELECTION OF THE BOROUGH AT WHICH TIME A NEW
11		MEMBER SHALL BE ELECTED]. The appointment shall be to fill the unexpired
12		term or for a 3-year term if no unexpired term remains. The clerk shall provide
13		at least twenty-one days' advance public notice before [FILLING] the vacancy \underline{is}
14		filled. Public notice may be provided by publication through print or broadcast
15		media, posting at the primary service area office or at the borough
16		administration building, and such other publication as [THE SERVICE AREA
17		BOARD] deemed[s] appropriate.
18		
19	SECTION 13.	The following sections of KPB Chapter 16.20 Kachemak Emergency Service
20		Area are amended as follows:
21		•••
22		16.20.030. Board of directors.

There is established a board of directors for oversight of the operations of the 1 2 Kachemak Emergency Service Area composed of five members who, EXCEPT 3 AS PROVIDED BELOW,] shall be appointed by the borough mayor and confirmed 4 by the borough assembly. Prior to appointing an applicant the mayor shall 5 solicit applicant recommendations from the service area board. [ELECTED BY 6 THE QUALIFIED VOTERS OF THE SERVICE AREA IN THE MANNER PROVIDED IN THE 7 BOROUGH ELECTION CODE AND KPB 16.04.065 AS NOW ENACTED OR MAY BE 8 HEREINAFTER AMENDED. NOTWITHSTANDING THE PROVISIONS OF KPB 9 16.04.060, the first board shall be appointed by the mayor and 10 CONFIRMED BY THE ASSEMBLY FOR ONE YEAR TERMS.]

11

12

16.20.050. Board—Election of officers.

. . .

At the first regular meeting following certification of the <u>regular borough</u> election by the assembly, and annually thereafter, the board shall elect by majority vote of the board members, and from the board members, a chairman and such other officers as the board shall determine to be desirable who shall hold office until successors are elected.

18 16.20.060. Board—Terms of office.

19 Each member of the board of directors shall be appointed [ELECTED] for a term 20 of three years and shall serve thereafter until his or her successor has been 21 appointed [ELECTED], qualified and sworn to assume the duties of the office [, 22 EXCEPT THAT THE FIRST ELECTED BOARD SHALL CONTAIN MEMBERS ELECTED FOR 23 LESSER PERIODS AS DESIGNATED IN THE DOCUMENTS SETTING UP THE ELECTION 24 TO PROVIDE FOR STAGGERED TERMS.] Applicants shall file for appointment to 25 Seats A through E for staggered terms of three years. Board members shall be 26 appointed based on their familiarity with the functions of the service area and 27 financial and budgetary management capabilities.

1	16.20.070. Board—Vacancies—Created when.
2	Vacancies on the board are created under the following conditions and upon
3	declaration of vacancy by the board [IF A MEMBER]:
4	A. If no applicant files for appointment to a seat which is to be filled or if a
5	successful applicant fails to qualify or take office within 30 days after his or
6	her appointment; [FAILS TO QUALIFY OR TAKE OFFICE WITHIN 30 DAYS AFTER
7	HIS OR HER ELECTION OR APPOINTMENT;]
8	B. If a member [I]is physically absent from the service area for a 90-day
9	period, unless excused by the board;
10	C. If a member [C]changes his or her residency for a period longer than 60 days
11	to a location outside of the jurisdiction from which the board is appointed
12	[ELECTED];
13	D. If a member [R]resigns and his or her resignation is accepted;
14	E. If a member [I]is physically or mentally unable to perform the duties of his
15	or her office;
16	F. If a member [M]misses three consecutive regular meetings unless excused;
17	or
18	G. If a member [I] is convicted of a felony or of an offense involving a violation
19	of his or her oath of office.
20	16.20.080. Board—Vacancies—Filling.

1		Vacancies on the board shall be filled by appointment by the mayor and
2		confirmation by the assembly [MAJORITY VOTE OF THE REMAINING BOARD UNTIL
3		THE NEXT REGULAR ELECTION OF THE BOROUGH AT WHICH TIME A NEW MEMBER
4		SHALL BE ELECTED]. The appointment shall be to fill the unexpired term or for a
5		3-year term if no unexpired term remains. The clerk shall provide at least
6		twenty-one days' advance public notice before [FILLING] the vacancy is filled.
7		Public notice may be provided by publication through print or broadcast media,
8		posting at the primary service area office or at the borough administration
9		building, and such other publication as [THE SERVICE AREA BOARD] deemed[S]
10		appropriate.
11		
12	SECTION 14.	The following sections of KPB Chapter 16.24 South Kenai Hospital Service
13		Area are amended as follows:
14		
15		16.24.020. Board—Established— <u>Appointment</u> [NOMINATION AND
16		ELECTION].
17		
18		There is established a board of directors for the South Kenai Peninsula hospital
19		service area composed of 9 members who shall be appointed by the borough
20		mayor and confirmed by the borough assembly. Prior to appointing an applicant
21		the mayor shall solicit applicant recommendations from the service area board.
22		[NOMINATED AND ELECTED BY THE QUALIFIED VOTERS OF THE SERVICE AREA AS
23		provided in Sections $4.08.020(D)$ and $16.04.065$ of this code.]
24		
25		16.24.040. Board—Election of officers.

1 At the first regular meeting following certification of the <u>regular borough</u> 2 election by the assembly, and annually thereafter, the board shall elect by 3 majority vote of the members and from the members a chairman who shall hold 4 office until a successor is elected.

16.24.050. Board—Qualifications and terms of office.

- 6 A. Members shall be qualified voters of the borough who are residents of the 7 service area. Board of directors members shall be appointed for a term of 8 three years and shall serve thereafter until a successor has been appointed, 9 qualified and sworn to assume the duties of office. Applicants shall file for 10 appointment to Seats A through I for staggered terms of three years. 11 [MEMBERS SHALL BE ELECTED TO SEATS A THROUGH I FOR A TERM OF 3 12 YEARS, EXCEPT THAT THE FIRST BOARD SHALL CONTAIN MEMBERS ELECTED 13 TO SEATS G, H, AND I FOR INITIAL TERMS OF 1 YEAR AND TO SEATS D, E, AND 14 F FOR INITIAL TERMS OF 2 YEARS IN ORDER TO PROVIDE FOR STAGGERED 15 TERMS.]
- 16B. Membership criteria. The following criteria shall be considered when17appointing board members.
- 18 <u>1. Familiarity with the provision of medical care within the service area.</u>
- 19 <u>2. Financial and budgetary management capabilities.</u>
- 20 16.24.060. Board—Vacancies—Created when.
- Vacancies on the board are created under the following conditions and upon
 declaration of vacancy by the board:

1	A. If no applicant [CANDIDATE] files for appointment [ELECTION] to a seat
2	which is to be filled [AT SAID ELECTION] or if a successful applicant
3	[CANDIDATE] fails to qualify or take office within 30 days after his
4	[ELECTION OR] appointment;
5	B. If a member is physically absent from the service area for a 90-day period,
6	unless excused by the board;
7	C. If a member resigns and his resignation is accepted;
8	D. If a member is physically or mentally unable to perform the duties of his
9	office;
10	E. If a member is removed from office;
11	F. If a member misses 3 consecutive regular meetings unless excused; or
12	G. If a member is convicted of a felony or of an offense involving a violation of
13	his oath of office.
14	16.24.070. Board—Vacancies—Filling.
15	Vacancies on the board shall be filled by appointment by the mayor and
16	confirmation by the assembly. [MAJORITY VOTE OF THE REMAINING BOARD
17	UNTIL THE NEXT REGULAR ELECTION OF THE BOROUGH AT WHICH TIME A NEW
18	MEMBER SHALL BE ELECTED]. The appointment shall be to fill the unexpired
19	term or for a 3-year term if no unexpired term remains. The clerk shall provide
20	at least twenty-one days' advance public notice before [FILLING] the vacancy is
21	filled. Public notice may be provided by publication through print or broadcast
22	media, posting at the primary service area office or at the borough
23	administration building, and such other publication as [THE SERVICE AREA
24	BOARD] deemed[S] appropriate.

2 SECTION 15. The following sections of KPB Chapter 16.28 Bear Creek Fire Service Area 3 are amended as follows: 4 . . . 5 16.28.020. Board—Established—Appointment [NOMINATION AND 6 **ELECTION**] of members. There is established a board of directors for the Bear Creek Fire Service Area 7 8 composed of 5 members who shall be appointed by the borough mayor and 9 confirmed by the borough assembly. Prior to appointing an applicant the mayor 10 shall solict applicant recommendations from the service area board. 11 NOMINATED AND ELECTED BY THE QUALIFIED VOTERS OF THE SERVICE AREA AS 12 PROVIDED IN SECTIONS 4.08.020(D) AND 16.04.065 OF THIS CODE.] 13 . . . 14 16.28.040. Board—Election of officers. 15 At the first regular meeting following certification of the regular borough 16 election by the assembly, and annually thereafter, the board shall elect by 17 majority vote of the board members and from the board members a chairman 18 and such other officers as the board shall determine to be desirable who shall 19 hold office until successors are elected. 20 16.28.050. Board—Terms of office. 21 A member of the board of directors shall be appointed [ELECTED] for a term of 3 22 years and shall serve thereafter until his successor has been appointed

1

. . .

23[ELECTED], qualified, and sworn to assume the duties of the office[, EXCEPT24THAT THE FIRST BOARD SHALL CONTAIN MEMBERS ELECTED FOR LESSER PERIODS

1	AS DESIGNATED IN THE DOCUMENTS SETTING UP THE ELECTION TO PROVIDE FOR
2	STAGGERED TERMS]. Applicants shall file for appointment to Seats A through E
-	for staggered terms of three years. Board members shall be appointed based on
4	their familiarity with the functions of the service area and financial and
5	budgetary management capabilities.
5	budgetary management eapaonnies.
6	16.28.060. Board—Vacancies—Created when.
7	Vacancies on the board are created under the following conditions and upon
8	declaration of vacancy by the board [IF A MEMBER]:
9	A. If no applicant files for appointment to a seat which is to be filled or if a
10	successful applicant fails to qualify or take office within 30 days after his or
11	her appointment; [FAILS TO QUALIFY OR TAKE OFFICE WITHIN 30 DAYS AFTER
12	HIS ELECTION OR APPOINTMENT;]
13	B. If a member [I]is physically absent from the service area for a 90 day period,
14	unless excused by the board;
15	C. If a member [R]resigns and his resignation is accepted;
16	D. If a member [I] is physically or mentally unable to perform the duties of his
17	office;
18	E. If a member [I]is removed from office;
19	F. If a member [M]misses 3 consecutive regular meetings unless excused; or
20	G. If a member [I] is convicted of a felony or of an offense involving a violation
21	of his oath of office.

16.28.070. Board-Vacancies-Filling.

2	Vacancies on the board shall be filled by appointment by the mayor and
3	confirmation by the assembly. [MAJORITY VOTE OF THE REMAINING BOARD
4	UNTIL THE NEXT REGULAR ELECTION OF THE BOROUGH AT WHICH TIME A NEW
5	MEMBER SHALL BE ELECTED]. The appointment shall be to fill the unexpired
6	term or for a 3-year term if no unexpired term remains. The clerk shall provide
7	at least twenty-one days' advance public notice before [FILLING] the vacancy is
8	filled. Public notice may be provided by publication through print or broadcast
9	media, posting at the primary service area office or at the borough
10	administration building, and such other publication as [THE SERVICE AREA
11	BOARD] deem <u>ed[</u> s] appropriate.
12	•••

- SECTION 16. The following sections of KPB Chapter 16.30 Central Emergency Service 13 14 Area are amended as follows:
- 15

1

16 16.30.030. Joint operations board.

. . .

. . .

17 There is established a joint operations board of directors for oversight of the 18 joint operations of the Central Emergency Service Area with the Central 19 Peninsula Emergency Medical Service Area, to be composed of five members 20 who shall be appointed by the borough mayor and confirmed by the borough 21 assembly. Prior to appointing an applicant the mayor shall solicit applicant 22 recommendations from the service area board. [NOMINATED AND ELECTED BY 23 THE QUALIFIED VOTERS RESIDING WITHIN THE TWO SERVICE AREAS AS PROVIDED 24 IN SECS. 4.10.020(C) AND 16.04.065 OF THIS CODE.] 25

Ordinance 2012-07 New Text Underlined; [DELETED TEXT BRACKETED] Kenai Peninsula Borough, Alaska Page 22 of 36

1 16.30.050. Board—Election of officers.

2

3

4

5

6

At the first regular meeting following certification of the <u>regular borough</u> election by the Assembly, and annually thereafter, the board shall elect by majority vote of the board members and from the board members a chairman and such other officers as the board shall determine to be desirable who shall hold office until successors are elected.

7 16.30.060. Board—Terms of office.

8 A member of the board of directors shall be appointed [ELECTED] for a term of 9 three years and shall serve thereafter until his successor has been appointed 10 [ELECTED], gualified and sworn to assume the duties of the office[, EXCEPT THAT 11 THE FIRST BOARD SHALL CONTAIN MEMBERS ELECTED FOR LESSER PERIODS AS 12 DESIGNATED IN THE DOCUMENTS SETTING UP THE ELECTION TO PROVIDE FOR 13 STAGGERED TERMS]. Applicants shall file for appointment to Seats A through E 14 for staggered terms of three years. Board members shall be appointed based on their familiarity with the functions of the service area and financial and 15 16 budgetary management capabilities.

- 17 **16.30.070. Board—Vacancies—Created when.**
- 18Vacancies on the board are created <u>under the following conditions and upon</u>19declaration of vacancy by the board [IF A MEMBERS]:
- 20A. If no applicant files for appointment to a seat which is to be filled or if a21successful applicant fails to qualify or take office within 30 days after his or22her appointment; [FAILS TO QUALIFY OR TAKE OFFICE WITHIN 30 DAYS AFTER23HIS OR HER ELECTION OR APPOINTMENT;]

1	B. If a member [I]is physically absent from the service area for a 90-day
2	period, unless excused by the board;
3	C. If a member [C] changes his or her residency for a period longer than 60 days
4	to a location outside of the jurisdiction from which the board is appointed
5	[ELECTED];
6	D. If a member [R] resigns and his or her resignation is accepted;
7	E. If a member [I] is physically or mentally unable to perform the duties of his
8	or her office;
9	F. If a member [M]misses three consecutive regular meetings unless excused;
10	or
11	G. If a member [I] is convicted of a felony or of an offense involving a violation
12	of his or her oath of office.
13	16.30.080. Board—Vacancies—Filling.
14	Vacancies on the board shall be filled by appointment by the mayor and
15	confirmation by the assembly. [MAJORITY VOTE OF THE REMAINING BOARD
16	UNTIL THE NEXT ELECTION OF THE BOROUGH AT WHICH TIME A NEW MEMBER
17	SHALL BE ELECTED]. The appointment shall be to fill the unexpired term or for a
18	3-year term if no unexpired term remains. The clerk shall provide at least
19	twenty-one days' advance public notice before [FILLING] the vacancy is filled.
20	Public notice may be provided by publication through print or broadcast media,
21	posting at the primary service area office or at the borough administration
22	building, and such other publication as [THE SERVICE AREA BOARD] deemed[s]
23	appropriate.
24	

e

- SECTION 17. The following section of KPB Chapter 16.40 Central Peninsula Emergency
 Medical Service Area are amended as follows:
- 3

4

16.40.030. Joint operations board.

. . .

5 There is established a joint operations board of directors for oversight of the 6 joint operations of the Central Emergency Service Area with the Central 7 Peninsula Emergency Medical Service, to be composed of five members who 8 shall be appointed by the borough mayor and confirmed by the borough 9 assembly. Prior to appointing an applicant the mayor shall solicit applicant 10 recommendations from the service area board. [NOMINATED AND ELECTED BY 11 THE QUALIFIED VOTERS OF THE TWO SERVICE AREAS AS PROVIDED IN SECS. 12 4.10.020(C) AND 16.04.065 OF THIS CODE.] All procedures and authorities of the 13 joint operations board are set out through the express terms and conditions of 14 KPB Chapter 16.30.

15 ...

SECTION 18. The following sections of KPB Chapter 16.50 Seward Bear Creek Flood Service Area are amended as follows:

18

8

19 **16.50.030. Board of directors.**

. . .

20There is established a board of directors for oversight of the operations of the21Seward-Bear Creek Flood Service Area composed of seven members who shall22be appointed by the borough mayor and confirmed by the borough assembly.23Prior to appointing an applicant the mayor shall solicit applicant24recommendations from the service area board. [ELECTED BY THE QUALIFIED

1 VOTERS OF THE SERVICE AREA IN THE MANNER PROVIDED IN THE BOROUGH 2 ELECTION CODE AND KPB 16.04.065 AS NOW ENACTED OR MAY BE HEREINAFTER 3 AMENDED. BOARD SEATS TO BE FILLED AT THE FIRST ELECTION OF BOARD 4 MEMBERS SHALL BE STAGGERED AS FOLLOWS: SEATS A AND D FOR ONE YEAR; 5 SEATS B AND E FOR TWO YEARS; AND SEATS C, F, AND G FOR THREE YEARS.] 6 Seats A, B, C, and F shall be filled by residents of the City of Seward, and Seats D, E, and G shall be filled by residents of the area outside the city limits of the 7 City of Seward and inside the service area boundaries. [NOTWITHSTANDING 8 9 PROVISIONS OF KPB 16.04.060, THE FIRST BOARD SHALL BE APPOINTED BY THE 10 MAYOR AND CONFIRMED BY THE ASSEMBLY FOR ONE-YEAR TERMS.]

11

12 **16.50.050. Board**—Election of officers.

. . .

At the first regular meeting following certification of the <u>regular borough</u> election by the assembly, and annually thereafter, the board shall elect by majority vote of the board members, and from the board members, a chairman and such other officers as the board shall determine to be desirable who shall hold office until successors are elected.

18 16.50.060. Board—Terms of office.

Each member of the board of directors shall be appointed [ELECTED] for a term 19 20 of three years and shall serve thereafter until his or her successor has been appointed [ELECTED], qualified and sworn to assume the duties of the office, 21 22 EXCEPT THAT THE FIRST BOARD SHALL CONTAIN MEMBERS ELECTED FOR LESSER 23 PERIODS AS DESIGNATED IN THE DOCUMENTS SETTING UP THE ELECTION TO 24 PROVIDE FOR STAGGERED TERMS AND AS PROVIDED IN KPB 16.50.030]. 25 Applicants shall file for appointment to Seats A through G for staggered terms of three years. Board members shall be appointed based on their familiarity with 26

1	the functions of the service area and financial and budgetary management
2	capabilities.
3	16.50.070. Board—Vacancies—Created when.
4	Vacancies on the board are created under the following conditions and upon
5	declaration of vacancy by the board [IF A MEMBER]:
6	A. If no applicant files for appointment to a seat which is to be filled or if a
7	successful applicant fails to qualify or take office within 30 days after his or
8	her appointment; [FAILS TO QUALIFY OR TAKE OFFICE WITHIN 30 DAYS AFTER
9	HIS OR HER ELECTION OR APPOINTMENT;]
10	B. If a member [I]is physically absent from the service area for a 90-day
11	period, unless excused by the board;
12	C. If a member [C]changes his or her residency for a period longer than 60 days
13	to a location outside of the jurisdiction from which the board is appointed
14	[ELECTED];
15	D. If a member [R]resigns and his or her resignation is accepted;
16	E. If a member [I]is physically or mentally unable to perform the duties of his
17	or her office;
18	F. If a member [M]misses three consecutive regular meetings unless excused;
19	or
20	G. If a member [I]is convicted of a felony or of an offense involving a violation
21	of his or her oath of office.
22	H. If a member [I] is removed from office pursuant to a recall election.

16.50.080. Board—Vacancies—Filling.

2		Vacancies on the board shall be filled by appointment by the mayor and
3		confirmation by the assembly. [MAJORITY VOTE OF THE REMAINING BOARD UNTIL
4		THE NEXT REGULAR ELECTION OF THE BOROUGH AT WHICH TIME A NEW MEMBER
5		SHALL BE ELECTED]. The appointment shall be to fill the unexpired term or for a
6		3-year term if no unexpired term remains. The clerk shall provide at least
7		twenty-one days' advance public notice before [FILLING] the vacancy is filled.
8		Public notice may be provided by publication through print or broadcast media,
9		posting at the primary service area office or at the borough administration
10		building, and such other publication as [THE SERVICE AREA BOARD] deemed[S]
11		appropriate.
12		
13	SECTION 19.	The following sections KPB Chapter 16.55 Seldovia Recreational Service
14		Area are amended as follows:
15		
15 16		16.55.030. Board of directors.
16		16.55.030. Board of directors.
16 17		16.55.030. Board of directors.There is established a board of directors for oversight of the operations of the
16 17 18		16.55.030. Board of directors.There is established a board of directors for oversight of the operations of the Seldovia Recreational Service Area composed of five members who, except as
16 17 18 19		16.55.030. Board of directors. There is established a board of directors for oversight of the operations of the Seldovia Recreational Service Area composed of five members who, except as provided below, shall be <u>appointed by the borough mayor and confirmed by the</u>
16 17 18 19 20		16.55.030. Board of directors. There is established a board of directors for oversight of the operations of the Seldovia Recreational Service Area composed of five members who, except as provided below, shall be <u>appointed by the borough mayor and confirmed by the</u> <u>borough assembly. Prior to appointing an applicant the mayor shall solicit</u>
16 17 18 19 20 21		16.55.030. Board of directors. There is established a board of directors for oversight of the operations of the Seldovia Recreational Service Area composed of five members who, except as provided below, shall be <u>appointed by the borough mayor and confirmed by the</u> <u>borough assembly. Prior to appointing an applicant the mayor shall solicit</u> <u>applicant recommendations from the service area board.</u> [ELECTED BY THE
16 17 18 19 20 21 22		16.55.030. Board of directors. There is established a board of directors for oversight of the operations of the Seldovia Recreational Service Area composed of five members who, except as provided below, shall be <u>appointed by the borough mayor and confirmed by the</u> borough assembly. Prior to appointing an applicant the mayor shall solicit applicant recommendations from the service area board. [ELECTED BY THE QUALIFIED VOTERS OF THE SERVICE AREA IN THE MANNER PROVIDED IN THE
 16 17 18 19 20 21 22 23 		16.55.030. Board of directors. There is established a board of directors for oversight of the operations of the Seldovia Recreational Service Area composed of five members who, except as provided below, shall be <u>appointed by the borough mayor and confirmed by the</u> borough assembly. Prior to appointing an applicant the mayor shall solicit applicant recommendations from the service area board. [ELECTED BY THE QUALIFIED VOTERS OF THE SERVICE AREA IN THE MANNER PROVIDED IN THE BOROUGH ELECTION CODE AND KPB 16.04.065 AS NOW ENACTED OR MAY BE
 16 17 18 19 20 21 22 23 24 		16.55.030. Board of directors. There is established a board of directors for oversight of the operations of the Seldovia Recreational Service Area composed of five members who, except as provided below, shall be <u>appointed by the borough mayor and confirmed by the</u> borough assembly. Prior to appointing an applicant the mayor shall solicit applicant recommendations from the service area board. [ELECTED BY THE QUALIFIED VOTERS OF THE SERVICE AREA IN THE MANNER PROVIDED IN THE BOROUGH ELECTION CODE AND KPB 16.04.065 AS NOW ENACTED OR MAY BE HEREINAFTER AMENDED.] Notwithstanding the provisions of KPB 16.04.060, the

- 1Board seats to be filled at the first appointment [ELECTION] of board members2shall be staggered as follows: Seats A and D for one year; seats B and E for two3years; and seat C for three years.
- 4

5

16.55.050. Board—Election of officers.

. . .

6 At the first regular meeting following certification of the <u>regular borough</u> 7 election by the assembly, and annually thereafter, the board shall elect by 8 majority vote of the board members, and from the board members, a 9 chairperson and such other officers as the board shall determine to be desirable 10 who shall hold office until successors are elected.

11 **16.55.060. Board—Terms of office.**

12 Each member of the board of directors shall be appointed [ELECTED] for a term of three years and shall serve thereafter until his or her successor has been 13 appointed [ELECTED], qualified and sworn to assume the duties of the office, 14 15 except that the first appointed [ELECTED] board shall contain members 16 appointed [ELECTED] for lesser periods described in KPB 16.55.030. Thereafter, applicants shall file for appointment to Seats A through E for staggered terms of 17 18 three years. Board members shall be appointed based on their familiarity with 19 the functions of the service area and financial and budgetary management 20 capabilities.

21 16.55.070. Board—Vacancies—Created when.

Vacancies on the board are created <u>under the following conditions and upon</u>
declaration of vacancy by the board if a member:

1	(a)	If no candidate files for appointment to a seat which is to be filled or if a
2		successful applicant fails to qualify or take office within 30 days after his
3		or her appointment; [FAILS TO QUALIFY OR TAKE OFFICE WITHIN 30 DAYS
4		AFTER HIS OR HER ELECTION OR APPOINTMENT;]
5	(b)	If a member [I]is physically absent from the service area for a 90-day
6		period, unless excused by the board;
7	(c)	If a member [C]changes his or her residency for a period longer than 60
8		days to a location outside of the jurisdiction from which the board is
9		appointed [ELECTED];
10	(d)	If a member [R]resigns and his or her resignation is accepted;
11	(e)	If a member [I]is physically or mentally unable to perform the duties of
12		his or her office;
13	(f)	If a member [M]misses three consecutive regular meetings unless excused;
14		or
15	(g)	If a member [I]is convicted of a felony or of an offense involving a
16		violation of his or her oath of office.
17	16.5	55.080. Board—Vacancies—Filling.
		U U
18	Vac	ancies on the board shall be filled by appointment by the mayor and
19		firmation by the assembly. [MAJORITY VOTE OF THE REMAINING BOARD
20		IL THE NEXT REGULAR ELECTION OF THE BOROUGH AT WHICH TIME A NEW
21		ABER SHALL BE ELECTED]. The appointment shall be to fill the unexpired
22		n or for a 3-year term if no unexpired term remains. The clerk shall provide
23		east twenty-one days' advance public notice before [FILLING] the vacancy is

filled. Public notice may be provided by publication through print or broadcast 1 2 media, posting at the primary service area office or at the borough 3 administration building, and such other publication as [THE SERVICE AREA 4 BOARD] deemed[S] appropriate. 5 . . . 6 SECTION 20. The following sections in KPB Chapter 16.60 Anchor Point Fire and 7 **Emergency Service Area** are amended as follows: 8 . . . 16.60.020. Board of directors. 9 (a) There is established a board of directors for the Anchor Point Fire and 10 Emergency Medical Service Area composed of 5 members who shall be 11 appointed by the borough mayor and confirmed by the borough assembly. 12 Prior to appointing an applicant the mayor shall solicit applicant 13 14 recommendations from the service area board. [NOMINATED AND ELECTED 15 BY THE QUALIFIED VOTERS OF THE SERVICE AREA IN THE MANNER PROVIDED 16 FOR CANDIDATES FOR THE ASSEMBLY IN THIS CODE, EXCEPT THAT 17 M]Members of the board shall be residents of the borough within the 18 service area. 19 (b) The board shall meet periodically at regular and special meetings called by 20 the board. All meetings shall be open to the public as provided by law. 21 22 16.60.030. Terms and qualifications. Board of directors members shall be appointed for a term of three years and 23 24 shall serve thereafter until a successor has been appointed, qualified and sworn 25 to assume the duties of office. Applicants shall file for appointment to Seats A

1	through E for staggered terms of three years. Board members shall be appointed
2	based on their familiarity with the functions of the service area and financial and
3	budgetary management capabilities. [A MEMBER OF THE BOARD OF DIRECTORS
4	SHALL BE ELECTED FOR A TERM OF 3 YEARS, AND SHALL SERVE UNTIL HIS
5	SUCCESSOR HAS BEEN ELECTED AND SWORN TO ASSUME THE DUTIES OF THE
6	OFFICE, EXCEPT THAT THE FIRST BOARD SHALL CONTAIN STAGGERED TERMS AS
7	DESIGNATED IN THE RESOLUTION PROVIDING FOR THE ELECTION.]
8	
9	16.60.050. Board—Election of officers and quorum.
10	
11	A. Three [3] members of the board shall constitute a quorum; however, any
12	action shall require the affirmative vote of <u>three</u> [3] board members.
13	B. At the first regular meeting following certification of the regular borough
14	election by the assembly, and annually thereafter, the board shall elect by
15	majority vote of the board members, and from the board members, a chair
16	and such other officers as the board deems to be desirable. These officers
17	shall hold office until their successors are elected.
18	16.60.060. Board—Vacancies.
19	A. Vacancies on the board are created under the following conditions and
20	upon a declaration of vacancy by the board [IF A MEMBER]:
21	1. If no applicant files for appointment to a seat which is to be filled or if a
22	successful applicant [F]fails to qualify or to take office within 30 days
23	after appointment;
24	2. If a member [I]is physically absent from the service area for a 90-day
25	period unless excused by the board;

1		3. <u>If a member</u> [R] <u>r</u> esigns;
2 3		4. <u>If a member [I]is physically or mentally unable to perform the duties of his office, as determined by a majority vote of the board;</u>
4		5. <u>If a member [I]is removed from office;</u>
5 6		6. <u>If a member [M]misses 3 consecutive regular meetings unless excused</u> by the board;
7 8		7. <u>If a member [I]is convicted of a felony or an offense involving a violation of his oath of office.</u>
 9 10 11 12 13 14 15 16 17 18 19 		B. Vacancies on the board shall be filled by <u>appointment by the mayor and</u> <u>confirmation by the assembly.</u> [MAJORITY VOTE OF THE REMAINING BOARD UNTIL THE NEXT REGULAR ELECTION OF THE BOROUGH AT WHICH TIME A NEW MEMBER SHALL BE ELECTED]. The appointment shall be to fill the unexpired term or for a 3-year term if no unexpired term remains. The clerk shall provide at least twenty-one days' advance public notice before [FILLING] the vacancy <u>is filled</u> . Public notice may be provided by publication through print or broadcast media, posting at the primary service area office or at the borough administration building, and such other publication as [THE SERVICE AREA BOARD] deem <u>ed[S]</u> appropriate.
20 21 22	SECTION 21.	The following sections of KPB Chapter 16.70 Nikiski Senior Service Area are amended as follows:
23		16.70.030. Board—Established—Membership.

There is established a board of directors for the Nikiski Senior Service Area composed of five members who are <u>appointed by the borough mayor and</u> <u>confirmed by the borough assembly. Prior to appointing an applicant the mayor</u> <u>shall solicit applicant recommendations from the service area board.</u> [ELECTED BY THE VOTERS IN THE SERVICE AREA IN THE MANNER SET OUT IN THE BOROUGH ELECTIONS CODE.] Board members shall be qualified voters of the borough and residents of the Nikiski Senior Service Area.

8

9

1

2

3

4

5

6

7

16.70.050. Board—Election of officers.

10 At the first regular meeting following certification of the <u>regular borough</u> 11 election by the assembly, and annually thereafter, the board shall elect by 12 majority vote of the board members a chair and such other officers as the board 13 shall determine to be desirable who shall hold office until successors are 14 elected.

15 **16.70.060. Board—Term of office.**

. . .

16 Board of directors members shall be appointed [ELECTED] for a term of three 17 years and shall serve thereafter until a successor has been appointed [ELECTED], 18 qualified and sworn to assume the duties of office; EXCEPT THAT THE FIRST 19 BOARD SHALL CONTAIN MEMBERS ELECTED FOR LESS PERIODS TO PROVIDE FOR 20 STAGGERED TERMS. CANDIDATES] Applicants shall file for appointment 21 [ELECTION] to Seats A through E for staggered terms of three years. Board 22 members shall be appointed based on their familiarity with the functions of the 23 service area and financial and budgetary management capabilities.

24

16.70.070. Board—Vacancies created when—Filling vacancies.

1	A. Vacancies on the board are created under the following conditions and upon
2	declaration of vacancy by the board:
3	1. If no applicant [CANDIDATE] files for appointment [ELECTION] to a seat
4	which is to be filled [AT SAID ELECTION]; or if a successful applicant
5	[CANDIDATE] fails to qualify or take office within 30 days after his/her
6	[ELECTION OR] appointment;
7	2. If a member is physically absent from the service area for a 90-day period,
8	unless excused by the board;
0	uness excused by the board,
9	3. If a member changes his or her residency for a period longer than 60 days
10	to a location outside the service area;
11	4. If a member resigns, and his/her resignation is accepted;
12	5. If a member is physically or mentally unable to perform the duties of ∞
13	office;
14	6. If a member misses three consecutive regular meetings unless excused; or
15	7. If a member is convicted of a felony or of an offense involving a violation
16	of his or her oath of office.
17	B. Vacancies on the board shall be filled by appointment by the mayor and
18	confirmation by the assembly. [MAJORITY VOTE OF THE REMAINING BOARD
19	UNTIL THE NEXT REGULAR ELECTION OF THE BOROUGH AT WHICH TIME A NEW
20	MEMBER SHALL BE ELECTED]. The appointment shall be to fill the unexpired
21	term or for a 3-year term if no unexpired term remains. The clerk shall
22	provide at least twenty-one days' advance public notice before [FILLING] the
23	vacancy is filled. Public notice may be provided by publication through print

- 1or broadcast media, posting at the primary service area office or at the2borough administration building, and such other publication as [THE SERVICE3AREA BOARD] deemed[S] appropriate.
- 4

5 SECTION 22. That this ordinance takes effect immediately upon its enactment.

6 ENACTED BY THE ASSEMBLY OF THE KENAI PENINSULA BOROUGH THIS * 7 DAY OF * 2012.

ATTEST:

Gary Knopp, Assembly President

Johni Blankenship, Borough Clerk

. . .

Yes:

No:

Absent:

KENAI PENINSULA BOROUGH

Kenai Peninsula Borough Assembly

144 North Binkley Street Soldotna, AK 99669 Phone 907-714-2160 Fax 907-714-2388

Gary Knopp, Assembly President Charlie Pierce, Vice President

MEMORANDUM

TO:Gary Knopp, Assembly PresidentKenai Peninsula Borough Assembly Members

Linda Murphy, Assembly Member \mathcal{AB} for $\mathcal{R}, \mathcal{M},$ FROM:

- **DATE:** March 13, 2012
- **RE:** Ordinance 2012-<u>01</u> Amending KPB Titles 2-Administration, 4-Elections and 16-Service Areas to Provide that All Kenai Peninsula Borough Service Area Boards are Appointed Instead of Elected

This ordinance is intended to save money and time, reduce voter confusion during the election process and encourage public participation in serving on service area boards by changing service area boards from elected to appointed positions. Thousands of dollars will be saved annually by eliminating service area board seats from the elections process through reduced printing costs and time required of election judges and the Clerk's office. The borough has one of the most complicated election processes in the state which this action will help to simplify. Providing for appointed service area boards is intended to reduce voter confusion as the content of the voter pamphlet and number of ballots would be reduced as many service areas bifurcate precincts requiring more than one ballot for each. Historically there have been numerous vacant seats as well as seats where only one person has filed to run for a service area board. This ordinance is intended to encourage public interest in these seats by eliminating the need to run for office and otherwise comply with the election process requirements.

An appointed board has worked well for the Road Service Area and the borough is one of, if not the only municipality in the state, with elected service area boards. Further, the process is designed to maintain the integrity of the system as appointed board members will be required to meet certain service area specific criteria and must be confirmed by the assembly.

Your consideration is appreciated.

3/12/2012

History of Service Area Board Seats at Kenai Peninsula Borough Regular Elections 2000-2011

Percentage ofService AreaService AreaBoard SeatsUnopposedWhich arewhich arefilled byElection	71% 11 73%	96% 19 5 79%	61% 17 2 89%	93% 24 2 92%	100% 19 5 79%	91% 26 5 84%	100% 18 7 72%	72% 20 1 95%	87% 25 2 93%	86% 22 3 88%	62% 14 4 78%	90% 20 7 74%	
Number of Service Area Board Seats to be Filled at the Election	21	25	31	28	24	34	25	29	31	29	29	30	2011年の東京にあったが、1911年の大学生では1911年の時代ではないです。
Election Year	2000	2001	2002	2003	2004	*2005	2006	2007	**2008	2009	2010	2011	

Over the last 11 years 54 board members were appointed after the election was certified Over the last 11 years 71 percent of all service area board races have been unopposed

*First Election Period for Lowell Point Emergency Service Area

**Entire South Kenai Peninsula Hospital Service Area Board was on the Ballot

Introduced by: Substitute Introduced: O2012-07 (Murphy) Hearing: Action: Vote: Knopp, Johnson 05/01/12 See Original for Prior History 05/01/12

KENAI PENINSULA BOROUGH ORDINANCE 2012-07 (KNOPP/JOHNSON) SUBSTITUTE

AN ORDINANCE AMENDING KPB TITLE 16—SERVICE AREAS TO PROVIDE FOR THE BOARD MEMBERS OF EACH SERVICE AREA TO BE APPOINTED INSTEAD OF ELECTED SUBJECT TO APPROVAL BY THE VOTERS OF EACH SERVICE AREA

WHEREAS, the Kenai Peninsula Borough currently has 14 service area boards of which 13 are
 elected and one, the road service area board, is appointed; and

- WHEREAS, the Kenai Peninsula Borough is one of the few municipalities in the State of
 Alaska with elected service area boards; and
- 5 WHEREAS, historically there have been numerous vacant seats for service area boards as well 6 as seats where only one person has filed to run; and
- WHEREAS, appointed boards may increase public interest in service on a board as potential
 board members would not have to run or otherwise comply with the election
 process requirements; and
- WHEREAS, changing from elected service area boards to appointed boards will significantly
 reduce the time and expense involved in borough elections; and
- WHEREAS, the Clerk's Office has indicated that thousands of dollars would be saved by eliminating these seats from the election process as this would reduce printing costs and time required of election judges and the Clerk's Office in reviewing and verifying election ballots; and

1	WHEREAS,	providing for an appointed board may alleviate voter confusion by reducing the
2		content of the voter pamphlet and the number of ballots as many service areas
3		bifurcate precincts requiring more than one ballot for each precinct; and

- WHEREAS, the appointment process is likewise a public process in which the mayor would
 appoint interested applicants and the assembly would confirm the appointment to
 service area boards; and
- 7 WHEREAS, appointed boards have functioned well for the road service area and throughout
 8 other service areas in the state; and
- 9 WHEREAS, it is appropriate to submit this to the voters of each service area for approval;

10 NOW, THEREFORE, BE IT ORDAINED BY THE ASSEMBLY OF THE KENAI 11 PENINSULA BOROUGH:

- SECTION 1. The following sections of KPB Chapter 16.08 Central Kenai Peninsula
 Hospital Service Area are amended as follows:
- 14

24

. . .

. . .

15 16.08.020. Board—Established—[NOMINATION AND ELECTION] 16 Appointment.

- 17There is established a board of directors for the Central Kenai Peninsula18Hospital Service Area composed of 7 members who shall be appointed by the19borough mayor and confirmed by the borough assembly. Prior to appointing an20applicant the mayor shall solicit applicant recommendations from the service21area board. [NOMINATED AND ELECTED BY THE QUALIFIED VOTERS OF THE22SERVICE AREA AS PROVIDED IN THE BOROUGH ELECTIONS CODE AND KPB2316.04.065.]
 - Ordinance 2012-07 Sub <u>New Text Underlined;</u> [DELETED TEXT BRACKETED] Kenai Peninsula Borough, Alaska Page 2 of 39

1 **16.08.040. Board—Election of officers.**

At the first regular meeting following the certification of the <u>regular borough</u> election by the assembly, and annually thereafter, the board shall elect by majority vote of the members and from the members a chairman who shall hold office until a successor is elected.

5

6

2

3

4

16.08.050. Board—Qualifications and terms of office.

- 7 A. Membership. Members shall be qualified voters of the borough who are 8 residents of the service area. [MEMBERS SHALL BE ELECTED TO SEAT A FOR A 9 TERM OF 1 YEAR, AND SEATS B THROUGH G FOR A TERM OF 3 YEARS, EXCEPT 10 THAT THE FIRST BOARD SHALL CONTAIN MEMBERS ELECTED TO SEATS B AND C 11 FOR INITIAL TERMS OF 1 YEAR AND TO SEATS D AND E FOR INITIAL TERMS OF 2 12 YEARS IN ORDER TO PROVIDE FOR STAGGERED TERMS.] Board of directors 13 members shall be appointed for a term of three years and shall serve 14 thereafter until a successor has been appointed, qualified and sworn to 15 assume the duties of office. Applicants shall file for appointment to Seats A 16 through G for staggered terms of three years.
- 17B. Membership criteria. The following criteria shall be considered when18appointing board members.
- 19 <u>1. Familiarity with the provision of medical care within the service area.</u>
- 20 <u>2. Financial and budgetary management capabilities.</u>

21 16.08.060. Board—Vacancies—Created when.

Vacancies on the board are created under the following conditions and upondeclaration of vacancy by the board:

1	A. If no applicant [CANDIDATE] files for appointment [ELECTION] to a seat
2	which is to be filled [AT SAID ELECTION] or if a successful applicant
3	[CANDIDATE] fails to qualify or take office within 30 days after his or her
4	appointment [ELECTION];
5	B. If a member is physically absent from the service area for a 90-day period,
6	unless excused by the board;
7	C. If a member resigns and his or her resignation is accepted;
8	D. If a member is physically or mentally unable to perform the duties of office;
9	E. If a member is removed from office;
10	F. If a member misses 3 consecutive regular meetings unless excused; or
11	G. If a member is convicted of a felony or of an offense involving a violation of
12	his or her oath of office.
13	16.08.070. Board—Vacancies—Filling.
14	Vacancies on the board shall be filled by appointment by the mayor and
15	confirmation by the assembly. [MAJORITY VOTE OF THE REMAINING BOARD UNTIL
16	THE NEXT REGULAR ELECTION OF THE BOROUGH AT WHICH TIME A NEW MEMBER
17	SHALL BE ELECTED] The appointment shall be to fill the unexpired term or for a
18	full term if no unexpired term remains. The clerk shall provide at least twenty-
19	one days' advance public notice before [FILLING] the vacancy is filled. Public
20	notice may be provided by publication through print or broadcast media, posting
21	at the primary service area office or at the borough administration building, and
22	such other publication as [THE SERVICE AREA BOARD] deemed[S] appropriate.

• • •

- SECTION 2. The following sections of KPB Chapter 16.12 Nikiski Fire Service Area are
 amended as follows:
- 3

4

. . .

. . .

16.12.020. Board—Established—<u>Appointment</u> [ELECTION].

- 5 There is established a board of directors for the Nikiski Fire Service Area 6 composed of seven (7) members who shall be <u>appointed by the borough mayor</u> 7 and confirmed by the borough assembly. Prior to appointing an applicant the 8 <u>mayor shall solicit applicant recommendations from the service area board.</u> 9 [ELECTED BY THE QUALIFIED VOTERS OF THE SERVICE AREA AS DESIGNATED IN 10 THE BOROUGH ELECTIONS CODE.]
- 11
- 12 **16.12.040. Board—Election of chair and officers.**
- At the first regular meeting following certification of the <u>regular borough</u> election by the assembly, and annually thereafter, the board shall elect by majority vote of the board members and from the board members a chair and such other officers as the board shall determine to be desirable who shall hold office until successors are elected.

18 **16.12.050. Board—Qualifications and terms of office.**

19A. Members of the board of directors shall be qualified voters of the borough20who are residents of the service area. Board of directors members shall be21appointed for a term of three years and shall serve thereafter until a22successor has been appointed, qualified and sworn to assume the duties of23office. Applicants shall file for appointment to Seats A through G for24staggered terms of three years. [CANDIDATES SHALL FILE FOR ELECTION TO25SEATS A THROUGH G FOR STAGGERED TERMS OF THREE YEARS.]

1	B. Membership criteria. The following criteria shall be considered when
2	appointing board members.
3	1. Familiarity with the provision of fire and emergency services.
4	2. Financial and budgetary management capabilities.
5	16.12.060. Board—Vacancies—Created when.
6	Vacancies on the board are created under the following conditions and upon
7	declaration of vacancy by the board:
8	A. If no <u>applicant</u> [CANDIDATE] files for <u>appointment [ELECTION]</u> to a seat
9	which is to be filled [AT SAID ELECTION], or if a successful applicant
10	[CANDIDATE] fails to qualify or take office within 30 days after his/her
11	[ELECTION OR] appointment;
12	B. If a member is physically absent from the service area for a 90-day period,
12	unless excused by the board;
14	C. If a member resigns and his/her resignation is accepted;
15	D. If a member is physically or mentally unable to perform the duties of his/her
16	office;
17	E. If a member is removed from office;
10	E If a member misses 2 consecutive regular meetings unless evenued or
18	F. If a member misses 3 consecutive regular meetings unless excused; or
19	G. If a member is convicted of a felony or of an offense involving a violation of
20	his/her oath of office.

1 **16.12.070. Board vacancies**—Filling.

2		Vacancies on the board shall be filled by appointment by the mayor and
3		confirmation by the assembly [MAJORITY VOTE OF THE REMAINING BOARD UNTIL
4		THE NEXT REGULAR ELECTION OF THE BOROUGH AT WHICH TIME A NEW MEMBER
5		SHALL BE ELECTED]. The appointment shall be to fill the unexpired term or for a
6		3-year term if no unexpired term remains. The clerk shall provide at least
7		twenty-one days' advance public notice before [FILLING] the vacancy is filled.
8		Public notice may be provided by publication through print or broadcast media,
9		posting at the primary service area office or at the borough administration
10		building, and such other publication as [THE SERVICE AREA BOARD] deemed[s]
11		appropriate.
12		
13	SECTION 3.	The following sections of KPB Chapter 16.16 North Peninsula Recreation
14		Service Area are amended as follows:
15		
16		
16 17		16.16.020. Board—Established—[NOMINATION AND ELECTION]
		16.16.020. Board—Established—[NOMINATION AND ELECTION] <u>appointment of members.</u>
17		-
17		-
17 18		<u>appointment</u> of members.
17 18 19		appointment of members. There is established a board of directors for the North Peninsula Recreation
17 18 19 20		appointment of members. There is established a board of directors for the North Peninsula Recreation Service Area composed of 5 members who shall be <u>appointed by the borough</u>
17 18 19 20 21		appointment of members. There is established a board of directors for the North Peninsula Recreation Service Area composed of 5 members who shall be appointed by the borough mayor and confirmed by the borough assembly. Prior to appointing an applicant
17 18 19 20 21 22		appointment of members. There is established a board of directors for the North Peninsula Recreation Service Area composed of 5 members who shall be appointed by the borough mayor and confirmed by the borough assembly. Prior to appointing an applicant the mayor shall solicit applicant recommendations from the service area board.
17 18 19 20 21 22 23		appointment of members. There is established a board of directors for the North Peninsula Recreation Service Area composed of 5 members who shall be appointed by the borough mayor and confirmed by the borough assembly. Prior to appointing an applicant the mayor shall solicit applicant recommendations from the service area board. [NOMINATED AND ELECTED BY THE QUALIFIED VOTERS OF THE SERVICE AREA AS
 17 18 19 20 21 22 23 24 		appointment of members. There is established a board of directors for the North Peninsula Recreation Service Area composed of 5 members who shall be appointed by the borough mayor and confirmed by the borough assembly. Prior to appointing an applicant the mayor shall solicit applicant recommendations from the service area board. [NOMINATED AND ELECTED BY THE QUALIFIED VOTERS OF THE SERVICE AREA AS PROVIDED IN SECTIONS 4.08.020 (D) AND 16.04.065 OF THIS CODE.] Board

1 **16.16.040. Board**—Election of officers.

At the first regular meeting following certification of the <u>regular borough</u> election by the assembly, and annually thereafter, the board shall elect by majority vote of the board members and from the board members a chairman, and such other officers as the board shall determine to be desirable who shall hold office until successors are elected.

2

3

4

5

6

7

16.16.050. Board—Term of office.

8 A member of the board of directors shall be <u>appointed [ELECTED]</u> for a term of 3 9 years and shall serve thereafter until his successor has been <u>appointed</u> 10 [ELECTED], qualified, and sworn to assume the duties of the office. <u>Applicants</u> 11 <u>shall file for appointment to Seats A through E for staggered terms of three</u> 12 <u>years.</u> [, EXCEPT THAT THE FIRST BOARD SHALL CONTAIN MEMBERS ELECTED FOR 13 LESSER PERIODS AS DESIGNATED IN THE DOCUMENTS SETTING UP THE ELECTION 14 TO PROVIDE FOR STAGGERED TERMS.]

15 **16.16.060. Board—Vacancies—Created when.**

- 16Vacancies on the board are created <u>under the following conditions and</u> upon17declaration of vacancy by the board [IF A MEMBER]:
- 18A.If no applicant files for appointment to a seat which is to be filled or if a19successful applicant fails to qualify or take office within 30 days after his20or her appointment; [FAILS TO QUALIFY OR TAKE OFFICE WITHIN 30 DAYS21AFTER HIS ELECTION OR APPOINTMENT;]
- B. <u>If a member [I]is physically absent from the service area for a 90-day</u>
 period, unless excused by the board;
- 24 C. <u>If a member [R]resigns and his resignation is accepted;</u>
- 25D. If a member [I]is physically or mentally unable to perform the duties of his26office;

1		E. <u>If a member [I]is removed from office;</u>
2		F. <u>If a member [M]</u> misses 3 consecutive regular meetings unless excused;
3 4		G. <u>If a member</u> [I] <u>is</u> convicted of a felony or of an offense involving a violation of his oath of office.
5		16.16.070. Board—Vacancies—Filling.
6		Vacancies on the board shall be filled by appointment by the mayor and
7		confirmation by the assembly. [MAJORITY VOTE OF THE REMAINING BOARD
8		UNTIL THE NEXT REGULAR ELECTION OF THE BOROUGH AT WHICH TIME A NEW
9		MEMBER SHALL BE ELECTED]. The appointment shall be to fill the unexpired
10		term or for a 3-year term if no unexpired term remains. The clerk shall provide
11		at least twenty-one days' advance public notice before [FILLING] the vacancy \underline{is}
12		filled. Public notice may be provided by publication through print or broadcast
13		media, posting at the primary service area office or at the borough
14		administration building, and such other publication as [THE SERVICE AREA
15		BOARD] deem <u>ed[</u> S] appropriate.
16		•••
17	SECTION 4.	The following sections of KPB Chapter 16.20 Kachemak Emergency Service
18		Area are amended as follows:
19		
20		16.20.030. Board of directors.
21		There is established a board of directors for oversight of the operations of the
22		Kachemak Emergency Service Area composed of five members who[, EXCEPT
23		AS PROVIDED BELOW,] shall be appointed by the borough mayor and confirmed

1 by the borough assembly. Prior to appointing an applicant the mayor shall solicit applicant recommendations from the service area board. [ELECTED BY THE OUALIFIED VOTERS OF THE SERVICE AREA IN THE MANNER PROVIDED IN THE BOROUGH ELECTION CODE AND KPB 16.04.065 AS NOW ENACTED OR MAY BE HEREINAFTER AMENDED. NOTWITHSTANDING THE PROVISIONS OF KPB 16.04.060, THE FIRST BOARD SHALL BE APPOINTED BY THE MAYOR AND CONFIRMED BY THE ASSEMBLY FOR ONE YEAR TERMS.]

9

25

2

3

4

5

6

7

8

16.20.050. Board—Election of officers.

. . .

10 At the first regular meeting following certification of the regular borough election by the assembly, and annually thereafter, the board shall elect by 11 12 majority vote of the board members, and from the board members, a chairman 13 and such other officers as the board shall determine to be desirable who shall 14 hold office until successors are elected.

15 16.20.060. Board—Terms of office.

16 Each member of the board of directors shall be appointed [ELECTED] for a term 17 of three years and shall serve thereafter until his or her successor has been 18 appointed [ELECTED], qualified and sworn to assume the duties of the office [, 19 EXCEPT THAT THE FIRST ELECTED BOARD SHALL CONTAIN MEMBERS ELECTED FOR 20 LESSER PERIODS AS DESIGNATED IN THE DOCUMENTS SETTING UP THE ELECTION 21 TO PROVIDE FOR STAGGERED TERMS.] Applicants shall file for appointment to 22 Seats A through E for staggered terms of three years. Board members shall be appointed based on their familiarity with the functions of the service area and 23 24 financial and budgetary management capabilities.

16.20.070. Board-Vacancies-Created when.

1	Vacancies on the board are created under the following conditions and upon
2	declaration of vacancy by the board [IF A MEMBER]:
3	A. If no applicant files for appointment to a seat which is to be filled or if a
4	successful applicant fails to qualify or take office within 30 days after his or
5	her appointment: [FAILS TO QUALIFY OR TAKE OFFICE WITHIN 30 DAYS AFTER
6	HIS OR HER ELECTION OR APPOINTMENT;]
7 8	B. <u>If a member</u> [I]is physically absent from the service area for a 90-day period, unless excused by the board;
9	C. If a member [C]changes his or her residency for a period longer than 60 days
10	to a location outside of the jurisdiction from which the board is appointed
11	[ELECTED];
12	D. If a member [R]resigns and his or her resignation is accepted;
13	E. If a member [I] is physically or mentally unable to perform the duties of his
14	or her office;
15	F. <u>If a member [M]misses</u> three consecutive regular meetings unless excused;
16	or
17	G. If a member [I] is convicted of a felony or of an offense involving a violation
18	of his or her oath of office.
19	16.20.080. Board—Vacancies—Filling.
20	Vacancies on the board shall be filled by appointment by the mayor and
21	confirmation by the assembly [MAJORITY VOTE OF THE REMAINING BOARD UNTIL
22	THE NEXT REGULAR ELECTION OF THE BOROUGH AT WHICH TIME A NEW MEMBER

SHALL BE ELECTED]. The appointment shall be to fill the unexpired term or for a 1 2 3-year term if no unexpired term remains. The clerk shall provide at least twenty-one days' advance public notice before [FILLING] the vacancy is filled. 3 Public notice may be provided by publication through print or broadcast media, 4 5 posting at the primary service area office or at the borough administration building, and such other publication as [THE SERVICE AREA BOARD] deemed[S] 6 7 appropriate.

- 8
- 9 **SECTION 5.** The following sections of KPB Chapter 16.24 South Kenai Hospital Service Area are amended as follows: 10
- 11

14

16.24.020. Board—Established— Appointment [NOMINATION AND 12 13 ELECTION].

. . .

. . .

There is established a board of directors for the South Kenai Peninsula hospital 15 service area composed of 9 members who shall be appointed by the borough 16 mayor and confirmed by the borough assembly. Prior to appointing an applicant 17 18 the mayor shall solicit applicant recommendations from the service area board. 19 NOMINATED AND ELECTED BY THE QUALIFIED VOTERS OF THE SERVICE AREA AS 20 PROVIDED IN SECTIONS 4.08.020(D) AND 16.04.065 OF THIS CODE.] 21

22 16.24.040. Board—Election of officers.

. . .

At the first regular meeting following certification of the regular borough 23 election by the assembly, and annually thereafter, the board shall elect by 24 25 majority vote of the members and from the members a chairman who shall hold 26 office until a successor is elected.

16.24.050. Board—Qualifications and terms of office.

1

2	A. Members shall be qualified voters of the borough who are residents of the
3	service area. Board of directors members shall be appointed for a term of
4	three years and shall serve thereafter until a successor has been appointed,
5	qualified and sworn to assume the duties of office. Applicants shall file for
6	appointment to Seats A through I for staggered terms of three years.
7	[Members shall be elected to Seats A through I for a term of 3
8	YEARS, EXCEPT THAT THE FIRST BOARD SHALL CONTAIN MEMBERS ELECTED
9	TO SEATS G, H, AND I FOR INITIAL TERMS OF 1 YEAR AND TO SEATS D, E, AND
10	F for initial terms of 2 years in order to provide for staggered
11	TERMS.]
12	B. Membership criteria. The following criteria shall be considered when
13	appointing board members.
14	1. Familiarity with the provision of medical care within the service area.
15	2. Financial and budgetary management capabilities.
16	16.24.060. Board—Vacancies—Created when.
17	Vacancies on the board are created under the following conditions and upon
18	declaration of vacancy by the board:
19	A. If no applicant [CANDIDATE] files for appointment [ELECTION] to a seat
20	which is to be filled [AT SAID ELECTION] or if a successful applicant
21	[CANDIDATE] fails to qualify or take office within 30 days after his
22	[ELECTION OR] appointment;

1 2		 B. If a member is physically absent from the service area for a 90-day period, unless excused by the board;
3		C. If a member resigns and his resignation is accepted;
4 5		D. If a member is physically or mentally unable to perform the duties of his office;
6		E. If a member is removed from office;
7		F. If a member misses 3 consecutive regular meetings unless excused; or
8		G. If a member is convicted of a felony or of an offense involving a violation of
9		his oath of office.
10		16.24.070. Board—Vacancies—Filling.
11		Vacancies on the board shall be filled by appointment by the mayor and
11 12		Vacancies on the board shall be filled by <u>appointment by the mayor and</u> confirmation by the assembly. [MAJORITY VOTE OF THE REMAINING BOARD
		Vacancies on the board shall be filled by <u>appointment by the mayor and</u> <u>confirmation by the assembly.</u> [MAJORITY VOTE OF THE REMAINING BOARD UNTIL THE NEXT REGULAR ELECTION OF THE BOROUGH AT WHICH TIME A NEW
12		confirmation by the assembly. [MAJORITY VOTE OF THE REMAINING BOARD
12 13		confirmation by the assembly. [MAJORITY VOTE OF THE REMAINING BOARD UNTIL THE NEXT REGULAR ELECTION OF THE BOROUGH AT WHICH TIME A NEW
12 13 14		confirmation by the assembly. [MAJORITY VOTE OF THE REMAINING BOARD UNTIL THE NEXT REGULAR ELECTION OF THE BOROUGH AT WHICH TIME A NEW MEMBER SHALL BE ELECTED]. The appointment shall be to fill the unexpired
12 13 14 15		<u>confirmation by the assembly.</u> [MAJORITY VOTE OF THE REMAINING BOARD UNTIL THE NEXT REGULAR ELECTION OF THE BOROUGH AT WHICH TIME A NEW MEMBER SHALL BE ELECTED]. The appointment shall be to fill the unexpired term or for a 3-year term if no unexpired term remains. The clerk shall provide
12 13 14 15 16		<u>confirmation by the assembly.</u> [MAJORITY VOTE OF THE REMAINING BOARD UNTIL THE NEXT REGULAR ELECTION OF THE BOROUGH AT WHICH TIME A NEW MEMBER SHALL BE ELECTED]. The appointment shall be to fill the unexpired term or for a 3-year term if no unexpired term remains. The clerk shall provide at least twenty-one days' advance public notice before [FILLING] the vacancy <u>is</u>
12 13 14 15 16 17		<u>confirmation by the assembly.</u> [MAJORITY VOTE OF THE REMAINING BOARD UNTIL THE NEXT REGULAR ELECTION OF THE BOROUGH AT WHICH TIME A NEW MEMBER SHALL BE ELECTED]. <u>The appointment shall be</u> to fill the unexpired term or for a 3-year term if no unexpired term remains. The clerk shall provide at least twenty-one days' advance public notice before [FILLING] the vacancy <u>is</u> <u>filled</u> . Public notice may be provided by publication through print or broadcast
12 13 14 15 16 17 18		<u>confirmation by the assembly.</u> [MAJORITY VOTE OF THE REMAINING BOARD UNTIL THE NEXT REGULAR ELECTION OF THE BOROUGH AT WHICH TIME A NEW MEMBER SHALL BE ELECTED]. The appointment shall be to fill the unexpired term or for a 3-year term if no unexpired term remains. The clerk shall provide at least twenty-one days' advance public notice before [FILLING] the vacancy <u>is</u> <u>filled</u> . Public notice may be provided by publication through print or broadcast media, posting at the primary service area office or at the borough
12 13 14 15 16 17 18 19		confirmation by the assembly. [MAJORITY VOTE OF THE REMAINING BOARD UNTIL THE NEXT REGULAR ELECTION OF THE BOROUGH AT WHICH TIME A NEW MEMBER SHALL BE ELECTED]. The appointment shall be to fill the unexpired term or for a 3-year term if no unexpired term remains. The clerk shall provide at least twenty-one days' advance public notice before [FILLING] the vacancy is filled. Public notice may be provided by publication through print or broadcast media, posting at the primary service area office or at the borough administration building, and such other publication as [THE SERVICE AREA
12 13 14 15 16 17 18 19 20 21		confirmation by the assembly. [MAJORITY VOTE OF THE REMAINING BOARD UNTIL THE NEXT REGULAR ELECTION OF THE BOROUGH AT WHICH TIME A NEW MEMBER SHALL BE ELECTED]. The appointment shall be to fill the unexpired term or for a 3-year term if no unexpired term remains. The clerk shall provide at least twenty-one days' advance public notice before [FILLING] the vacancy is filled. Public notice may be provided by publication through print or broadcast media, posting at the primary service area office or at the borough administration building, and such other publication as [THE SERVICE AREA BOARD] deemed[S] appropriate.
12 13 14 15 16 17 18 19 20	SECTION 6.	<u>confirmation by the assembly.</u> [MAJORITY VOTE OF THE REMAINING BOARD UNTIL THE NEXT REGULAR ELECTION OF THE BOROUGH AT WHICH TIME A NEW MEMBER SHALL BE ELECTED]. The appointment shall be to fill the unexpired term or for a 3-year term if no unexpired term remains. The clerk shall provide at least twenty-one days' advance public notice before [FILLING] the vacancy <u>is</u> <u>filled</u> . Public notice may be provided by publication through print or broadcast media, posting at the primary service area office or at the borough administration building, and such other publication as [THE SERVICE AREA BOARD] deem <u>ed[S]</u> appropriate.

216.28.020.Board—Established—<u>Appointment</u>[NOMINATIONAND3ELECTION] of members.

There is established a board of directors for the Bear Creek Fire Service Area
composed of 5 members who shall be <u>appointed by the borough mayor and</u>
<u>confirmed by the borough assembly. Prior to appointing an applicant the mayor</u>
<u>shall solict applicant recommendations from the service area board.</u>
[NOMINATED AND ELECTED BY THE QUALIFIED VOTERS OF THE SERVICE AREA AS
PROVIDED IN SECTIONS 4.08.020(D) AND 16.04.065 OF THIS CODE.]

11 **16.28.040.** Board—Election of officers.

. . .

. . .

1

10

At the first regular meeting following certification of the <u>regular borough</u> election by the assembly, and annually thereafter, the board shall elect by majority vote of the board members and from the board members a chairman and such other officers as the board shall determine to be desirable who shall hold office until successors are elected.

17 **16.28.050.** Board—Terms of office.

18 A member of the board of directors shall be appointed [ELECTED] for a term of 3 19 years and shall serve thereafter until his successor has been appointed 20 [ELECTED], qualified, and sworn to assume the duties of the office, EXCEPT 21 THAT THE FIRST BOARD SHALL CONTAIN MEMBERS ELECTED FOR LESSER PERIODS 22 AS DESIGNATED IN THE DOCUMENTS SETTING UP THE ELECTION TO PROVIDE FOR 23 STAGGERED TERMS]. Applicants shall file for appointment to Seats A through E 24 for staggered terms of three years. Board members shall be appointed based on 25 their familiarity with the functions of the service area and financial and 26 budgetary management capabilities.

1	16.28.060. Board—Vacancies—Created when.
2	Vacancies on the board are created under the following conditions and upon
3	declaration of vacancy by the board [IF A MEMBER]:
4	A. If no applicant files for appointment to a seat which is to be filled or if a
5	successful applicant fails to qualify or take office within 30 days after his or
6	her appointment: [FAILS TO QUALIFY OR TAKE OFFICE WITHIN 30 DAYS AFTER
7	HIS ELECTION OR APPOINTMENT;]
8	B. If a member [I]is physically absent from the service area for a 90 day period,
9	unless excused by the board;
10	C. If a member [R]resigns and his resignation is accepted;
11	D. If a member [I] is physically or mentally unable to perform the duties of his
12	office;
13	E. <u>If a member [I]is removed from office;</u>
14	F. If a member [M]misses 3 consecutive regular meetings unless excused; or
15	G. If a member [I] is convicted of a felony or of an offense involving a violation
16	of his oath of office.
17	16.28.070. Board—Vacancies—Filling.
18	Vacancies on the board shall be filled by appointment by the mayor and
19	confirmation by the assembly. [MAJORITY VOTE OF THE REMAINING BOARD
20	UNTIL THE NEXT REGULAR ELECTION OF THE BOROUGH AT WHICH TIME A NEW

1 MEMBER SHALL BE ELECTED]. The appointment shall be to fill the unexpired 2 term or for a 3-year term if no unexpired term remains. The clerk shall provide 3 at least twenty-one days' advance public notice before [FILLING] the vacancy is 4 filled. Public notice may be provided by publication through print or broadcast 5 media, posting at the primary service area office or at the borough 6 administration building, and such other publication as [THE SERVICE AREA 7 BOARD] deemed[S] appropriate.

- 8
- 9 **SECTION 7.** The following sections of KPB Chapter 16.30 Central Emergency Service 10 Area are amended as follows:
- 11

12 16.30.030. Joint operations board.

. . .

. . .

13 There is established a joint operations board of directors for oversight of the joint operations of the Central Emergency Service Area with the Central 14 Peninsula Emergency Medical Service Area, to be composed of five members 15 16 who shall be appointed by the borough mayor and confirmed by the borough 17 assembly. Prior to appointing an applicant the mayor shall solicit applicant recommendations from the service area board. [NOMINATED AND ELECTED BY 18 19 THE QUALIFIED VOTERS RESIDING WITHIN THE TWO SERVICE AREAS AS PROVIDED 20 IN SECS. 4.10.020(C) AND 16.04.065 OF THIS CODE.] 21

22 16.30.050. Board—Election of officers.

. . .

23 At the first regular meeting following certification of the regular borough 24 election by the Assembly, and annually thereafter, the board shall elect by 25 majority vote of the board members and from the board members a chairman and such other officers as the board shall determine to be desirable who shall
 hold office until successors are elected.

16.30.060. Board—Terms of office.

3

A member of the board of directors shall be appointed [ELECTED] for a term of 4 three years and shall serve thereafter until his successor has been appointed 5 [ELECTED], qualified and sworn to assume the duties of the office[, EXCEPT THAT 6 7 THE FIRST BOARD SHALL CONTAIN MEMBERS ELECTED FOR LESSER PERIODS AS 8 DESIGNATED IN THE DOCUMENTS SETTING UP THE ELECTION TO PROVIDE FOR 9 STAGGERED TERMS]. Applicants shall file for appointment to Seats A through E for staggered terms of three years. Board members shall be appointed based on 10 their familiarity with the functions of the service area and financial and 11 12 budgetary management capabilities.

13 **16.30.070.** Board—Vacancies—Created when.

14Vacancies on the board are created <u>under the following conditions and upon</u>15declaration of vacancy by the board [IF A MEMBERS]:

- 16A. If no applicant files for appointment to a seat which is to be filled or if a17successful applicant fails to qualify or take office within 30 days after his or18her appointment; [FAILS TO QUALIFY OR TAKE OFFICE WITHIN 30 DAYS AFTER19HIS OR HER ELECTION OR APPOINTMENT;]
- 20B. If a member [I]is physically absent from the service area for a 90-day21period, unless excused by the board;
- C. <u>If a member</u> [C]changes his or her residency for a period longer than 60 days
 to a location outside of the jurisdiction from which the board is <u>appointed</u>
 [ELECTED];

1		D. If a member [R]resigns and his or her resignation is accepted;
2		E. If a member [I]is physically or mentally unable to perform the duties of his
3		or her office;
4		F. If a member [M]misses three consecutive regular meetings unless excused;
5		or
6		G. If a member [I]is convicted of a felony or of an offense involving a violation
7		of his or her oath of office.
8		16.30.080. Board—Vacancies—Filling.
0		Versies on the bound shall be filled by any interest by the many of
9		Vacancies on the board shall be filled by <u>appointment by the mayor and</u>
10		confirmation by the assembly. [MAJORITY VOTE OF THE REMAINING BOARD
11		UNTIL THE NEXT ELECTION OF THE BOROUGH AT WHICH TIME A NEW MEMBER
12		SHALL BE ELECTED]. The appointment shall be to fill the unexpired term or for a
13		3-year term if no unexpired term remains. The clerk shall provide at least
14		twenty-one days' advance public notice before [FILLING] the vacancy is filled.
15		Public notice may be provided by publication through print or broadcast media,
16		posting at the primary service area office or at the borough administration
17		building, and such other publication as [THE SERVICE AREA BOARD] deemed[s]
18		appropriate.
19		
20	SECTION 8.	The following section of KPB Chapter 16.40 Central Peninsula Emergency
21		Medical Service Area are amended as follows:
22		
23		16.40.030. Joint operations board.

1		There is established a joint operations board of directors for oversight of the
2		joint operations of the Central Emergency Service Area with the Central
3		Peninsula Emergency Medical Service, to be composed of five members who
4		shall be appointed by the borough mayor and confirmed by the borough
5		assembly. Prior to appointing an applicant the mayor shall solicit applicant
6		recommendations from the service area board. [NOMINATED AND ELECTED BY
7		THE QUALIFIED VOTERS OF THE TWO SERVICE AREAS AS PROVIDED IN SECS.
8		4.10.020(C) AND 16.04.065 OF THIS CODE.] All procedures and authorities of the
9		joint operations board are set out through the express terms and conditions of
10		KPB Chapter 16.30.
11		
12	SECTION 9.	The following sections of KPB Chapter 16.50 Seward Bear Creek Flood
13		Service Area are amended as follows:
		·
14		
14		
14 15		16.50.030. Board of directors.
15		16.50.030. Board of directors.
15 16		16.50.030. Board of directors. There is established a board of directors for oversight of the operations of the
15 16 17		16.50.030. Board of directors. There is established a board of directors for oversight of the operations of the Seward-Bear Creek Flood Service Area composed of seven members who shall
15 16 17 18		16.50.030. Board of directors. There is established a board of directors for oversight of the operations of the Seward-Bear Creek Flood Service Area composed of seven members who shall be <u>appointed by the borough mayor and confirmed by the borough assembly.</u>
15 16 17 18 19		16.50.030. Board of directors. There is established a board of directors for oversight of the operations of the Seward-Bear Creek Flood Service Area composed of seven members who shall be appointed by the borough mayor and confirmed by the borough assembly. Prior to appointing an applicant the mayor shall solicit applicant
15 16 17 18 19 20		16.50.030. Board of directors. There is established a board of directors for oversight of the operations of the Seward-Bear Creek Flood Service Area composed of seven members who shall be appointed by the borough mayor and confirmed by the borough assembly. Prior to appointing an applicant the mayor shall solicit applicant recommendations from the service area board. [ELECTED BY THE QUALIFIED
15 16 17 18 19 20 21		16.50.030. Board of directors. There is established a board of directors for oversight of the operations of the Seward-Bear Creek Flood Service Area composed of seven members who shall be appointed by the borough mayor and confirmed by the borough assembly. Prior to appointing an applicant the mayor shall solicit applicant recommendations from the service area board. [ELECTED BY THE QUALIFIED VOTERS OF THE SERVICE AREA IN THE MANNER PROVIDED IN THE BOROUGH
15 16 17 18 19 20 21 22		16.50.030. Board of directors. There is established a board of directors for oversight of the operations of the Seward-Bear Creek Flood Service Area composed of seven members who shall be appointed by the borough mayor and confirmed by the borough assembly. Prior to appointing an applicant the mayor shall solicit applicant recommendations from the service area board. [ELECTED BY THE QUALIFIED VOTERS OF THE SERVICE AREA IN THE MANNER PROVIDED IN THE BOROUGH ELECTION CODE AND KPB 16.04.065 AS NOW ENACTED OR MAY BE HEREINAFTER
15 16 17 18 19 20 21 22 23		16.50.030. Board of directors. There is established a board of directors for oversight of the operations of the Seward-Bear Creek Flood Service Area composed of seven members who shall be appointed by the borough mayor and confirmed by the borough assembly. Prior to appointing an applicant the mayor shall solicit applicant recommendations from the service area board. [ELECTED BY THE QUALIFIED VOTERS OF THE SERVICE AREA IN THE MANNER PROVIDED IN THE BOROUGH ELECTION CODE AND KPB 16.04.065 AS NOW ENACTED OR MAY BE HEREINAFTER AMENDED. BOARD SEATS TO BE FILLED AT THE FIRST ELECTION OF BOARD
15 16 17 18 19 20 21 22 23 24		16.50.030. Board of directors. There is established a board of directors for oversight of the operations of the Seward-Bear Creek Flood Service Area composed of seven members who shall be appointed by the borough mayor and confirmed by the borough assembly. Prior to appointing an applicant the mayor shall solicit applicant recommendations from the service area board. [ELECTED BY THE QUALIFIED VOTERS OF THE SERVICE AREA IN THE MANNER PROVIDED IN THE BOROUGH ELECTION CODE AND KPB 16.04.065 AS NOW ENACTED OR MAY BE HEREINAFTER AMENDED. BOARD SEATS TO BE FILLED AT THE FIRST ELECTION OF BOARD MEMBERS SHALL BE STAGGERED AS FOLLOWS: SEATS A AND D FOR ONE YEAR;

1 D, E, and G shall be filled by residents of the area outside the city limits of the 2 City of Seward and inside the service area boundaries. [NOTWITHSTANDING 3 PROVISIONS OF KPB 16.04.060, THE FIRST BOARD SHALL BE APPOINTED BY THE 4 MAYOR AND CONFIRMED BY THE ASSEMBLY FOR ONE-YEAR TERMS.] 5

6

16.50.050. Board-Election of officers.

. . .

7 At the first regular meeting following certification of the regular borough 8 election by the assembly, and annually thereafter, the board shall elect by majority vote of the board members, and from the board members, a chairman 9 and such other officers as the board shall determine to be desirable who shall 10 hold office until successors are elected. 11

12 16.50.060. Board-Terms of office.

13 Each member of the board of directors shall be appointed [ELECTED] for a term of three years and shall serve thereafter until his or her successor has been 14 15 appointed [ELECTED], qualified and sworn to assume the duties of the office, 16 EXCEPT THAT THE FIRST BOARD SHALL CONTAIN MEMBERS ELECTED FOR LESSER 17 PERIODS AS DESIGNATED IN THE DOCUMENTS SETTING UP THE ELECTION TO 18 PROVIDE FOR STAGGERED TERMS AND AS PROVIDED IN KPB 16.50.030]. Applicants shall file for appointment to Seats A through G for staggered terms 19 20 of three years. Board members shall be appointed based on their familiarity with 21 the functions of the service area and financial and budgetary management 22 capabilities.

23 16.50.070. Board-Vacancies-Created when.

24 Vacancies on the board are created <u>under the following conditions and upon</u> 25 declaration of vacancy by the board [IF A MEMBER]:

1	A. If no applicant files for appointment to a seat which is to be filled or if a
2	successful applicant fails to qualify or take office within 30 days after his or
3	her appointment; [FAILS TO QUALIFY OR TAKE OFFICE WITHIN 30 DAYS AFTER
4	HIS OR HER ELECTION OR APPOINTMENT;]
5	B. If a member [I]is physically absent from the service area for a 90-day
6	period, unless excused by the board;
7	C. If a member [C]changes his or her residency for a period longer than 60 days
8	to a location outside of the jurisdiction from which the board is appointed
9	[ELECTED];
10	D. If a member [R]resigns and his or her resignation is accepted;
11	E. If a member [I] is physically or mentally unable to perform the duties of his
12	or her office;
13	F. <u>If a member [M]m</u> isses three consecutive regular meetings unless excused;
14	or
15	C. If a member III is convicted of a falency on of an offense involving a violation
15	G. <u>If a member [I]is convicted of a felony or of an offense involving a violation</u> of his or her oath of office.
16	of his of her oath of office.
17	H. If a member [I]is removed from office pursuant to a recall election.
18	16.50.080. Board—Vacancies—Filling.
19	Vacancies on the board shall be filled by appointment by the mayor and
20	confirmation by the assembly. [MAJORITY VOTE OF THE REMAINING BOARD UNTIL
21	THE NEXT REGULAR ELECTION OF THE BOROUGH AT WHICH TIME A NEW MEMBER
22	SHALL BE ELECTED]. The appointment shall be to fill the unexpired term or for a

13-year term if no unexpired term remains. The clerk shall provide at least2twenty-one days' advance public notice before [FILLING] the vacancy is filled.3Public notice may be provided by publication through print or broadcast media,4posting at the primary service area office or at the borough administration5building, and such other publication as [THE SERVICE AREA BOARD] deemed[S]6appropriate.

- ...
- 8 SECTION 10. The following sections KPB Chapter 16.55 Seldovia Recreational Service
 9 Area are amended as follows:
- 10

11

7

16.55.030. Board of directors.

. . .

. . .

12 There is established a board of directors for oversight of the operations of the 13 Seldovia Recreational Service Area composed of five members who, except as 14 provided below, shall be appointed by the borough mayor and confirmed by the borough assembly. Prior to appointing an applicant the mayor shall solicit 15 applicant recommendations from the service area board. [ELECTED BY THE 16 17 OUALIFIED VOTERS OF THE SERVICE AREA IN THE MANNER PROVIDED IN THE 18 BOROUGH ELECTION CODE AND KPB 16.04.065 AS NOW ENACTED OR MAY BE 19 HEREINAFTER AMENDED.] Notwithstanding the provisions of KPB 16.04.060, the 20 first board shall be appointed by the mayor and confirmed by the assembly for 21 terms expiring upon certification of the regular election held in October 2012. 22 Board seats to be filled at the first appointment [ELECTION] of board members 23 shall be staggered as follows: Seats A and D for one year; seats B and E for two 24 years; and seat C for three years.

25

Kenai Peninsula Borough, Alaska <u>New Text Underlined;</u> [DELETED TEXT BRACKETED] Ordinance 2012-07 Sub Page 23 of 39

16.55.050. Board—Election of officers.

At the first regular meeting following certification of the <u>regular borough</u> election by the assembly, and annually thereafter, the board shall elect by majority vote of the board members, and from the board members, a chairperson and such other officers as the board shall determine to be desirable who shall hold office until successors are elected.

7

1

2

3

4

5

6

17

16.55.060. Board-Terms of office.

8 Each member of the board of directors shall be appointed [ELECTED] for a term 9 of three years and shall serve thereafter until his or her successor has been appointed [ELECTED], qualified and sworn to assume the duties of the office. 10 except that the first appointed [ELECTED] board shall contain members 11 appointed [ELECTED] for lesser periods described in KPB 16.55.030. Thereafter, 12 applicants shall file for appointment to Seats A through E for staggered terms of 13 three years. Board members shall be appointed based on their familiarity with 14 the functions of the service area and financial and budgetary management 15 capabilities. 16

16.55.070. Board—Vacancies—Created when.

Vacancies on the board are created <u>under the following conditions and upon</u> declaration of vacancy by the board if a member:

20(a)If no candidate files for appointment to a seat which is to be filled or if a21successful applicant fails to qualify or take office within 30 days after his22or her appointment; [FAILS TO QUALIFY OR TAKE OFFICE WITHIN 30 DAYS23AFTER HIS OR HER ELECTION OR APPOINTMENT;]

1	(b) <u>I</u>	f a member [I]is physically absent from the service area for a 90-day
2	p	eriod, unless excused by the board;
3	(c) <u>I</u>	a member [C]changes his or her residency for a period longer than 60
4	d	ays to a location outside of the jurisdiction from which the board is
5	<u>a</u>	ppointed [ELECTED];
6	(d) <u>If</u>	a member [R]resigns and his or her resignation is accepted;
7	(e) <u>If</u>	a member [I] is physically or mentally unable to perform the duties of
8	h	is or her office;
9	(f) <u>If</u>	a member [M]misses three consecutive regular meetings unless excused;
10	O	ſ
11	·•· –	<u>`a member</u> [I]is convicted of a felony or of an offense involving a
12	V	iolation of his or her oath of office.
13	16.55.0	80. Board—Vacancies—Filling.
14	Vacanc	ies on the board shall be filled by appointment by the mayor and
15	confirm	nation by the assembly. [MAJORITY VOTE OF THE REMAINING BOARD
16	UNTIL 7	THE NEXT REGULAR ELECTION OF THE BOROUGH AT WHICH TIME A NEW
17	MEMBE	R SHALL BE ELECTED]. The appointment shall be to fill the unexpired
18	term or	for a 3-year term if no unexpired term remains. The clerk shall provide
19	at least	twenty-one days' advance public notice before [FILLING] the vacancy \underline{is}
20	<u>filled</u> . I	Public notice may be provided by publication through print or broadcast
21	media,	posting at the primary service area office or at the borough
22	admini	stration building, and such other publication as [THE SERVICE AREA
23	BOARD	deem <u>ed[</u> S] appropriate.
24		

1	SECTION 11.	The following sections in KPB Chapter 16.60 Anchor Point Fire and
2		Emergency Service Area are amended as follows:
3		•••
4		16.60.020. Board of directors.
5		(a) There is established a board of directors for the Anchor Point Fire and
6		Emergency Medical Service Area composed of 5 members who shall be
7		appointed by the borough mayor and confirmed by the borough assembly.
8		Prior to appointing an applicant the mayor shall solicit applicant
9		recommendations from the service area board. [NOMINATED AND ELECTED
10		BY THE QUALIFIED VOTERS OF THE SERVICE AREA IN THE MANNER PROVIDED
11		FOR CANDIDATES FOR THE ASSEMBLY IN THIS CODE, EXCEPT THAT
12		M]Members of the board shall be residents of the borough within the
13		service area.
14		(b) The board shall meet periodically at regular and special meetings called by
15		the board. All meetings shall be open to the public as provided by law.
16		
17		16.60.030. Terms and qualifications.
18		Board of directors members shall be appointed for a term of three years and
19		shall serve thereafter until a successor has been appointed, qualified and sworn
20		to assume the duties of office. Applicants shall file for appointment to Seats A
21		through E for staggered terms of three years. Board members shall be appointed
22		based on their familiarity with the functions of the service area and financial and
23		budgetary management capabilities. [A MEMBER OF THE BOARD OF DIRECTORS
24		SHALL BE ELECTED FOR A TERM OF 3 YEARS, AND SHALL SERVE UNTIL HIS
25		SUCCESSOR HAS BEEN ELECTED AND SWORN TO ASSUME THE DUTIES OF THE

1	OFFICE, EXCEPT THAT THE FIRST BOARD SHALL CONTAIN STAGGERED TERMS AS
2	DESIGNATED IN THE RESOLUTION PROVIDING FOR THE ELECTION.]
3	•••
4	16.60.050. Board—Election of officers and quorum.
5	
6 7	 A. <u>Three</u> [3] members of the board shall constitute a quorum; however, any action shall require the affirmative vote of <u>three</u> [3] board members.
0	
8	B. At the first regular meeting following certification of the <u>regular borough</u>
9 10	election by the assembly, and annually thereafter, the board shall elect by majority vote of the board members, and from the board members, a chair
10	and such other officers as the board deems to be desirable. These officers
12	shall hold office until their successors are elected.
12	shall hold office that their successors are elected.
13	16.60.060. Board—Vacancies.
14	A. Vacancies on the board are created under the following conditions and
15	upon a declaration of vacancy by the board [IF A MEMBER]:
16	1. If no applicant files for appointment to a seat which is to be filled or if a
17	successful applicant [F]fails to qualify or to take office within 30 days
18	after appointment;
19	2. If a member [I]is physically absent from the service area for a 90-day
20	period unless excused by the board;
21	3. <u>If a member</u> [R] <u>r</u> esigns;
22	4. If a member [I] is physically or mentally unable to perform the duties of
23	his office, as determined by a majority vote of the board;

1		5. <u>If a member [I]is removed from office;</u>
2 3		 If a member [M]misses 3 consecutive regular meetings unless excused by the board;
4 5		7. <u>If a member</u> [I] <u>is</u> convicted of a felony or an offense involving a violation of his oath of office.
6		B. Vacancies on the board shall be filled by appointment by the mayor and
7		confirmation by the assembly. [MAJORITY VOTE OF THE REMAINING BOARD
8		UNTIL THE NEXT REGULAR ELECTION OF THE BOROUGH AT WHICH TIME A
9		NEW MEMBER SHALL BE ELECTED]. The appointment shall be to fill the
10		unexpired term or for a 3-year term if no unexpired term remains. The clerk
11		shall provide at least twenty-one days' advance public notice before
12		[FILLING] the vacancy is filled. Public notice may be provided by
13		publication through print or broadcast media, posting at the primary service
14		area office or at the borough administration building, and such other
15		publication as [THE SERVICE AREA BOARD] deemed[S] appropriate.
16		•••
17	SECTION 12.	The following sections of KPB Chapter 16.70 Nikiski Senior Service Area
18		are amended as follows:
19		
19 20		 1670.020 Doord Established Momborshin
20		16.70.030. Board—Established—Membership.
21		There is established a board of directors for the Nikiski Senior Service Area
22		composed of five members who are appointed by the borough mayor and
23		confirmed by the borough assembly. Prior to appointing an applicant the mayor
24		shall solicit applicant recommendations from the service area board. [ELECTED

.

BY THE VOTERS IN THE SERVICE AREA IN THE MANNER SET OUT IN THE BOROUGH ELECTIONS CODE.] Board members shall be qualified voters of the borough and residents of the Nikiski Senior Service Area.

3 4

5

6

7

8

9

10

1

2

16.70.050. Board—Election of officers.

At the first regular meeting following certification of the <u>regular borough</u> election by the assembly, and annually thereafter, the board shall elect by majority vote of the board members a chair and such other officers as the board shall determine to be desirable who shall hold office until successors are elected.

11 **16.70.060.** Board—Term of office.

. . .

12 Board of directors members shall be appointed [ELECTED] for a term of three 13 vears and shall serve thereafter until a successor has been appointed [ELECTED], qualified and sworn to assume the duties of office[; EXCEPT THAT THE FIRST 14 BOARD SHALL CONTAIN MEMBERS ELECTED FOR LESS PERIODS TO PROVIDE FOR 15 STAGGERED TERMS. CANDIDATES] Applicants shall file for appointment 16 [ELECTION] to Seats A through E for staggered terms of three years. Board 17 members shall be appointed based on their familiarity with the functions of the 18 service area and financial and budgetary management capabilities. 19

20 16.70.070. Board—Vacancies created when—Filling vacancies.

- 21A. Vacancies on the board are created <u>under the following conditions and</u> upon22declaration of vacancy by the board:
- 231. If no applicant [CANDIDATE] files for appointment [ELECTION] to a seat24which is to be filled [AT SAID ELECTION]; or if a successful applicant

1	[CANDIDATE] fails to qualify or take office within 30 days after his/her
2	[ELECTION OR] appointment;
3	2. If a member is physically absent from the service area for a 90-day period,
4	unless excused by the board;
_	
5	3. If a member changes his or her residency for a period longer than 60 days
6	to a location outside the service area;
7	4. If a member resigns, and his/her resignation is accepted;
1	4. If a member resigns, and mis/ner resignation is accepted,
8	5. If a member is physically or mentally unable to perform the duties of
9	office;
10	6. If a member misses three consecutive regular meetings unless excused; or
11	7. If a member is convicted of a felony or of an offense involving a violation
12	of his or her oath of office.
13	B. Vacancies on the board shall be filled by appointment by the mayor and
14	confirmation by the assembly. [MAJORITY VOTE OF THE REMAINING BOARD
15	UNTIL THE NEXT REGULAR ELECTION OF THE BOROUGH AT WHICH TIME A NEW
16	MEMBER SHALL BE ELECTED]. The appointment shall be to fill the unexpired
17	term or for a 3-year term if no unexpired term remains. The clerk shall
18	provide at least twenty-one days' advance public notice before [FILLING] the
19	vacancy is filled. Public notice may be provided by publication through print
20	or broadcast media, posting at the primary service area office or at the
21	borough administration building, and such other publication as [THE SERVICE
22	AREA BOARD] deemed[S] appropriate.
23	····

1	SECTION 13.	That a ballot proposition shall be placed before the voters of the Central Kenai
2		Peninsula Hospital Service Area at the regular election to be held on October
3		2, 2012, to read as follows:
·		DD OD OSITION NO
4		PROPOSITION NO.
5		Shall Section 1 of Ordinance 2012-07 providing that the Central Kenai
6		Peninsula Hospital Service Area board members be appointed instead
7		of elected by the service area voters be approved?
8		YES [A YES vote will change the code to provide that all Central
9		Kenai Peninsula Hospital Service Area board members shall
10		be appointed.]
11		NO [A NO vote will leave the code unchanged, providing for the
12		election of members to this service area board.]
13	SECTION 14.	That a ballot proposition shall be placed before the voters of the Nikiski Fire
14		Service Area at the regular election to be held on October 2, 2012, to read as
15		follows:
10		DD OD OUTION NO
16		PROPOSITION NO.
17		Shall Section 2 of Ordinance 2012-07 providing that the Nikiski Fire
18		Service Area board members be appointed instead of elected by the
19		service area voters be approved?
20		YES [A YES vote will change the code to provide that all Nikiski
21		Fire Service Area board members shall be appointed.]
22		NO [A NO vote will leave the code unchanged, providing for the
23		election of members to this service area board.]

1	SECTION 15.	That a ballot proposition shall be placed before the voters of the North
2		Peninsula Recreation Service Area at the regular election to be held on
3		October 2, 2012, to read as follows:
4		PROPOSITION NO.
5		Shall Section 3 of Ordinance 2012-07 providing that the North
6		Peninsula Recreation Service Area board members be appointed
7		instead of elected by the service area voters be approved?
8		YES [A YES vote will change the code to provide that all North
9		Peninsula Recreation Service Area board members shall be
10		appointed.]
11		NO [A NO vote will leave the code unchanged, providing for the
12		election of members to this service area board.]
	ODOTION 1	That a ballot proposition shall be placed before the voters of the Kachemak
13	SECTION 16.	That a barret proposition share of proceed office and south of the south of the south
13 14	SECTION 16.	Emergency Service Area at the regular election to be held on October 2, 2012,
	SECTION 16.	
14 15	SECTION 16.	Emergency Service Area at the regular election to be held on October 2, 2012, to read as follows:
14	SECTION 16.	Emergency Service Area at the regular election to be held on October 2, 2012,
14 15	SECTION 16.	Emergency Service Area at the regular election to be held on October 2, 2012, to read as follows:
14 15 16	SECTION 16.	Emergency Service Area at the regular election to be held on October 2, 2012, to read as follows: <u>PROPOSITION NO.</u>
14 15 16 17	SECTION 16.	Emergency Service Area at the regular election to be held on October 2, 2012, to read as follows: <u>PROPOSITION NO.</u> Shall Section 4 of Ordinance 2012-07 providing that the Kachemak
14 15 16 17 18	SECTION 16.	Emergency Service Area at the regular election to be held on October 2, 2012, to read as follows: PROPOSITION NO. Shall Section 4 of Ordinance 2012-07 providing that the Kachemak Emergency Service Area board members be appointed instead of
14 15 16 17 18	SEC HON 16.	Emergency Service Area at the regular election to be held on October 2, 2012, to read as follows: PROPOSITION NO. Shall Section 4 of Ordinance 2012-07 providing that the Kachemak Emergency Service Area board members be appointed instead of
14 15 16 17 18 19	SEC HON 16.	Emergency Service Area at the regular election to be held on October 2, 2012, to read as follows: PROPOSITION NO. Shall Section 4 of Ordinance 2012-07 providing that the Kachemak Emergency Service Area board members be appointed instead of elected by the service area voters be approved?
14 15 16 17 18 19 20	SEC HON 16.	Emergency Service Area at the regular election to be held on October 2, 2012, to read as follows: PROPOSITION NO. Shall Section 4 of Ordinance 2012-07 providing that the Kachemak Emergency Service Area board members be appointed instead of elected by the service area voters be approved? YES [A YES vote will change the code to provide that all
14 15 16 17 18 19 20 21	SECTION 16.	Emergency Service Area at the regular election to be held on October 2, 2012, to read as follows: PROPOSITION NO. Shall Section 4 of Ordinance 2012-07 providing that the Kachemak Emergency Service Area board members be appointed instead of elected by the service area voters be approved? YES [A YES vote will change the code to provide that all Kachemak Emergency Service Area board members shall be

1	SECTION 17.	That a ballot proposition shall be placed before the voters of the South Kenai
2		Hospital Service Area at the regular election to be held on October 2, 2012, to
3		read as follows:
4		PROPOSITION NO.
5		Shall Section 5 of Ordinance 2012-07 providing that the South Kenai
6		Hospital Service Area board members be appointed instead of elected
7		by the service area voters be approved?
8		YES [A YES vote will change the code to provide that all South
9		Kenai Hospital Service Area board members shall be
10		appointed.]
11		NO [A NO vote will leave the code unchanged, providing for the
12		election of members to this service area board.]
13	SECTION 18.	That a ballot proposition shall be placed before the voters of the Bear Creek
14		Fire Service Area at the regular election to be held on October 2, 2012, to read
15		as follows:
16		PROPOSITION NO.
17		Shall Section 6 of Ordinance 2012-07 providing that the Bear Creek
18		Fire Service Area board members be appointed instead of elected by
19		the service area voters be approved?
20		YES [A YES vote will change the code to provide that all Bear
21		Creek Fire Service Area board members shall be appointed.]
22		NO [A NO vote will leave the code unchanged, providing for the
23		election of members to this service area board.]

1	SECTION 19.	That a ballot proposition shall be placed before the voters of the Central
2		Emergency Service Area at the regular election to be held on October 2, 2012,
3		to read as follows:
4		PROPOSITION NO.
5		Shall Section 7 of Ordinance 2012-07 providing that the Central
6		Emergency Service Area board members be appointed instead of
7		elected by the service area voters be approved?
8		YES [A YES vote will change the code to provide that all Central
9		Emergency Service Area board members shall be appointed.]
10		NO [A NO vote will leave the code unchanged, providing for the
11		election of members to this service area board.]
12 13 14	SECTION 20.	That a ballot proposition shall be placed before the voters of the Central Peninsula Emergency Medical Service Area at the regular election to be held on October 2, 2012, to read as follows:
15		PROPOSITION NO.
16		Shall Section 8 of Ordinance 2012-07 providing that the Central
17		Peninsula Emergency Medical Service Area board members be
18		appointed instead of elected by the service area voters be approved?
19		YES [A YES vote will change the code to provide that all Central
20		Peninsula Emergency Medical Service Area board members
20 21		shall be appointed.]
22		NO [A NO vote will leave the code unchanged, providing for the
23		election of members to this service area board.]

1	SECTION 21.	That a ballot p	proposition shall be placed before the voters of the Seward-Bear
2		Creek Flood	Service Area at the regular election to be held on October 2,
3		2012, to read a	as follows:
4			PROPOSITION NO.
5		Shall Section	9 of Ordinance 2012-07 providing that the Seward-Bear
6		Creek Flood	Service Area board members be appointed instead of
7		elected by the	service area voters be approved?
8 9		YES	[A YES vote will change the code to provide that all Seward- Bear Creek Flood Service Area board members shall be
10			appointed.]
11		NO	[A NO vote will leave the code unchanged, providing for the
12			election of members to this service area board.]
13	SECTION 22.	That a ballot	proposition shall be placed before the voters of the Seldovia
14			Service Area at the regular election to be held on October 2,
14 15		Recreational S 2012, to read a	Service Area at the regular election to be held on October 2,
			Service Area at the regular election to be held on October 2,
15			Service Area at the regular election to be held on October 2, as follows:
15 16		2012, to read a	Service Area at the regular election to be held on October 2, as follows:
15 16 17		2012, to read a Shall Section	Service Area at the regular election to be held on October 2, as follows: <u>PROPOSITION NO.</u>
15 16 17 18		2012, to read a Shall Section Recreational S	Service Area at the regular election to be held on October 2, as follows: <u>PROPOSITION NO.</u> 10 of Ordinance 2012-07 providing that the Seldovia
15 16 17 18 19		2012, to read a Shall Section Recreational S	Service Area at the regular election to be held on October 2, as follows: <u>PROPOSITION NO.</u> 10 of Ordinance 2012-07 providing that the Seldovia Service Area board members be appointed instead of
15 16 17 18 19		2012, to read a Shall Section Recreational S	Service Area at the regular election to be held on October 2, as follows: <u>PROPOSITION NO.</u> 10 of Ordinance 2012-07 providing that the Seldovia Service Area board members be appointed instead of
15 16 17 18 19 20		2012, to read a Shall Section Recreational S elected by the	Service Area at the regular election to be held on October 2, as follows: <u>PROPOSITION NO.</u> 10 of Ordinance 2012-07 providing that the Seldovia Service Area board members be appointed instead of service area voters be approved?
15 16 17 18 19 20 21		2012, to read a Shall Section Recreational S elected by the	Service Area at the regular election to be held on October 2, as follows: <u>PROPOSITION NO.</u> 10 of Ordinance 2012-07 providing that the Seldovia Service Area board members be appointed instead of service area voters be approved? [A YES vote will change the code to provide that all Seldovia
 15 16 17 18 19 20 21 22 		2012, to read a Shall Section Recreational S elected by the	Service Area at the regular election to be held on October 2, as follows: <u>PROPOSITION NO.</u> 10 of Ordinance 2012-07 providing that the Seldovia Service Area board members be appointed instead of service area voters be approved? [A YES vote will change the code to provide that all Seldovia Recreational Service Area board members shall be

1	SECTION 23.	That a ballot proposition shall be placed before the voters of the Anchor Point
2		Fire and Emergency Service Area at the regular election to be held on October
3		2, 2012, to read as follows:
4		PROPOSITION NO.
5		Shall Section 11 of Ordinance 2012-07 providing that the Anchor
6		Point Fire and Emergency Service Area board members be appointed
7		instead of elected by the service area voters be approved?
8		YES [A YES vote will change the code to provide that all Anchor
9		Point Fire and Emergency Service Area board members shall
10	·	be appointed.]
11		NO [A NO vote will leave the code unchanged, providing for the
12		election of members to this service area board.]
13	SECTION 24.	That a ballot proposition shall be placed before the voters of the Nikiski
13 · 14	SECTION 24.	That a ballot proposition shall be placed before the voters of the Nikiski Senior Service Area at the regular election to be held on October 2, 2012, to
	SECTION 24.	
14	SECTION 24.	Senior Service Area at the regular election to be held on October 2, 2012, to
14	SECTION 24.	Senior Service Area at the regular election to be held on October 2, 2012, to
14 15	SECTION 24.	Senior Service Area at the regular election to be held on October 2, 2012, to read as follows:
14 15	SECTION 24.	Senior Service Area at the regular election to be held on October 2, 2012, to read as follows:
14 15 16	SECTION 24.	Senior Service Area at the regular election to be held on October 2, 2012, to read as follows: <u>PROPOSITION NO.</u>
14 15 16 17	SECTION 24.	Senior Service Area at the regular election to be held on October 2, 2012, to read as follows: PROPOSITION NO. Shall Section 12 of Ordinance 2012-07 providing that the Nikiski
14 15 16 17 18	SECTION 24.	Senior Service Area at the regular election to be held on October 2, 2012, to read as follows: PROPOSITION NO. Shall Section 12 of Ordinance 2012-07 providing that the Nikiski Senior Service Area board members be appointed instead of elected by
14 15 16 17 18	SECTION 24.	Senior Service Area at the regular election to be held on October 2, 2012, to read as follows: PROPOSITION NO. Shall Section 12 of Ordinance 2012-07 providing that the Nikiski Senior Service Area board members be appointed instead of elected by
14 15 16 17 18 19	SECTION 24.	Senior Service Area at the regular election to be held on October 2, 2012, to read as follows: PROPOSITION NO. Shall Section 12 of Ordinance 2012-07 providing that the Nikiski Senior Service Area board members be appointed instead of elected by the service area voters be approved?
14 15 16 17 18 19 20	SECTION 24.	Senior Service Area at the regular election to be held on October 2, 2012, to read as follows: <u>PROPOSITION NO.</u> Shall Section 12 of Ordinance 2012-07 providing that the Nikiski Senior Service Area board members be appointed instead of elected by the service area voters be approved? YES [A YES vote will change the code to provide that all Nikiski
 14 15 16 17 18 19 20 21 	SECTION 24.	Senior Service Area at the regular election to be held on October 2, 2012, to read as follows:

ŗ

- SECTION 25. That Sections 13 through 24 shall become effective immediately upon
 enactment of this ordinance.
- 3 SECTION 26. That Section 1 of this ordinance shall become effective upon certification of
 4 the October 2, 2012 regular election only if the proposition contained in
 5 Section 13 is approved by a majority of voters voting on the question in the
 6 regular election of October 2, 2012.
- 7 SECTION 27. That Section 2 of this ordinance shall become effective upon certification of
 8 the October 2, 2012 regular election only if the proposition contained in
 9 Section 14 is approved by a majority of voters voting on the question in the
 10 regular election of October 2, 2012.
- 11SECTION 28.That Section 3 of this ordinance shall become effective upon certification of12the October 2, 2012 regular election only if the proposition contained in13Section 15 is approved by a majority of voters voting on the question in the14regular election of October 2, 2012.
- 15 SECTION 29. That Section 4 of this ordinance shall become effective upon certification of
 16 the October 2, 2012 regular election only if the proposition contained in
 17 Section 16 is approved by a majority of voters voting on the question in the
 18 regular election of October 2, 2012.
- 19SECTION 30.That Section 5 of this ordinance shall become effective upon certification of20the October 2, 2012 regular election only if the proposition contained in21Section 17 is approved by a majority of voters voting on the question in the22regular election of October 2, 2012.
- SECTION 31. That Section 6 of this ordinance shall become effective upon certification of
 the October 2, 2012 regular election only if the proposition contained in

- 1Section18 is approved by a majority of voters voting on the question in the2regular election of October 2, 2012.
- 3 SECTION 32. That Sections 7 and 8 of this ordinance shall become effective upon
 4 certification of the October 2, 2012 regular election only if the propositions
 5 contained in Sections19 and 20 are approved by a majority of voters voting on
 6 the question in the regular election of October 2, 2012.
- 7 SECTION 33. That Section 9 of this ordinance shall become effective upon certification of
 8 the October 2, 2012 regular election only if the proposition contained in
 9 Section 21 is approved by a majority of voters voting on the question in the
 10 regular election of October 2, 2012.
- SECTION 34. That Section 10 of this ordinance shall become effective upon certification of
 the October 2, 2012 regular election only if the proposition contained in
 Section 22 is approved by a majority of voters voting on the question in the
 regular election of October 2, 2012.
- SECTION 35. That Section 11 of this ordinance shall become effective upon certification of
 the October 2, 2012 regular election only if the proposition contained in
 Section 23 is approved by a majority of voters voting on the question in the
 regular election of October 2, 2012.
- 19SECTION 36.That Section 12 of this ordinance shall become effective upon certification of20the October 2, 2012 regular election only if the proposition contained in21Section 24 is approved by a majority of voters voting on the question in the22regular election of October 2, 2012.

1 ENACTED BY THE ASSEMBLY OF THE KENAI PENINSULA BOROUGH THIS *

2 **DAY OF * 2012.**

ATTEST:

Gary Knopp, Assembly President

Johni Blankenship, Borough Clerk

Yes:

No:

Absent:

KENAI PENINSULA BOROUGH

Kenai Peninsula Borough Assembly

144 North Binkley Street Soldotna, AK 99669 Phone 907-714-2160 Fax 907-714-2388

Gary Knopp, Assembly President Charlie Pierce, Vice President

MEMORANDUM

- TO: Kenai Peninsula Borough Assembly Members
- FROM: Gary Knopp, Assembly President B for H.K. Brent Johnson, Assembly Member B for B. J.
- DATE: May 1, 2012
- **RE:** Ordinance 2012-07 (Knopp/Johnson) Substitute, amending KPB Title 16—Service Areas, to provide for service area board members to be appointed instead of elected if approved by the voters of the service area

It is our belief that Ordinance 2012-07 as proposed by Assembly Member Murphy has merit and should be considered. Although AS 29.35.460 gives the local governing body the authority to change the method by which the boards are established (elected or appointed), we think it is inappropriate for the assembly to limit the rights of the people to select their representation.

We would appreciate your support in sending this question to the voters of the service areas so they can decide how their boards are to be selected.

Introduced by:Redistricting CommitteeDate:04/03/12Hearing:05/01/12Action:Vote:

KENAI PENINSULA BOROUGH ORDINANCE 2012-08

AN ORDINANCE AMENDING THE BOROUGH CODE TO REVISE ASSEMBLY AND SCHOOL BOARD DISTRICT BOUNDARIES AND PROVIDING FOR TRUNCATION OF THE TERM FOR ASSEMBLY SEAT NUMBER 2, KENAI

1	WHEREAS,	in Resolution 2011-045 the assembly declared itself malapportioned and in
2		Ordinance 2011-25 submitted two assembly and school board apportionment
3		plans to the voters; and
4	WHEREAS,	in the October 4, 2011 election, the Kenai Peninsula Borough voters approved an
5		apportionment plan with nine single-member assembly and school board districts
6		with each assembly and school board member elected from one district; and
7	WHEREAS,	in Ordinance 2011-41, the assembly provided for the assembly and school board
8		composition and form of representation that received the most votes as required
9		by AS 29.20.070(d); and
10	WHEREAS,	the assembly must by ordinance adopt the legal descriptions for final assembly
11		and school board districts which comply with equal representation requirements
12		of the United States Constitution; and
13	WHEREAS,	a committee consisting of three assembly members and the borough clerk has
13 14	WHEREAS,	a committee consisting of three assembly members and the borough clerk has recommended assembly and school district boundaries which comply with federal
	WHEREAS,	
14	WHEREAS,	recommended assembly and school district boundaries which comply with federal
14 15	WHEREAS,	recommended assembly and school district boundaries which comply with federal law and are substantially similar to the tentative maps provided to the voters for

- WHEREAS, as the population on the east side of the Kenai Peninsula reduced notably since the 2 2000 census, the western boundary for District 6 has been moved to include the 3 east side of the Sterling area to meet equal representation requirements as well as 4 continuing to include populations with similar economic and social interests; and
- 5 WHEREAS, adjustments are made to the remaining districts to maintain compliance with equal 6 representation standards and continue to include populations with similar 7 economic, cultural, and social interests, and/or to retain consistency with political 8 boundaries; and
- 9 WHEREAS, the committee reviewed and considered whether the proposed changes would 10 impact the voting and equal representation rights of the minority populations in 11 the borough and determined the changes would have no impact largely because 12 the minority populations reside throughout the entire borough; and
- WHEREAS, while there is no clear rule as to whether truncation of terms is required, as a general guideline, if the number of residents in an assembly district increases by more than 10 percent after the boundary change, then truncation is recommended; and
- WHEREAS, the 10 percent change is calculated by determining the number of new individuals
 added to the district population, and dividing that number by the new district
 population;
- WHEREAS, district 2 has changed by more than 10 percent, which means that truncation of
 the terms for that district is recommended; and
- WHEREAS, as the term for the current school board member in district 2 expires in 2012 but
 the assembly member's term for district 2 expires in 2014, there is no need to
 truncate the school board member's term; and

 NOW, THEREFORE, BE IT ORDAINED BY THE ASSEMBLY OF THE KENAI PENINSULA BOROUGH: SECTION 1. That KPB 22.30.010 is revised as follows: A. District No. 1, Kalifornsky, shall be represented by 1 seat, designated Seat 1, described as follows: Commencing at the section corner common to Sections 27, 28, 33 and 34, T5N, R11W; Thence north to the intersection of the section line common to sections 27 and 28, T5N, R11W and the centerline of Unocal Airport Road; Thence southwesterly along Unocal Airport Road to the intersection with centerline of Kalifornsky Beach Road; Thence south along the centerline of Cook Inlet; Thence west to the mean high water line of Cook Inlet; Thence ortherly along the mean high water line to the intersection of the section in the section of the section corner common to sections 7, 8,17 and 18, T5N, R11W; Thence south to the section corner common to sections 17, 18, 19 and 20, T5N, R11W; Thence east to the section corner common to sections 15, 16, 21 and 22, T5N, R11W; Thence east to the section corner of section 15, T5N, R11W; Thence east to the thread of the Kenai River; Thence easterly and northerly along the thread of the Kenai River to the 	1 2	WHEREAS, at its meeting of April 2, 2012, the Kenai Peninsula Borough School Board recommended;
 SECTION 1. That KPB 22.30.010 is revised as follows: A. District No. 1, Kalifornsky, shall be represented by 1 seat, designated Seat 1, described as follows: Commencing at the section corner common to Sections 27, 28, 33 and 34, T5N, R11W; Thence north to the intersection of the section line common to sections 27 and 28, T5N, R11W and the centerline of Unocal Airport Road; Thence southwesterly along Unocal Airport Road to the intersection with centerline of Kalifornsky Beach Road; Thence south along the centerline of Kalifornsky Beach Road to the intersection of the north 1/16 line of Section 1, T4N, R12W; Thence west to the mean high water line of Cook Inlet; Thence easterly to the intersection of the section corner common to sections 20, 7,8,17 and 18, T5N, R11W; Thence easterly to the intersection of the sections 17, 18, 19 and 20, T5N, R11W; Thence east to the section corner common to sections 15, 16, 21 and 22, T5N, R11W; Thence east to the section corner of section 15, T5N, R11W; Thence east to the west ¼ corner of section 15, T5N, R11W; Thence east to the theread of the Kenai River; 	3	NOW, THEREFORE, BE IT ORDAINED BY THE ASSEMBLY OF THE KENAI
6A.District No. 1, Kalifornsky, shall be represented by 1 seat, designated Seat 1, described as follows:8Commencing at the section corner common to Sections 27, 28, 33 and 34, TSN, R11W;10Thence north to the intersection of the section line common to sections 27 and 28, TSN, R11W and the centerline of Unocal Airport Road;12Thence southwesterly along Unocal Airport Road to the intersection with 	4	PENINSULA BOROUGH:
6A.District No. 1, Kalifornsky, shall be represented by 1 seat, designated Seat 1, described as follows:8Commencing at the section corner common to Sections 27, 28, 33 and 34, TSN, R11W;10Thence north to the intersection of the section line common to sections 27 and 28, TSN, R11W and the centerline of Unocal Airport Road;12Thence southwesterly along Unocal Airport Road to the intersection with centerline of Kalifornsky Beach Road;14Thence south along the centerline of Kalifornsky Beach Road to the intersection of the north 1/16 line of Section 1, T4N, R12W;16Thence west to the mean high water line of Cook Inlet;17Thence northerly along the mean high water line to the intersection of the section line common to Sections 7, 18, TSN, R11W;19Thence easterly to the intersection of the section corner common to sections 2021Thence south to the section corner common to sections 17, 18, 19 and 20, TSN, R11W;23Thence east to the section corner common to sections 15, 16, 21 and 22, TSN, R11W;24TSN, R11W;25Thence east to the thread of the Kenai River;		
7described as follows:8Commencing at the section corner common to Sections 27, 28, 33 and 34,9T5N, R11W;10Thence north to the intersection of the section line common to sections 2711and 28, T5N, R11W and the centerline of Unocal Airport Road;12Thence southwesterly along Unocal Airport Road to the intersection with13centerline of Kalifornsky Beach Road;14Thence south along the centerline of Kalifornsky Beach Road to the15intersection of the north 1/16 line of Section 1, T4N, R12W;16Thence west to the mean high water line of Cook Inlet;17Thence northerly along the mean high water line to the intersection of the18section line common to Sections 7, 18, T5N, R11W;19Thence easterly to the intersection of the section corner common to sections207,8,17 and 18, T5N, R11W;21Thence south to the section corner common to sections 17, 18, 19 and 20,22T5N, R11W;23Thence east to the section corner common to sections 15, 16, 21 and 22,24T5N, R11W;25Thence northerly to the west ¼ corner of section 15, T5N, R11W;26Thence east to the thread of the Kenai River;	5	SECTION 1. That KPB 22.30.010 is revised as follows:
8Commencing at the section corner common to Sections 27, 28, 33 and 34,9T5N, R11W;10Thence north to the intersection of the section line common to sections 2711and 28, T5N, R11W and the centerline of Unocal Airport Road;12Thence southwesterly along Unocal Airport Road to the intersection with13centerline of Kalifornsky Beach Road;14Thence south along the centerline of Kalifornsky Beach Road to the15intersection of the north 1/16 line of Section 1, T4N, R12W;16Thence west to the mean high water line of Cook Inlet;17Thence northerly along the mean high water line to the intersection of the18section line common to Sections 7, 18, T5N, R11W;19Thence easterly to the intersection of the section corner common to sections207,8,17 and 18, T5N, R11W;21Thence east to the section corner common to sections 17, 18, 19 and 20,22T5N, R11W;23Thence east to the section corner common to sections 15, 16, 21 and 22,24T5N, R11W;25Thence northerly to the west ¼ corner of section 15, T5N, R11W;26Thence east to the thread of the Kenai River;	6	A. District No. 1, Kalifornsky, shall be represented by 1 seat, designated Seat 1,
9T5N, R11W;10Thence north to the intersection of the section line common to sections 2711and 28, T5N, R11W and the centerline of Unocal Airport Road;12Thence southwesterly along Unocal Airport Road to the intersection with13centerline of Kalifornsky Beach Road;14Thence south along the centerline of Kalifornsky Beach Road to the15intersection of the north 1/16 line of Section 1, T4N, R12W;16Thence west to the mean high water line of Cook Inlet;17Thence northerly along the mean high water line to the intersection of the18section line common to Sections 7, 18, T5N, R11W;19Thence easterly to the intersection of the section corner common to sections207,8,17 and 18, T5N, R11W;21Thence south to the section corner common to sections 17, 18, 19 and 20,22T5N, R11W;23Thence east to the section corner common to sections 15, 16, 21 and 22,24T5N, R11W;25Thence northerly to the west ¼ corner of section 15, T5N, R11W;26Thence east to the thread of the Kenai River;	7	described as follows:
9T5N, R11W;10Thence north to the intersection of the section line common to sections 2711and 28, T5N, R11W and the centerline of Unocal Airport Road;12Thence southwesterly along Unocal Airport Road to the intersection with13centerline of Kalifornsky Beach Road;14Thence south along the centerline of Kalifornsky Beach Road to the15intersection of the north 1/16 line of Section 1, T4N, R12W;16Thence west to the mean high water line of Cook Inlet;17Thence northerly along the mean high water line to the intersection of the18section line common to Sections 7, 18, T5N, R11W;19Thence easterly to the intersection of the section corner common to sections207,8,17 and 18, T5N, R11W;21Thence south to the section corner common to sections 17, 18, 19 and 20,22T5N, R11W;23Thence east to the section corner common to sections 15, 16, 21 and 22,24T5N, R11W;25Thence northerly to the west ¼ corner of section 15, T5N, R11W;26Thence east to the thread of the Kenai River;		
10Thence north to the intersection of the section line common to sections 2711and 28, T5N, R11W and the centerline of Unocal Airport Road;12Thence southwesterly along Unocal Airport Road to the intersection with13centerline of Kalifornsky Beach Road;14Thence south along the centerline of Kalifornsky Beach Road to the15intersection of the north 1/16 line of Section 1, T4N, R12W;16Thence west to the mean high water line of Cook Inlet;17Thence northerly along the mean high water line to the intersection of the18section line common to Sections 7, 18, T5N, R11W;19Thence easterly to the intersection of the section corner common to sections207,8,17 and 18, T5N, R11W;21Thence south to the section corner common to sections 17, 18, 19 and 20,22T5N, R11W;23Thence east to the section corner common to sections 15, 16, 21 and 22,24T5N, R11W;25Thence northerly to the west ¼ corner of section 15, T5N, R11W;26Thence east to the thread of the Kenai River;	8	Commencing at the section corner common to Sections 27, 28, 33 and 34,
11and 28, T5N, R11W and the centerline of Unocal Airport Road;12Thence southwesterly along Unocal Airport Road to the intersection with13centerline of Kalifornsky Beach Road;14Thence south along the centerline of Kalifornsky Beach Road to the15intersection of the north 1/16 line of Section 1, T4N, R12W;16Thence west to the mean high water line of Cook Inlet;17Thence northerly along the mean high water line to the intersection of the18section line common to Sections 7, 18, T5N, R11W;19Thence easterly to the intersection of the section corner common to sections207,8,17 and 18, T5N, R11W;21Thence south to the section corner common to sections 17, 18, 19 and 20,22T5N, R11W;23Thence east to the section corner common to sections 15, 16, 21 and 22,24T5N, R11W;25Thence northerly to the west ¼ corner of section 15, T5N, R11W;26Thence east to the thread of the Kenai River;	9	T5N, R11W;
12Thence southwesterly along Unocal Airport Road to the intersection with13centerline of Kalifornsky Beach Road;14Thence south along the centerline of Kalifornsky Beach Road to the15intersection of the north 1/16 line of Section 1, T4N, R12W;16Thence west to the mean high water line of Cook Inlet;17Thence northerly along the mean high water line to the intersection of the18section line common to Sections 7, 18, T5N, R11W;19Thence easterly to the intersection of the section corner common to sections207,8,17 and 18, T5N, R11W;21Thence south to the section corner common to sections 17, 18, 19 and 20,22T5N, R11W;23Thence east to the section corner common to sections 15, 16, 21 and 22,24T5N, R11W;25Thence northerly to the west ¼ corner of section 15, T5N, R11W;26Thence east to the thread of the Kenai River;	10	Thence north to the intersection of the section line common to sections 27
13centerline of Kalifornsky Beach Road;14Thence south along the centerline of Kalifornsky Beach Road to the15intersection of the north 1/16 line of Section 1, T4N, R12W;16Thence west to the mean high water line of Cook Inlet;17Thence northerly along the mean high water line to the intersection of the18section line common to Sections 7, 18, T5N, R11W;19Thence easterly to the intersection of the section corner common to sections207,8,17 and 18, T5N, R11W;21Thence south to the section corner common to sections 17, 18, 19 and 20,22T5N, R11W;23Thence east to the section corner common to sections 15, 16, 21 and 22,24T5N, R11W;25Thence northerly to the west ¼ corner of section 15, T5N, R11W;26Thence east to the thread of the Kenai River;	11	and 28, T5N, R11W and the centerline of Unocal Airport Road;
14Thence south along the centerline of Kalifornsky Beach Road to the15intersection of the north 1/16 line of Section 1, T4N, R12W;16Thence west to the mean high water line of Cook Inlet;17Thence northerly along the mean high water line to the intersection of the18section line common to Sections 7, 18, T5N, R11W;19Thence easterly to the intersection of the section corner common to sections207,8,17 and 18, T5N, R11W;21Thence south to the section corner common to sections 17, 18, 19 and 20,22T5N, R11W;23Thence east to the section corner common to sections 15, 16, 21 and 22,24T5N, R11W;25Thence northerly to the west ¼ corner of section 15, T5N, R11W;26Thence east to the thread of the Kenai River;	12	Thence southwesterly along Unocal Airport Road to the intersection with
15intersection of the north 1/16 line of Section 1, T4N, R12W;16Thence west to the mean high water line of Cook Inlet;17Thence northerly along the mean high water line to the intersection of the18section line common to Sections 7, 18, T5N, R11W;19Thence easterly to the intersection of the section corner common to sections207,8,17 and 18, T5N, R11W;21Thence south to the section corner common to sections 17, 18, 19 and 20,22T5N, R11W;23Thence east to the section corner common to sections 15, 16, 21 and 22,24T5N, R11W;25Thence northerly to the west ¼ corner of section 15, T5N, R11W;26Thence east to the thread of the Kenai River;	13	centerline of Kalifornsky Beach Road;
16Thence west to the mean high water line of Cook Inlet;17Thence northerly along the mean high water line to the intersection of the18section line common to Sections 7, 18, T5N, R11W;19Thence easterly to the intersection of the section corner common to sections207,8,17 and 18, T5N, R11W;21Thence south to the section corner common to sections 17, 18, 19 and 20,22T5N, R11W;23Thence east to the section corner common to sections 15, 16, 21 and 22,24T5N, R11W;25Thence northerly to the west ¼ corner of section 15, T5N, R11W;26Thence east to the thread of the Kenai River;	14	Thence south along the centerline of Kalifornsky Beach Road to the
17Thence northerly along the mean high water line to the intersection of the18section line common to Sections 7, 18, T5N, R11W;19Thence easterly to the intersection of the section corner common to sections207,8,17 and 18, T5N, R11W;21Thence south to the section corner common to sections 17, 18, 19 and 20,22T5N, R11W;23Thence east to the section corner common to sections 15, 16, 21 and 22,24T5N, R11W;25Thence northerly to the west ¼ corner of section 15, T5N, R11W;26Thence east to the thread of the Kenai River;	15	intersection of the north 1/16 line of Section 1, T4N, R12W;
18section line common to Sections 7, 18, T5N, R11W;19Thence easterly to the intersection of the section corner common to sections207,8,17 and 18, T5N, R11W;21Thence south to the section corner common to sections 17, 18, 19 and 20,22T5N, R11W;23Thence east to the section corner common to sections 15, 16, 21 and 22,24T5N, R11W;25Thence northerly to the west ¼ corner of section 15, T5N, R11W;26Thence east to the thread of the Kenai River;	16	Thence west to the mean high water line of Cook Inlet;
19Thence easterly to the intersection of the section corner common to sections207,8,17 and 18, T5N, R11W;21Thence south to the section corner common to sections 17, 18, 19 and 20,22T5N, R11W;23Thence east to the section corner common to sections 15, 16, 21 and 22,24T5N, R11W;25Thence northerly to the west ¼ corner of section 15, T5N, R11W;26Thence east to the thread of the Kenai River;	17	Thence northerly along the mean high water line to the intersection of the
207,8,17 and 18, T5N, R11W;21Thence south to the section corner common to sections 17, 18, 19 and 20,22T5N, R11W;23Thence east to the section corner common to sections 15, 16, 21 and 22,24T5N, R11W;25Thence northerly to the west ¼ corner of section 15, T5N, R11W;26Thence east to the thread of the Kenai River;	18	section line common to Sections 7, 18, T5N, R11W;
21Thence south to the section corner common to sections 17, 18, 19 and 20,22T5N, R11W;23Thence east to the section corner common to sections 15, 16, 21 and 22,24T5N, R11W;25Thence northerly to the west ¼ corner of section 15, T5N, R11W;26Thence east to the thread of the Kenai River;	19	Thence easterly to the intersection of the section corner common to sections
22T5N, R11W;23Thence east to the section corner common to sections 15, 16, 21 and 22,24T5N, R11W;25Thence northerly to the west ¼ corner of section 15, T5N, R11W;26Thence east to the thread of the Kenai River;	20	7,8,17 and 18, T5N, R11W;
23Thence east to the section corner common to sections 15, 16, 21 and 22,24T5N, R11W;25Thence northerly to the west ¼ corner of section 15, T5N, R11W;26Thence east to the thread of the Kenai River;	21	Thence south to the section corner common to sections 17, 18, 19 and 20,
 T5N, R11W; Thence northerly to the west ¼ corner of section 15, T5N, R11W; Thence east to the thread of the Kenai River; 	22	T5N, R11W;
 Thence northerly to the west ¼ corner of section 15, T5N, R11W; Thence east to the thread of the Kenai River; 	23	Thence east to the section corner common to sections 15, 16, 21 and 22,
26 Thence east to the thread of the Kenai River;	24	T5N, R11W;
	25	Thence northerly to the west ¹ / ₄ corner of section 15, T5N, R11W;
27 Thence easterly and northerly along the thread of the Kenai River to the	26	Thence east to the thread of the Kenai River;
	27	Thence easterly and northerly along the thread of the Kenai River to the
28 confluence of Beaver Creek;	28	confluence of Beaver Creek;

Thence northeasterly along the thread of Beaver Creek to the range line
common to section 36, T6N, R11W and section 31, T6N, R10W;
Thence south along the range line to the south 1/16 corner of Section 31,
T6N, R10W;
Thence east along the south 1/16 line to the intersection of Sections 31, 32,
T6N, R10W;
Thence south along the section line to the section corner common to Sections
5, 6, 7, 8, T5N, R10W;
Thence east to the 1/4 corner common to Sections 5, 8, T5N, R10W;
Thence south to the center 1/4 corner of Section 8, T5N, R10W;
Thence west to the center west 1/16 of Section 8, T5N, R10W;
Thence south to the southwest 1/16 corner of Section 8, T5N, R10W;
Thence west to the centerline of the Kenai Spur Highway;
Thence southerly along centerline of the Kenai Spur Highway to the
centerline of the intersection of Sport Lake Road;
Thence east along Sport Lake Road to the centerline of Moser Road also
being a section line common to Sections 20, 21, T5N, R10W;
Thence south to the intersection of the centerline of the Alaska Natural Gas
Pipeline right-of-way;
Thence westerly along the pipeline centerline right-of-way to the centerline
of Delta Avenue;
Thence westerly along the centerline of Delta Avenue to the centerline of
Gibson Blvd;
Thence south along centerline of Gibson Blvd to the centerline of Kilowatt
Avenue;
Thence westerly along the centerline of Kilowatt Avenue to the centerline of
the Kenai Spur Highway;
Thence southerly along the centerline of the Kenai Spur Highway to the
north 1/16 line of Section 29, T5N, R10W;
Thence west along the north 1/16 line to the intersection of the thread of the
Kenai River;

1		Thence southwesterly along the thread of the Kenai River to the section line
2		common to Sections 25, 36, T5N, R11W;
3		Thence west along said section line to section corner common to Sections 25,
4		26, 35, 36, T5N, R11W;
5		Thence south to the section corner common to Sections 35, 36, T5N, R11W
6		and the township line common to T4N & T5N;
7		Thence west along said township line to the point of beginning, and all being
8		within the Seward Meridian, Alaska.
9	B.	District No. 2, Kenai, shall be represented by 1 seat, designated Seat 2,
10		described as follows:
11		Commencing at the 1/4 corner common to Sections 13, 24, T6N, R11W;
12		Thence west to the 1/4 corner common to Sections 17, 20, T6N, R11W;
13		Thence south to the center 1/4 corner of Section 29, T6N, R11W;
14		Thence west to the center 1/4 corner of Section 25, T6N, R12W;
15		Thence north to the 1/4 corner common to Sections 24, 25, T6N, R12W;
16		Thence west to the intersection of the mean high water line of Cook Inlet;
17		Thence southerly along the mean high water line to the intersection of the
18		section line common to Sections 7, 18, T5N, R11W;
19		Thence easterly to the intersection of the section corner common to sections
20		7,8,17 and 18, T5N, R11W;
21		Thence south to the section corner common to sections 17, 18, 19 and 20,
22		T5N, R11W;
23		Thence east to the section corner common to sections 15, 16, 21 and 22,
24		T5N, R11W;
25		Thence northerly to the west ¹ / ₄ corner of section 15, T5N, R11w;
26		Thence east to the thread of the Kenai River;
27		Thence easterly and northerly along the thread of the Kenai River to the
28		confluence of Beaver Creek;
29		Thence northeasterly along the thread of Beaver Creek to the range line
30		common to section 36, T6N, R11W and section 31, T6N, R10W;

1		Thence north along said range line to the 1/4 corner common to Section 24,
2		T6N, R11W and Section 19, T6N, R10W;
3		Thence west to the center 1/4 corner of Section 24, T6N, R11W;
4		Thence north to the point of beginning, and all being within the Seward
5		Meridian, Alaska.
6	C.	District No. 3, Nikiski, shall be represented by 1 seat, designated Seat 3,
7		described as follows:
8		District No. 3, Nikiski, Area 1
9		Commencing at the 1/4 corner common to Sections 13, 24, T6N, R11W;
10		Thence west to the 1/4 corner common to Sections 17, 20, T6N, R11W;
11		Thence south to the center 1/4 corner of Section 29, T6N, R11W;
12		Thence west to the center 1/4 corner of Section 25, T6N, R12W;
13		Thence north to the 1/4 corner common to Sections 24, ,25, T6N, R12W;
14		Thence west to the intersection of the mean high water line of Cook Inlet;
15		Thence northeasterly along the mean high water line of Cook Inlet to the
16		thread of Burnt Island Creek;
17		Thence southeasterly along the thread of Burnt Island Creek to the
18		intersection of the Alaska Natural Gas Pipeline right-of-way centerline;
19		Thence southwesterly along the Alaska Natural Gas Pipeline right-of-way
20		centerline to the intersection of the section line common to Section 6, T5N,
21		R7W and Section 1, T5N, R8W;
22		Thence north to the southeast corner of T6N, R8W;
23		Thence west to the southeast corner of T6N, R9W;
24		Thence north to the 1/4 corner common to Section 31, T6N, R8W and
25		Section 36, T6N, R9W;
26		Thence east to the 1/4 corner common to Sections 31, 32, T6N, R8W;
27		Thence north to the section corner common to Sections 31, 32, 30, 29, T6N,
28		R8W;
29		Thence east to the 1/4 corner common to Sections 29, 32, T6N, R8W;

1	Thence north to the center 1/4 corner of Section 20, T6N, R8W;
2	Thence west to the centerline of Swanson River Road;
3	Thence southerly along Swanson River Road centerline to the section corner
4	common to Sections 1, 2, T5N, R9W and Sections 35, 36, T6N, R9W;
5	Thence west to the section corner common to Sections 5, 6, T5N, R10W and
6	Sections 31, 32, T6N, R10W;
7	Thence north to the south 1/16 corner common to Sections 31, 32, T6N,
8	R10W;
9	Thence west to the south 1/16 corner common to Section 31, T6N, R10W
10	and Section 36, T6N, R11W;
11	Thence north to the 1/4 corner common to Section 19, T6N, R10W and
12	Section 24, T6N, R11W;
13	Thence west to the center 1/4 corner of Section 24, T6N, R11W;
14	Thence north to the point of beginning, and all being within the Seward
15	Meridian, Alaska.
16	District No. 3, Nikiski, Area 2
16 17	District No. 3, Nikiski, Area 2 Commencing at the northeast corner of T13N, R10W;
17	Commencing at the northeast corner of T13N, R10W;
17 18	Commencing at the northeast corner of T13N, R10W; Thence south along the range line to the mean high water line of Cook Inlet;
17 18 19	Commencing at the northeast corner of T13N, R10W; Thence south along the range line to the mean high water line of Cook Inlet; Thence southeasterly along the mean high water line of Cook Inlet to the
17 18 19 20	Commencing at the northeast corner of T13N, R10W; Thence south along the range line to the mean high water line of Cook Inlet; Thence southeasterly along the mean high water line of Cook Inlet to the intersection of Lake Clark National Park and the mean high water line of
17 18 19 20 21	Commencing at the northeast corner of T13N, R10W; Thence south along the range line to the mean high water line of Cook Inlet; Thence southeasterly along the mean high water line of Cook Inlet to the intersection of Lake Clark National Park and the mean high water line of Chinitna Bay;
17 18 19 20 21 22	Commencing at the northeast corner of T13N, R10W; Thence south along the range line to the mean high water line of Cook Inlet; Thence southeasterly along the mean high water line of Cook Inlet to the intersection of Lake Clark National Park and the mean high water line of Chinitna Bay; Thence northwesterly along the boundary of Lake Clark National Park to
17 18 19 20 21 22 23	Commencing at the northeast corner of T13N, R10W; Thence south along the range line to the mean high water line of Cook Inlet; Thence southeasterly along the mean high water line of Cook Inlet to the intersection of Lake Clark National Park and the mean high water line of Chinitna Bay; Thence northwesterly along the boundary of Lake Clark National Park to intersection of range line common to R25W and R26W;
17 18 19 20 21 22 23 24	Commencing at the northeast corner of T13N, R10W; Thence south along the range line to the mean high water line of Cook Inlet; Thence southeasterly along the mean high water line of Cook Inlet to the intersection of Lake Clark National Park and the mean high water line of Chinitna Bay; Thence northwesterly along the boundary of Lake Clark National Park to intersection of range line common to R25W and R26W; Thence north to northwest corner of T1S, R25W;
17 18 19 20 21 22 23 24 25	Commencing at the northeast corner of T13N, R10W; Thence south along the range line to the mean high water line of Cook Inlet; Thence southeasterly along the mean high water line of Cook Inlet to the intersection of Lake Clark National Park and the mean high water line of Chinitna Bay; Thence northwesterly along the boundary of Lake Clark National Park to intersection of range line common to R25W and R26W; Thence north to northwest corner of T1S, R25W; Thence east to the southwest corner of T1N, R24W;
17 18 19 20 21 22 23 24 25 26	Commencing at the northeast corner of T13N, R10W; Thence south along the range line to the mean high water line of Cook Inlet; Thence southeasterly along the mean high water line of Cook Inlet to the intersection of Lake Clark National Park and the mean high water line of Chinitna Bay; Thence northwesterly along the boundary of Lake Clark National Park to intersection of range line common to R25W and R26W; Thence north to northwest corner of T1S, R25W; Thence east to the southwest corner of T1N, R24W; Thence north to the northwest corner of T4N, R24W;
17 18 19 20 21 22 23 24 25 26 27	Commencing at the northeast corner of T13N, R10W; Thence south along the range line to the mean high water line of Cook Inlet; Thence southeasterly along the mean high water line of Cook Inlet to the intersection of Lake Clark National Park and the mean high water line of Chinitna Bay; Thence northwesterly along the boundary of Lake Clark National Park to intersection of range line common to R25W and R26W; Thence north to northwest corner of T1S, R25W; Thence east to the southwest corner of T1N, R24W; Thence north to the northwest corner of T4N, R24W; Thence east to the southwest corner of T5N, R23W;

1		Thence north to the northeast corner of T12N, R24W;
2		Thence west to the southeast corner of T13N, R24W;
3		Thence north to the northeast corner of T15N, R24W;
4		Thence east to the northeast corner T15N, R12W;
5		Thence south to the northwest corner of T13N, R10W;
6		Thence east to the northeast corner of T13N, R10W, and being the point of
7		beginning, and all being within the Seward Meridian, Alaska.
8		District No. 3, Nikiski, Area 3
9		All of Kalgin Island and Chisik Island in Cook Inlet, and all being within the
10		Seward Meridian, Alaska.
11	D.	District No. 4, Soldotna, shall be represented by 1 seat, designated Seat 4,
12		described as follows:
13		Commencing at the section corner common to Sections 5, 6, T5N, R10W and
14		Section 31, 32, T6N, R10W;
15		Thence south to the section corner common to Sections 5, 6, 7, 8, T5N,
16		R10W;
17		Thence east to the 1/4 corner common to Sections 5, 8, T5N, R10W;
18		Thence south to the center 1/4 corner of Section 8, T5N, R10W;
19		Thence west to the center west 1/16 corner of Section 8, T5N, R10W;
20		Thence south to the southwest 1/16 corner of Section 8, T5N, R10W;
21		Thence west to the centerline of the Kenai Spur Highway;
22		Thence southerly along centerline of the Kenai Spur Highway to the
23		centerline of the intersection of Sport Lake Road;
24		Thence east to the centerline of Moser Road also being a section line
25		common to Sections 20, 21, T5N, R10W;
26		Thence south to the intersection of the centerline of the Alaska Natural Gas
27		Pipeline right-of-way;

1	Thence westerly along the pipeline centerline right-of-way to the centerline
2	of Delta Avenue;
3	Thence westerly along the centerline of Delta Avenue, to the centerline of
4	Gibson Blvd;
5	Thence south along the centerline of Gibson Blvd to the centerline of
6	Kilowatt Avenue;
7	Thence westerly along the centerline of Kilowatt Avenue to the centerline of
8	the Kenai Spur Highway;
9	Thence southerly along the centerline of the Kenai Spur Highway to the
10	north 1/16 line of Section 29, T5N, R10W;
11	Thence west along the north 1/16 line of Section 29 to the intersection of the
12	thread of the Kenai River;
13	Thence southwesterly along the thread of the Kenai River to the section line
14	common to Sections 25, 36, T5N, R11W;
15	Thence west along said section line to section corner common to Sections 25,
16	26, 35, 36 T5N, R11W;
17	Thence south to the section corner common to Sections 35, 36, T5N, R11W
18	also being the township line being common to T4N and T5N and the
19	southwest corner of the corporate boundary of the City of Soldotna;
20	Thence east along the township line to the intersection of the centerline Ski
21	Hill Road;
22	Thence northwesterly along the centerline of Ski Hill Road to centerline of
23	Funny River Road;
24	Thence southeasterly along the centerline of Funny River Road to extension
25	of the east property boundary of Lot 3A, Tachick Subdivision Part Three plat
26	86-160 KRD;
27	Thence north to the thread of the Kenai River;
28	Thence northeasterly along the thread of the Kenai River to the extension of
29	the lot line of Lot 6, Block 1 Logan Subdivision plat 1636 KRD and Lot 27,
30	Derkevorkian Subdivision No. 2 Amended plat 77-52 KRD;

1	Thence southeasterly along said lot line to the north boundary of Funny River
2	Road;
3	Thence northeasterly along the north edge of Funny River Road to the
4	intersection of Oehler Road;
5	Thence north and east along the centerline of Oehler Road to the extension of
6	the east lot line of Lot L-1A, Derkevorkian Subdivision Wackler Addition
7	plat 2007-50;
8	Thence north to the south meander of the Kenai River;
9	Thence southwesterly along the south meander of the Kenai River to the east
10	west center ¹ / ₄ section line of Section 32, T5N, R10W;
11	Thence west to the thread of the Kenai River;
12	thence easterly along the thread of the Kenai River to the intersection of the
13	north south center ¹ / ₄ section line of section 32, T5N, R10W;
14	Thence south along the north south 1/4 section line to the intersection of the
15	north boundary of Funny River Road;
16	Thence south and west to the centerline of Airport Heights Street;
17	Thence south to the township line common to T4N and T5N;
18	Thence east along the township line common to T4N and T5N sections 34
19	and 35, T5N, R10W;
20	Thence north to the south 1/16 corner common to section 32, 33, T5N,
21	R10W;
22	Thence west to the center south 1/16 corner common to Section 33, T5N,
23	R10W;
24	Thence north to the thread of the Kenai River;
25	Thence easterly along the thread of the Kenai River to the intersection of the
26	south line of Section 31, T5N, R9W;
27	Thence northwest to south end of Dan France Road (a private drive);
28	Thence north along Dan France Road to the intersection of the centerline of
29	Forest Lane;
30	Thence northerly to the center line of the Sterling Highway and Jim Dahler
31	Road;

1		Thence northeasterly along the centerline of the Sterling Highway to the
2		intersection of Deville Rd;
3		Thence northerly along the centerline of Deville Road to the intersection of
4		the 1/16 line common to the CN 1/16 and NW 1/16 corners section 18, T5N,
5		R9W;
6		Thence west to the NW 1/16 corner common to section 18, T5N, R9W and
7		Section 13, T5N, R10W;
8		Thence north to the section corner common to section 7, 18, T5N, R9W and
9		sections 12, 13, T5N, R10W;
10		Thence west to the thread of Soldotna Creek;
11		Thence northeasterly along the thread of Soldotna Creek to the north shore of
12		Sevena Lake;
13		Thence northwesterly along the north shore of Sevena Lake to the
14		intersection of the section line common to Sections 1, 2, T5N, R10W;
15		Thence north along said section line to the township line common to T5N
16		and T6N;
17		Thence west along said township line to point of beginning, and all being
18		within the Seward Meridian, Alaska.
19	E.	District No. 5, Sterling-Funny River, shall be represented by 1 seat,
20		designated Seat 5, described as follows:
21		Commencing at the section corner common to Sections 2, 3, T4N, R11W
21		also being centerline of Echo Lake Road;
22		Thence south to the intersection of the Sterling Highway;
23 24		Thence southwesterly along the centerline of the Sterling Highway to the
25		intersection of the thread of Coal Creek;
26		Thence northeasterly along the thread of Coal Creek to section line common
27		to Sections 9, 10, T3N, R11W;
28		Thence south to the section corner common to Sections 33, 34, T3N, R11W
29		and Sections 3, 4, T2N, R11W;
30		Thence west to the thread of the Kasilof River;
		· · · · · · · · · · · · · · · · · · ·

1	Thence southeasterly along the Kasilof River to the intersection of
2	Tustumena Lake;
3	Thence along the north shore of Tustumena Lake to the thread of Glacier
4	Creek;
5	Thence southeasterly along Glacier Creek to the headwaters of Glacier
6	Creek;
7	Thence southeasterly to southeast corner of T2S, R6W;
8	Thence east to the Kenai Fjords National Park boundary;
9	Thence northerly along boundary to the thread of the Resurrection River also
10	being in Section 34, T3N, R3W;
11	Thence northwesterly along the Resurrection River to the thread of Summit
12	Creek;
13	Thence northwesterly to the southeast corner of Upper Russian Lake;
14	Thence along the northeast shore of Upper Russian Lake to the thread of the
15	Russian River;
16	Thence northerly along the thread of Russian River to the thread of the Kenai
17	River;
18	Thence westerly along the thread of the Kenai River to the shore of Skilak
19	Lake;
20	Thence southeasterly and westerly along the southern shore of Skilak Lake to
21	the thread of the Kenai River;
22	Thence southwesterly along the thread of the Kenai River to the extended
23	centerline of Steelhead Cir;
24	Thence northerly along said centerline to the intersection of Steelhead Cir
25	and Samsel Rd;
26	Thence northerly along the centerline of Samsel Rd to Bings Landing Rd;
27	Thence northerly along the centerline of Bings Landing Rd to the Sterling
28	Highway;
29	Thence westerly along the centerline of the Sterling Highway to Jalapeno St;
30	Thence south along the centerline of Jalapeno St to Ruth Ln;
31	Thence northwesterly along the centerline of Ruth Ln to Iris Ln;

1	Thence northeast along the centerline of Iris Ln to the Sterling Highway;
2	Thence northwest along the centerline of the Sterling Highway to Otter Trail
3	Rd;
4	Thence north along the centerline of Otter Trail Rd to the intersection of the
5	Alaska Natural Gas Pipeline right-of-way;
6	Thence westerly along the pipeline right-of-way to the thread of the Moose
7	River;
8	Thence northeasterly along the thread of the Moose River to the township
9	line common to T6N and T5N;
10	Thence west along said said township line to the southeast corner of T6N,
11	R9W;
12	Thence north to the 1/4 corner common to Section 31, T6N, R8W and
13	Section 36, T6N, R9W;
14	Thence east to the 1/4 corner common to Sections 31, 32, T6N, R8W;
15	Thence north to the section corner common to Sections 31, 32, 30, 29, T6N,
16	R8W;
17	Thence east to the 1/4 corner common to Sections 29, 32, T6N, R8W;
18	Thence north to the center 1/4 corner of Section 20, T6N, R8W;
19	Thence west to the centerline of Swanson River Road;
20	Thence southerly along Swanson River Road centerline to the section corner
21	common to Sections 1, 2, T5N, R9W and Sections 35, 36, T6N, R9W;
22	Thence west along the township line common to T5N R9W and T6N R9W to
23	the northwest corner of section 1, T5N R10W;
24	Thence south along the section line common to sections 1 and 2 T5N R10W
25	to the north shore of Sevena Lake;
26	Thence along the north shore of Sevena Lake to the thread of Soldotna
27	Creek;
28	Thence along the thread of Soldotna Creek
29	Thence southerly along the thread of Soldotna Creek to the section line
30	common to sections 12 and 13, T5N R10W;

1	Thence east to the section corner common to sections section 7, 18, T5N,
2	R9W and sections 12, 13, T5N, R10W;
3	Thence south to the northwest 1/16 corner common to section 13, 05N R10W
4	and section 18, T5N R09W;
5	Thence east along the 1/16 line common to CN 1/16 and NW1/16 corners of
6	section 18, T5N R9W to the centerline of Deville Rd;
7	Thence southerly along the centerline of Deville Rd to the Sterling Highway;
8	Thence southwesterly along the centerline of the Sterling Highway to Forest
9	Ln;
10	Thence along the centerline of Forest Ln to Dan France Rd (a private drive);
11	Thence south along the centerline of Dan France Rd to the intersection of
12	said centerline extended and the thread of the Kenai River;
13	Thence westerly along the thread of the Kenai River to the intersection of the
14	north south center ¹ / ₄ line of section 34, T5N, R10W;
15	Thence south to the center south 1/16 corner of Section 34, T5N, R10W;
16	Thence east to the south 1/16 corner common to Sections 34, 35, T5N,
17	R10W;
18	Thence south to the township line common to T5N and T4N;
19	Thence west to the section corner common to Section 32, 33, T5N, R10W;
20	Thence north to the south 1/16 corner common to Section 32, 33, T5N,
21	R10W;
22	Thence east to the center south 1/6 corner common to Section 33, T5N,
23	R10W;
24	Thence north to the thread of the Kenai River;
25	Thence westerly along the thread of the Kenai River to the intersection of the
26	east west center ¹ / ₄ line of Section 32, T5N, R10W;
27	Thence east along the center 1/4 line to the south meander of the Kenai River;
28	Thence northeasterly along the south meander of the Kenai River to the
29	extension of east lot line of Lot L-1A, Derkevorkian Subdivision Wackler
30	Addition plat 2007-50;
31	Thence south to the intersection of Oehler Road;

1		Thence west and south to the intersection of the north boundary of Funny
2		River Road;
3		Thence southwesterly to the intersection of the lot line of Lot 6, Block 1
4		Logan Subdivision plat 1636 KRD and Lot 27, Derkevorkian Subdivision
5		No. 2 Amended plat 77-52 KRD;
6		Thence northwesterly along the lot line of Lot 6, Block 1 Logan Subdivision
7		plat 1636 KRD and Lot 27, Derkevorkian Subdivision No. 2 Amended plat
8		77-52 KRD to the thread of the Kenai River;
9		Thence southwesterly along the thread of the Kenai River to the extension of
10		the east property boundary of Lot 3A, Tachick Subdivision Part Three plat
11		86-160 KRD;
12		Thence south along the east property boundary of Lot 3A, Tachick
13		Subdivision Part Three plat 86-160 KRD to the centerline of Funny River
14		Road;
15		Thence west along the centerline of Funny River Road to the intersection of
16		Ski Hill Road;
17		Thence southeasterly along the centerline of Ski Hill Road to the intersection
18		of the township line common to T5N and T4N;
19		Thence west to the northwest corner of section 2, T4N, R11W to the point of
20		beginning, and all being within the Seward Meridian, Alaska.
21	F.	District No. 6, East Peninsula, shall be represented by 1 seat, designated Seat
22		6, described as follows:
23		Commencing at intersection of the mean high water line of Turnagain Arm
24		and section line common to Sections 25, 26, T9N, R2E;
25		Thence south to the southeast corner of Section 35, T9N, R2E;
26		Thence west to the northeast corner of Section 2, T8N, R2E;
27		Thence south to the northeast corner of Section 2, T7N, R2E;
28		Thence east to the northeast corner of T7N, R4E;
29		Thence south to the southeast corner of T5N, R4E;
30		Thence west to the northeast corner of T4N, R4E;

. 1	Thence south to the northeast corner of Section 25, T4N, R4E;
2	Thence east to the southeast corner of the southwest 1/4 of Section 22, T4N,
3	R5E;
4	Thence southerly to the southeast corner of the southwest 1/4 of Section 34,
5	T1N, R5E;
6	Thence west to the northeast corner of the northwest 1/4 of Section 3, T1S,
7	R5E;
8	Thence south to the southeast corner of the northwest 1/4 of Section 27, T1S,
9	R5E;
10	Thence west to the southwest corner of the northwest 1/4 of Section 27, T1S,
11	R5E;
12	Thence south to the northeast corner of Section 9, T3S, R5E;
13	Thence southwesterly to the southeast corner of Section 7, T3S, R5E, said
14	corner being at or approximately at Cape Junken;
15	Thence southwesterly to the southeast corner of the northeast 1/4 of Section
16	4, T4S, R1E, said corner being at or approximately at Barwell Island;
17	Thence southwesterly to the northeast corner of the southeast 1/4 Section 17,
18	T5S, R1W, said corner being at or approximately at Pilot Rock;
19	Thence southwesterly to the southwest corner of the southeast 1/4 corner of
20	Section 33, T7S, R2W, said corner being at or approximately at Seal Rock;
21	Thence northwesterly to intersection of Kenai Fjords National Park and
22	township line boundary common to T2S, R5W and T3S, R5W;
23	Thence northerly along the Kenai Fjords National Park boundary to the
24	thread of Resurrection River also being in Section 34, T3N, R3W;
25	Thence northwesterly along the thread of the Resurrection River to the thread
26	of Summit Creek;
27	Thence southeast to the corner of Upper Russian Lake;
28	Thence along the northeast shore of Upper Russian Lake to the thread of the
29	Russian River;
30	Thence along thread of the Russian River to the thread of the Kenai River;
31	Start here!!!

1		Thence along the thread of the Kenai River to Skilak Lake;
2		Thence westerly along the south shore of Skilak Lake to the thread of the
3		Kenai River;
4		Thence northwesterly along the thread of the Kenai River to the confluence
5		of the Kenai River and Moose River;
6		Thence northeasterly along the thread of the Moose River to the township
7		line common to T6N and T5N;
8		Thence east along said township line to the northeast corner of Section 1,
9		T5N R8W;
10		Thence south along the section line common to Section 1, T5N R8W and
11		Section 6, T5N R7W to the Alaska Natural Gas Pipeline right-of-way;
12		Thence northeasterly along the Alaska Natural Gas Pipeline right-of-way to
13		the mean high water line of Turnagain Arm;
14		Thence southeasterly along the mean high water line of Turnagain Arm to the
15		point of beginning, and all being within the Seward Meridian, Alaska.
16	G.	District No. 7, Central, shall be represented by 1 seat, designated Seat 7,
17		described as follows:
10		Commencing at the section common to Sections 2, 2, TAN P11W
18		Commencing at the section corner common to Sections 3, 2, T4N, R11W
19 20		also being centerline of Echo Lake Road; There a south along the conterline of Echo Lake Road to the intersection of
20 21		Thence south along the centerline of Echo Lake Road to the intersection of the centerline Sterling Highway;
21 22		Thence southwesterly along the centerline of the Sterling Highway to the
22		thread of Coal Creek;
23 24		Thence northeasterly along the thread of Coal Creek to the section line
25		common to Sections 9, 10, T3N, R11W;
25 26		Thence south to the section corner common to Sections 33, 34 T3N, R11W
20 27		and Sections 3, 4, T2N, R11W;
28		Thence west to the thread of the Kasilof River;
20 29		Thence southerly along the Kasilof River to the intersection of the ordinary
30		high water line of the south shore of Tustumena Lake;
20		

1	Thence along the south shore of Tustumena Lake to the range line common
2	to R11W and R10W;
3	Thence south along said range line to the thread of Cytex Creek;
4	Thence westerly along the thread of Cytex Creek to the thread of Deep
5	Creek;
6	Thence easterly along the thread of Deep Creek to the thread of an unnamed
7	tributary located within the southwest quarter of Section 10, T3S R11W;
8	Thence southerly along said tributary to the intersection of the section line
9	common to sections 34, 35, T3S, R11W;
10	Thence south along the section line to the section corner common to sections
11	10, 11, 14, 15, T4S, R11W;
12	Thence west to the section corner common to sections 8, 9, 16, 17, T4S,
13	R11W;
14	Thence south along the section line to the thread of the North Fork of the
15	Anchor River;
16	Thence westerly along the thread of the North Fork of the Anchor River to
17	the section line common to Sections 26, 25, T4S, R15W;
18	Thence north to the section corner common to Sections 13, 14, 23, 24, T4S,
19	R15W;
20	Thence west to the centerline of the Sterling Highway;
21	Thence north along the centerline of the Sterling Highway to the intersection
22	of the centerline of Whiskey Gulch Road;
23	Thence westerly along the centerline of Whiskey Gulch Road to the mean
24	high water line of Cook Inlet;
25	Thence northerly along the mean high water line of Cook Inlet to the
26	intersection of the north 1/16 line of Section 1, T4N, R12W;
27	Thence east to the centerline of Kalifornsky Beach Road;
28	Thence north along the centerline of Kalifornsky Beach Road to the
29	intersection of the Unocal Airport Road;
30	Thence northeasterly along Unocal Airport Road to the intersection of
31	section line common to Sections 27, 28, T5N, R11W;

1		Thence south to the section corner common to Sections 33, 34, T5N, R11W;
2		Thence east to the section corner common to Sections 2, 3, T4N, R11W, the
3		point of beginning, and all being within the Seward Meridian, Alaska.
4	H.	District No. 8, Homer, shall be represented by 1 seat, designated Seat 8,
5		described as follows:
6		District No. 8, Homer, Area 1
7		Commencing at the mean high water line of Cook Inlet and the intersection
8		of the section line common to Sections 15,16, T6S, R14W;
9		Thence north along said section line to the centerline of the Sterling
10		Highway;
11		Thence northwesterly along the centerline of the Sterling Highway to
12		Diamond Ridge Rd;
13		Thence easterly along the centerline of Diamond Ridge Rd. to the north edge
14		of the right-of-way of Skyline Drive;
15		Thence northeasterly along the northerly edge of Skyline Drive right-of-way
16		to the west intersection of Crossman Ridge Road right-of-way;
17		Thence northeasterly along the northerly edge of Crossman Road to the
18		corner common to Lot 12 & 13 Diamond Ridge Estates, Plat 71-1238 Homer
19		Recording District;
20		Thence north to the C-N-S-SE 1/256 corner of Section 6, T6S, R13W;
21		Thence east to the centerline of Crossman Ridge Rd;
22		Thence easterly along the centerline of Crossman Ridge Rd. to Palmer St;
23		Thence southerly along the centerline of Palmer St. to Skyline Dr;
24		Thence easterly along the centerline of Skyline Dr. to the thread of
25		Waterman Canyon Creek extended;
26		Thence southeasterly 550' along the thread of Waterman Canyon Creek;
27		Thence southwesterly to the C1/4 of section 2, T6S, R13W;
28		Thence east to the thread of an unnamed drainage;
		-

1	Thence southeasterly along the unnamed drainage to the centerline of Joan
1 2	
	Ave; Thence cost clong the conterline of Icon Ave to the conterline of McCloy Pd.
3	Thence east along the centerline of Joan Ave to the centerline of McClay Rd;
4	Thence north along the centerline of McClay Rd to the north edge of Deitz
5	Ln right-of-way;
6	Thence along the north edge of Deitz Ln right-of way to the line common to
7	lots 3 and 4 Deitz Homes Estates Sub No 4;
8	Thence northwesterly to the southwest corner of Tract A-3 Deitz Home
9	Estates Sub No 13;
10	Thence northeasterly along the southern boundary of Tract A-3 to the
11	westerly edge of the China Poot St right-of-way;
12	Thence perpendicular 60' across China Poot St right-of-way to the west
13	boundary of Tract A-4C Deitz Home Estates Sub no 15;
14	Thence southeasterly along the western boundary of Tract A-4C to the
15	southern boundary of Tract A-4C;
16	Thence northeasterly along the southern boundary of Tract A-4C to the
17	southeast corner of Tract A-4C;
18	Thence north to the Cw1/4 corner of section 1, T6S, R13W;
19	Thence east to the C1/4 of section 1, T6S, R13W;
20	Thence south to the CS1/4 of section 1, T6S, R13W;
21	Thence east to the S1/6 common to section 1, T6S, R13W and section 6,
22	T6S, R12W;
23	Thence south along the section line to the mean high water of Kachemak
24	Bay;
25	Thence southwesterly along the mean high water of Kachemak Bay to the
26	director's line of Alaska Tidelands Survey #612;
27	Thence easterly, southerly and northerly along said director's line to the
28	intersection of the section line common to sections 22, 23, T6S, R14W, also
29	being the mean high water line of Kachmeak Bay;
30	Thence northwesterly along the mean high water line of Kachemak Bay to
31	the point of beginning, and all being within the Seward Meridian, Alaska.

2	Commencing at Cape Douglas on the West Side of Cook Inlet at the
3	northeast corner of Section 27, T15S, R24W;
4	Thence west to the northeast corner of Section 29, T15S, R26W;
5	Thence south to the southeast corner of Section 32, T16S, R26W;
6	Thence west to the northeast corner of T17S, R28W;
7	Thence south to the southeast corner of T17S, R28W;
8	Thence west to the southwest corner of T17S, R32W;
9	Thence north to the northwest corner of T17S, R32W;
10	Thence west to the southwest corner of T16S, R32W;
11	Thence north to the northwest corner of T13S, R32W;
12	Thence west to the southwest corner of T12S, R32W;
13	Thence north to the northwest corner of T11S, R32W;
14	Thence east to the southwest corner of T10S, R30W;
15	Thence north to the northwest corner of T9S, R30W;
16	Thence east to the southeast corner of T8S, R29W;
17	Thence north to the northeast corner of T8S, R29W;
18	Thence east to the northeast corner of T8S, R28W;
19	Thence north to the northwest corner of T6S, R27W;
20	Thence east to the southwest corner of T5S, R26W;
21	Thence north to the northwest corner of T5S, R26W;
22	Thence east to the southwest corner of T4S, R25W;
23	Thence north to the intersection of the boundary of Lake Clark National
24	Park;
25	Thence southeasterly along the boundary of Lake Clark National Park to the
26	mean high water line of Chinitna Bay;
27	Thence southeasterly to the northeast corner of Section 13, T4S, R22W;
28	Thence southwesterly to the point of beginning, and all being within the
29	Seward Meridian, Alaska.

District No. 8, Homer, Area 2

1	I.	District No. 9, South Peninsula, shall be represented by 1 seat, designated
2		Seat 9, described as follows:
3		Commencing at the mean high water line of Cook Inlet and the intersection
4		of the section line common to Sections 15,16, T6S, R14W;
5		Thence north along said section line to the centerline of the Sterling
6		Highway;
7		Thence northwesterly along the centerline of the Sterling Highway to
8		Diamond Ridge Rd;
9		Thence easterly along the centerline of Diamond Ridge Rd. to the north edge
10		of the right-of-way of Skyline Drive;
11		Thence northeasterly along the northerly edge of Skyline Drive right-of-way
12		to the west intersection of Crossman Ridge Road right-of-way;
13		Thence northeasterly along the northerly edge of Crossman Road to the
14		corner common to Lot 12 & 13 Diamond Ridge Estates, Plat 71-1238 Homer
15		Recording District;
16		Thence north to the C-N-S-SE 1/256 corner of Section 6, T6S, R13W;
17		Thence east to the centerline of Crossman Ridge Rd;
18		Thence easterly along the centerline of Crossman Ridge Rd. to Palmer St;
19		Thence southerly along the centerline of Palmer St. to Skyline Dr;
20		Thence easterly along the centerline of Skyline Dr. to the thread of
21		Waterman Canyon Creek extended;
22		Thence southeasterly 550' along the thread of Waterman Canyon Creek;
23		Thence southwesterly to the C1/4 of section 2, T6S, R13W;
24		Thence east to the thread of an unnamed drainage;
25		Thence southeasterly along the unnamed drainage to the centerline of Joan
26		Ave;
27		Thence east along the centerline of Joan Ave to the centerline of Mc Clay
28		Rd;
29		Thence north along the centerline of Mc Clay Rd to the north edge of Deitz
30		Ln right-of-way;

1	Thence along the north edge of Deitz Ln right-of way to the line common to
2	lots 3 and 4 Deitz Homes Estates Sub No 4;
3	Thence northwesterly to the southwest corner of Tract A-3 Deitz Home
4	Estates Sub No 13;
5	Thence northeasterly along the southern boundary of Tract A-3 to the
6	westerly edge of the China Poot St right-of-way;
7	Thence perpendicular 60' across China Poot St right-of-way to the west
8	boundary of Tract A-4C Deitz Home Estates Sub no 15;
9	Thence southeasterly along the western boundary of Tract A-4C to the
10	southern boundary of Tract A-4C;
11	Thence northeasterly along the southern boundary of Tract A-4C to the
12	southeast corner of Tract A-4C;
13	Thence north to the Cw1/4 corner of section 1, T6S, R13W;
14	Thence east to the C1/4 of section 1, T6S, R13W;
15	Thence south to the CS1/4 of section 1, T6S, R13W;
16	Thence east to the S1/6 common to section 1, T6S, R13W and section 6,
17	T6S, R12W;
18	Thence south along the section line to the mean high water of Kachemak
19	Bay;
20	Thence southwesterly along the mean high water of Kachemak Bay to the
21	director's line of Alaska Tidelands Survey #612;
22	Thence easterly, southerly along the director's line to the tip of the Homer
23	Spit;
24	Thence southerly to Lancashire Rocks within Kachemak Bay;
25	Thence southwesterly to Sixty Foot Rock within Kachemak Bay;
26	Thence southwesterly to the northwest corner of section 1, T9S, R16W
27	protracted;
28	Thence southwest to the northwest corner of section 4, T10s, R16W;
29	Thence south to the southwest corner of section 4, T11S, R16W;
30	Thence southeasterly to the southwest corner of section 7, T7S, R15W;
31	Thence southeasterly to the southeast corner of section 31, T12s, R14W;

1	Thence northeasterly to the southwest corner of section 26, T12S, R13W;
2	Thence northeasterly to the tip of Gore Point;
3	Thence northeasterly to Seal Rock;
4	Thence northwesterly to the intersection of the Kenai Fjords National Pak
5	boundary and the township line common to T3S and T2S;
6	Thence west to the northwest corner of section 6, T3S, R5W;
7	Thence northwest to the headwaters of Glacier Creek;
8	Thence along the thread of Glacier Creek to the shore of Tustumena Lake;
9	Thence westerly along the south shore of Tustumena Lake (including
10	Caribou Island)
11	to the range line common to R11W and R10W;
12	Thence south along said range line to the thread of Cytex Creek;
13	Thence westerly along the thread of Cytex Creek to the thread of Deep
14	Creek;
15	Thence easterly along the thread of Deep Creek to the thread of an unnamed
16	tributary located within the southwest quarter of Section 10, T3S R11W;
17	Thence southerly along said tributary to the intersection of the section line
18	common to sections 34, 35, T3S, R11W;
19	Thence south along the section line to the section corner common to sections
20	10, 11, 14, 15, T4S, R11W;
21	Thence west to the section corner common to sections 8, 9, 16, 17, T4S,
22	R11W;
23	Thence south along the section line to the thread of the North Fork of the
24	Anchor River;
25	Thence westerly along the thread of the North Fork of the Anchor River to
26	the section line common to Sections 26, 25, T4S, R15W;
27	Thence north to the section corner common to Sections 13, 14, 23, 24, T4S,
28	R15W;
29	Thence west to the centerline of the Sterling Highway;
30	Thence north along the centerline of the Sterling Highway to the intersection
31	of the centerline of Whiskey Gulch Road;

- 1Thence westerly along the centerline of Whiskey Gulch Road to the mean2high water line of Cook Inlet;
- Thence southerly along the mean high water line of Cook Inlet to the point of
 beginning, all being with the Seward Meridian, Alaska.
- 5 SECTION 2. The term of office of the assembly member for District 2 seated as of the October 6 2011 regular election shall expire at the regular borough election held in October 7 2012. The seat in District 2 as defined in Section 1, above, will be open for 8 election at the regular borough election held in October 2012. Candidates for that 9 seat shall file for the specific district designated and the terms and qualifications 10 for that district shall be two years for the initial term, and three years for 11 subsequent terms.
- SECTION 3. The terms of all remaining members of the school board and assembly shall
 expire in accordance with the existing terms for each seat.
- SECTION 4. That this ordinance shall take effect immediately upon its preclearance by the
 Department of Justice and enactment by the borough assembly.

16 ENACTED BY THE ASSEMBLY OF THE KENAI PENINSULA BOROUGH THIS * 17 DAY OF * 2012.

Gary Knopp, Assembly President

ATTEST:

Johni Blankenship, Borough Clerk

Yes:

No:

Absent:



KENAI PENINSULA BOROUGH SCHOOL DISTRICT

Board of EducationJoe Arness, President148 North Binkley StreetSoldotna, Alaska 99669-7553Phone (907) 714-8888Fax (907) 262-9132

April 3, 2012

The Kenai Peninsula Borough School District Board of Education took the following action at the April 2, 2012 regular meeting:

- 11. Action Items
 - e. Approval of Recommendation to Support Borough Ordinance 2012-08, An Ordinance Amending The Borough Code To Revise Assembly And School Board District Boundaries And Providing For Truncation Of The Term For Assembly Seat Number 2, Kenai

Mr. Arness recommended the Board approve support for Borough Ordinance 2012-08.

The above recommendation passed by unanimous consent with the following Board members present:

Mr. Joe Arness, President Mrs. Liz Downing, Vice President Ms. Lynn Hohl, Treasurer Mrs. Sammy Crawford Mrs. Sunni Hilts Mr. Bill Holt Mr. Tim Navarre Mrs. Penny Vadla

ATTEST:

S. Jachuck

Sally Tachićk Administrative Assistant Superintendent/School Board

ANCHOR POINT COOPER LANDING HOMER HOPE KACHEMAK SELØ KENAI MOOSE PASS NÄNWALEK NIKISKI NIKOLAEVSK NINILCHIK PORT GRAHAM RAZDOLNA SELDOVIA SEWARD SOLDOTNA STERLING TUSTUMENA TYONEK VOZNESENKA



KENAI PENINSULA BOROUGH

144 North Binkley Street ● Soldotna, Alaska 99669-7520 Toll-free within the Borough: 1-800-478-4441 **PHONE**: (907) 262-4441 ● **FAX**: (907) 262-1892 www.borough.kenai.ak.us

> MIKE NAVARRE BOROUGH MAYOR

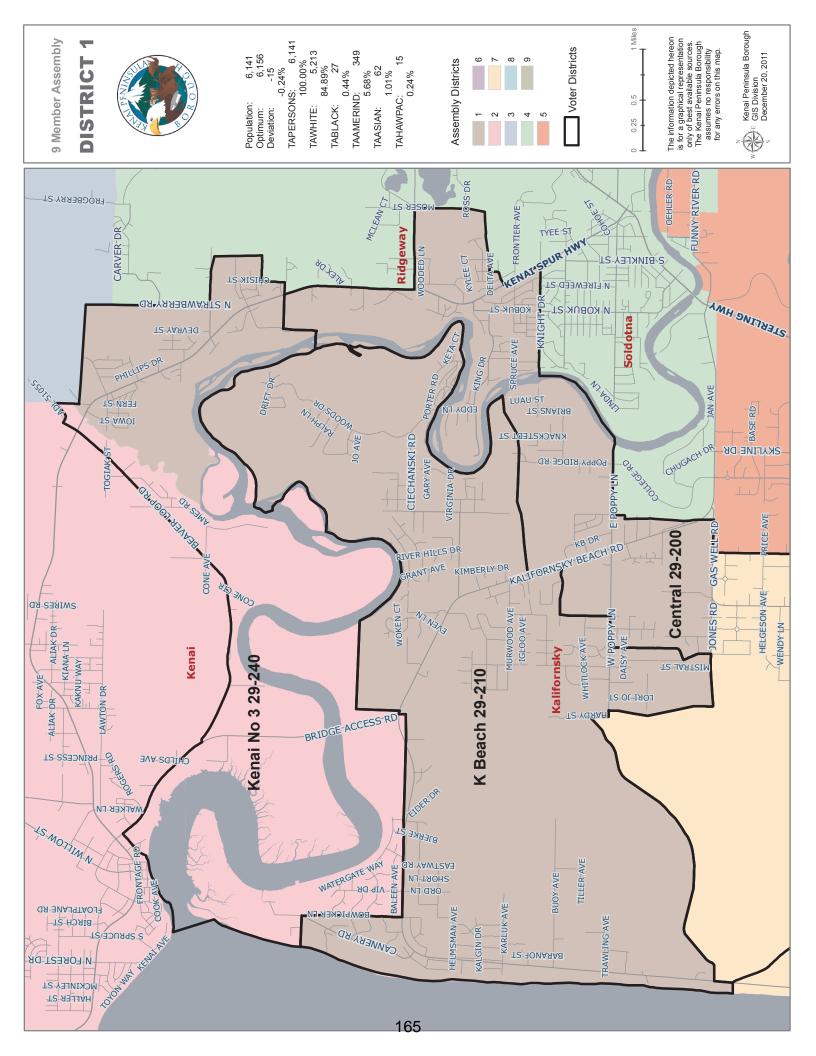
MEMORANDUM

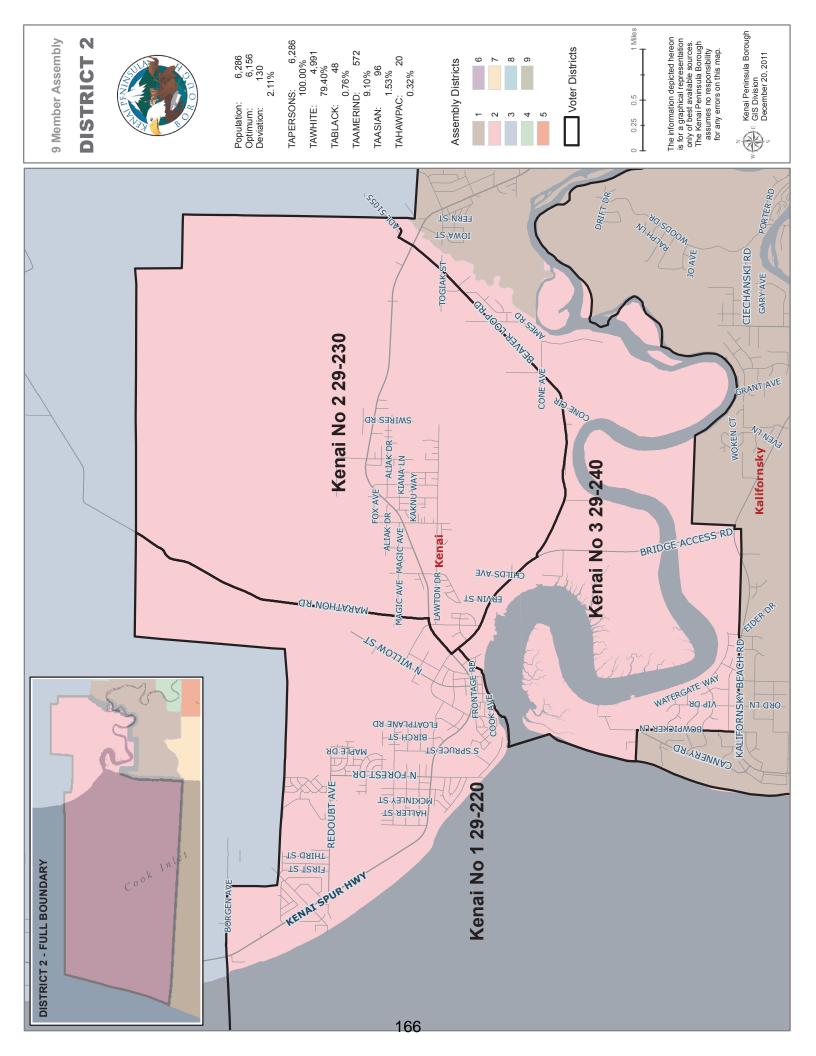
TO:Gary Knopp, Assembly President
Members, Kenai Peninsula Borough Assembly

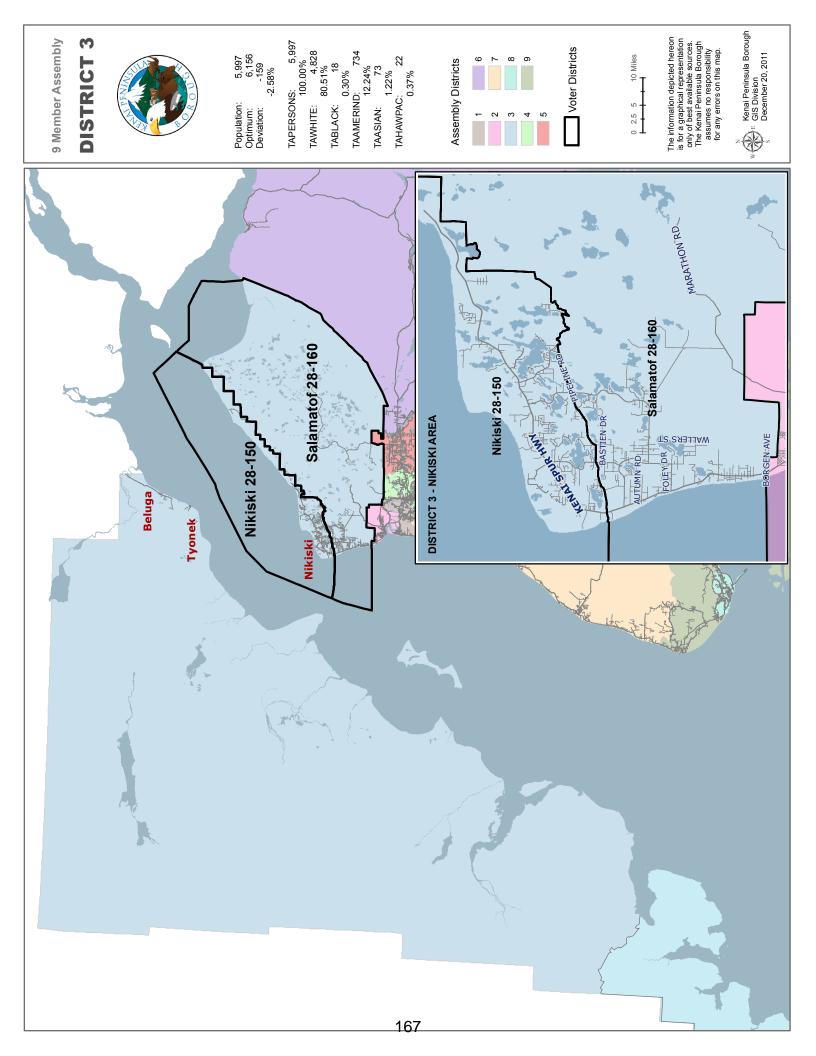
- FROM: Johni Blankenship, Borough Clerk Colette Thompson, Borough Attorney
- **DATE:** April 3, 2012
- **SUBJECT:** Ordinance 2012-08, amending the borough code to revise assembly and school board district boundaries and Providing for Truncation of the Term for Assembly Seat Number 2, Kenai

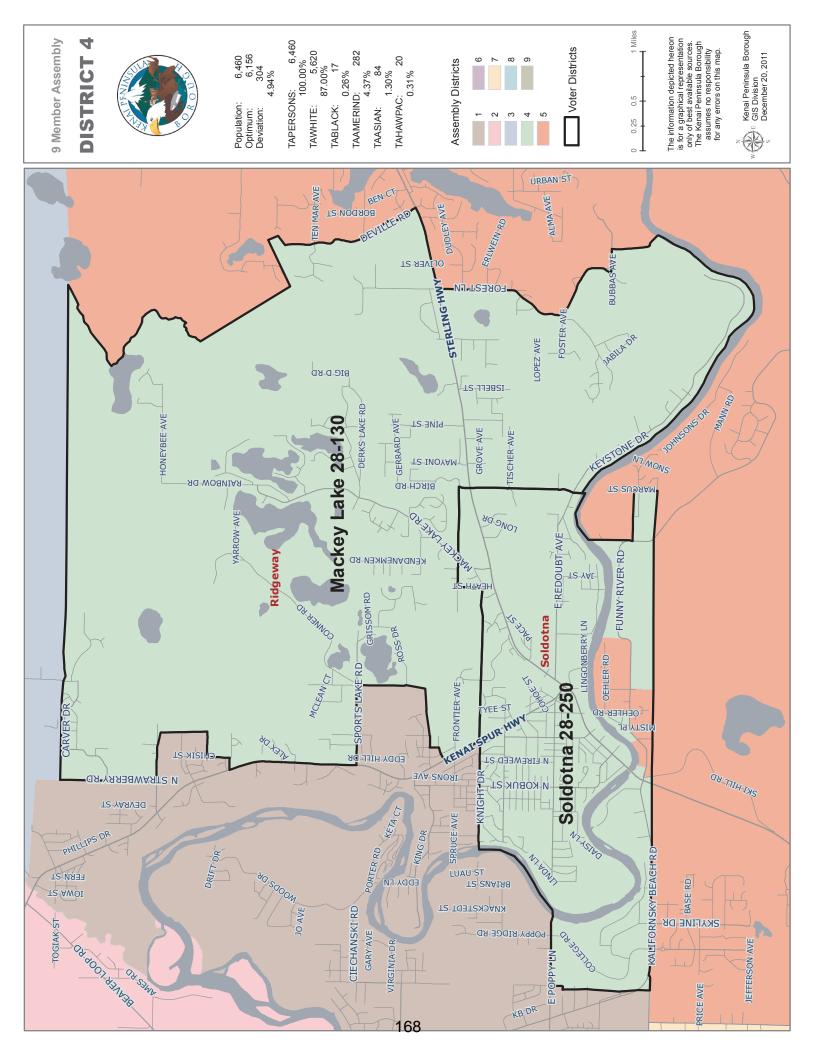
In the October 4, 2012, election, the Kenai Peninsula Borough voters approved an apportionment plan with nine single-member assembly and school board districts. Following that election the assembly established a committee of three assembly members and the borough clerk to develop and recommend assembly and school district boundaries that are substantially similar to the tentative maps provided to the voters. The committee held numerous meetings and worked very closely with the Planning Department to draw district boundaries that are consistent with legal requirements. Additionally, School Board President Joe Arness attended the final meeting in which the committee addressed issues regarding truncation of terms.

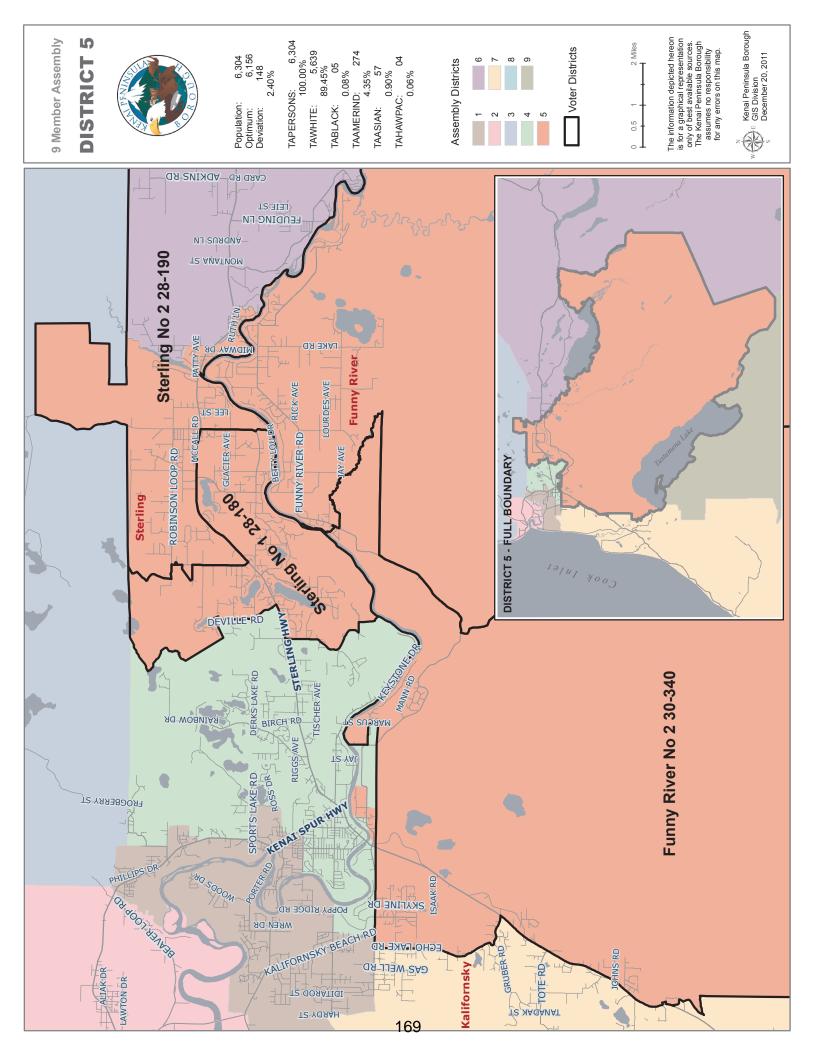
This ordinance amends the code to provide the new legal descriptions for the nine districts as recommended by the committee. Additionally, because the change in population exceeds 10 percent in the new District 2, and the term of the current assembly member representing District 2 expires in October of 2014, this ordinance would truncate that term such that it would end in October 2012, and the next term would be for two years. As the term of the current school board member for District 2 ends in October 2012, no truncation is proposed. All remaining seats fall within the 10 percent guideline. Your approval of this ordinance would be appreciated.

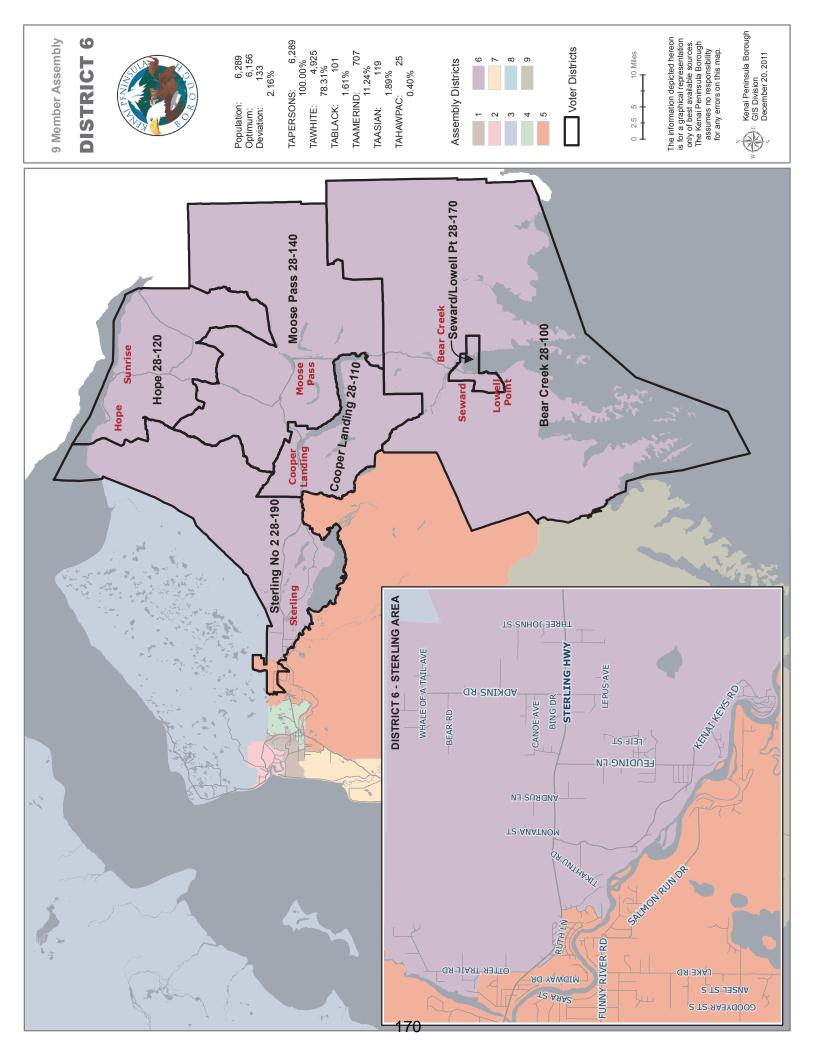


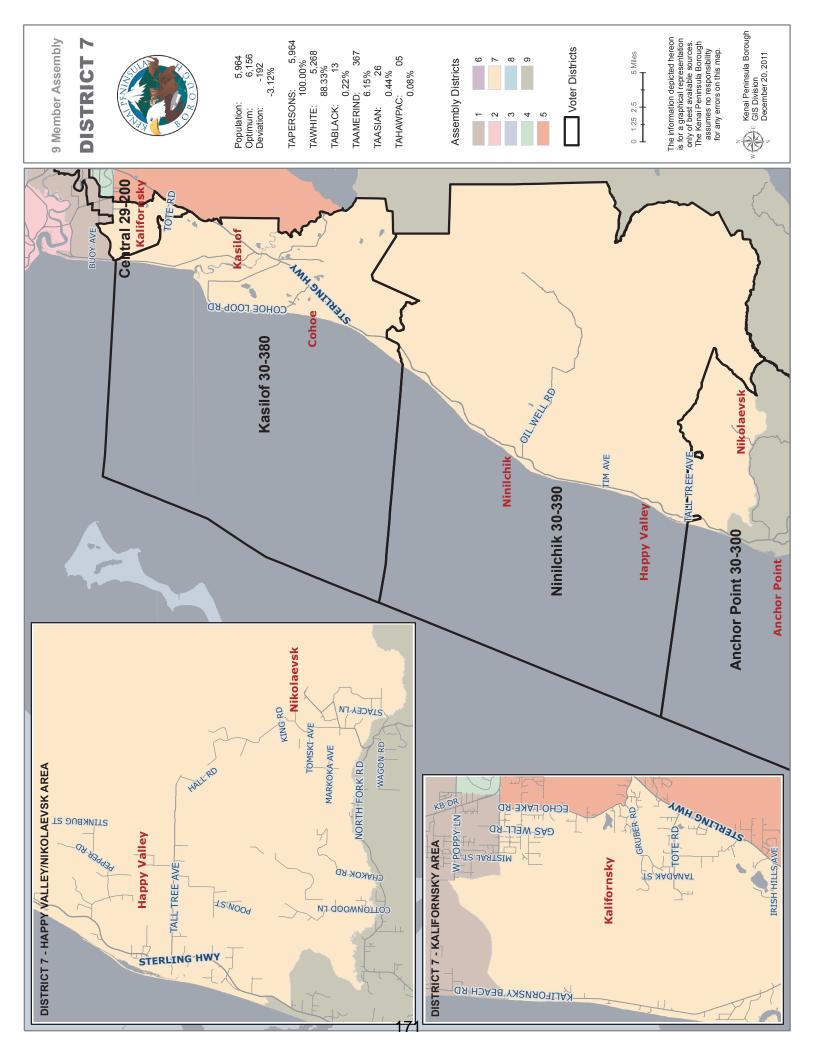


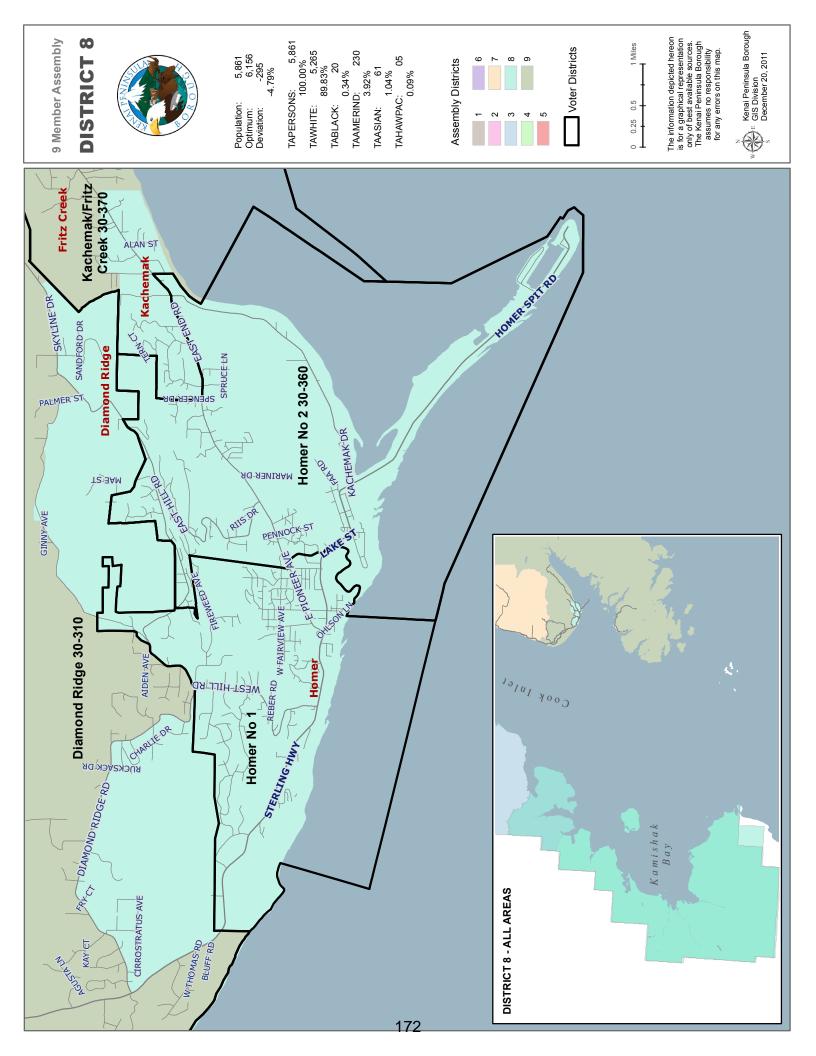


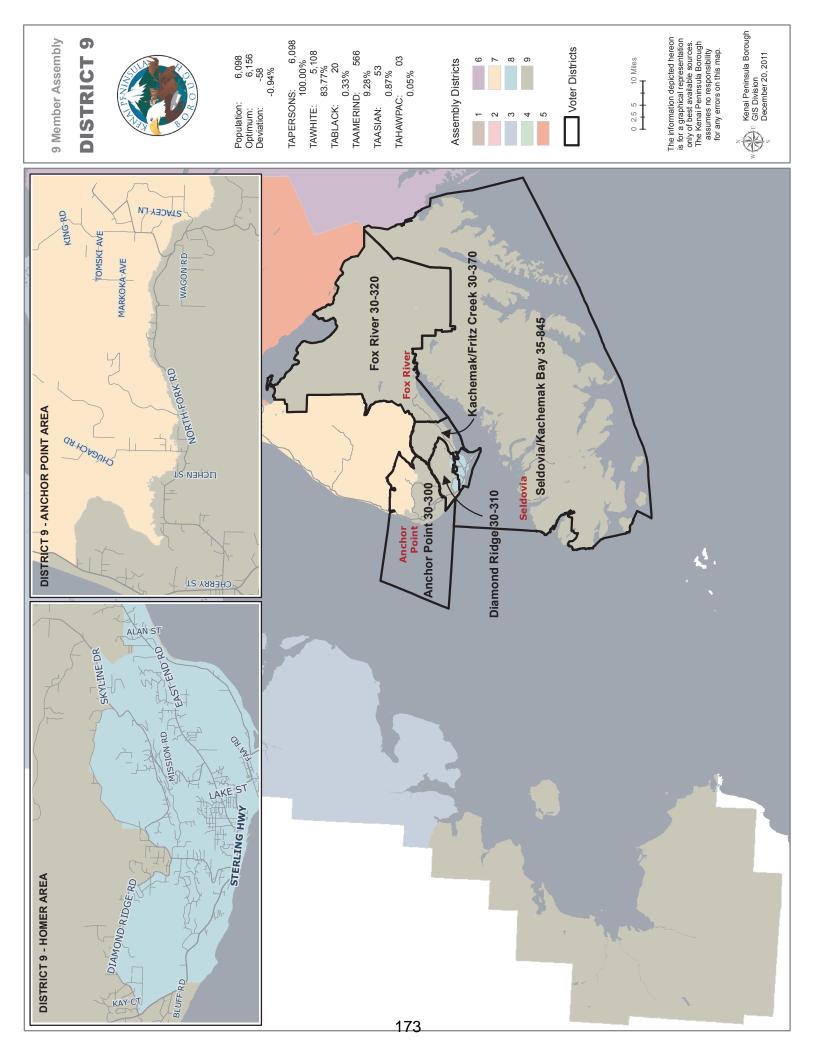












Introduced by: Date: Hearing: Action: Vote: Knopp at the Request of the Borough Clerk 04/03/12 05/01/12

KENAI PENINSULA BOROUGH ORDINANCE 2012-09

AN ORDINANCE AMENDING KPB 4.50.015 AND DESIGNATING ABSENTEE BY-MAIL PRECINCTS AS AUTHORIZED IN ALASKA STATUTE 29.26.010

1	WHEREAS,	KPB 4.50.015 provides that those precincts which had less than 75 voters voting
2		at the last regular municipal election may be designated as absentee by-mail
3		precincts by resolution; and

WHEREAS, Resolution 98-064 designated the following precincts as absentee by-mail
 precincts:

6	Cooper Landing	Nanwalek
7	Hope	Port Graham
8	Kachemak Bay	Tyonek
9	Moose Pass; and	

- WHEREAS, with the exception of the Tyonek precinct, the other designated by-mail precincts
 had greater than a 75 voter turnout in the 2011 Regular Borough Election, which
 demonstrates the success of designating them as by-mail precincts in increasing
 voter turnout; and
- WHEREAS, with the increase in population and the success of the designation it seems prudent
 to update the 75 voter provision to 200 voters which would allow for re designation of the current by-mail precincts; and
- WHEREAS, the State of Alaska, Division of Elections designated new precincts after the 2010
 census and State House Redistricting; and

- WHEREAS, AS 29.26.010 provides that the governing body shall prescribe the rules for
 conducting an election; and
- WHEREAS, the precinct of Kachemak Bay has been divided and the portion across Kachemak
 Bay has been combined with the Seldovia precinct to create one new precinct
 referred to as Seldovia/Kachemak Bay precinct; and
- 6 WHEREAS, the remaining portion of Kachemak Bay beyond McNeil Canyon has been
 7 renamed as the Fox River precinct; and
- 8 WHEREAS, the voters of the newly created Fox River precinct have been in an absentee by-9 mail precinct since 1998; and
- WHEREAS, a large population of the newly created Seldovia/Kachemak Bay precinct live in
 isolated areas that are not conducive for appearing at a polling site in Seldovia on
 Election Day and have been in an absentee by-mail precinct since 1998; and
- WHEREAS, an absentee voting station will be established at the City of Seldovia voting
 location on Election Day as well as two weeks prior to the election at City Hall
 per the current practice; and
- WHEREAS, the communities of Tyonek, Nanwalek and Port Graham, which are already
 separately designated as absentee by-mail precincts, have been combined into one
 new precinct referred to as the Tyonek precinct; and
- WHEREAS, designating these precincts as absentee by-mail precincts is reasonable, will result
 in a cost savings to the Borough, and should also result in a larger voter turnout
 than would be expected if polling places were set up in these isolated areas; and

WHEREAS, the designation of the new Kachemak Bay/Seldovia and Fox River precincts as
 absentee by-mail requires an exception to KPB 4.50.015, as it is not possible to
 accurately count the voting residents who voted in the 2011 regular election for a
 precinct newly created in 2012, but it is likely the number exceeded 200;

5 NOW, THEREFORE, BE IT ORDAINED BY THE ASSEMBLY OF THE KENAI 6 PENINSULA BOROUGH:

7 **SECTION 1.** KPB 4.50.015(A) is hereby amended as follows:

. . .

- A. Precincts where the voter turnout was less than [75] <u>200</u> voters at the last regular election may be designated as "absentee by-mail" precincts by resolution of the assembly. In those precincts, no election workers shall be appointed. The procedures outlined in Chapter 4.120 shall be followed with the following exceptions:
 - 1. that ballots shall be sent to each registered voter in the precinct on or before the 15th day prior to the election; and
 - 2. that voted ballots must be postmarked on or before midnight of election day and received by the clerk no later than the Tuesday following the election.
- 8 SECTION 2. In accordance with the above amended KPB 4.50.015 and AS 29.26.010, the
 9 following precincts are designated absentee by-mail precincts:
- 10Cooper Landing, Hope, Moose Pass, and Tyonek (which now includes the11communities of Nanwalek and Port Graham).

- SECTION 3. Notwithstanding the voter turnout provision of KPB 4.50.015, for the reasons
 stated above regarding newly created precincts and in accordance with AS
 29.26.010, Seldovia/Kachemak Bay and Fox River are also designated as
 absentee by-mail precincts.
- 5 SECTION 4. That this ordinance takes effect upon its preclearance by the U.S. Department of
 G Justice.
- 7 ENACTED BY THE ASSEMBLY OF THE KENAI PENINSULA BOROUGH THIS *
 8 DAY OF * 2012.

Gary Knopp, Assembly President

ATTEST:

Johni Blankenship, Borough Clerk

Yes:

No:

Absent:

KENAI PENINSULA BOROUGH

Office of the Borough Clerk

144 North Binkley Street Soldotna, AK 99669 Phone 907-714-2160 Fax 907-714-2388 Johni Blankenship, MMC Borough Clerk

MEMORANDUM

TO: Kenai Peninsula Borough Assembly Members

THRU: Gary Knopp, Assembly President MB_{for} for $\mathcal{A}, \mathcal{K}, \mathcal{K}$

FROM: Johni Blankenship, Borough Clerk *B*

DATE: April 3, 2012

RE: <u>Ordinance 2012-09</u>: Amending KPB 4.50.015 and Designating Absentee By-Mail Precincts as Authorized in Alaska Statute 29.26.010

Upon review of the State of Alaska's 2012 precinct designations for the Kenai Peninsula Borough, it was determined that newly created precincts needed to be designated as absentee by-mail precincts for Borough elections for the following reasons:

- Remote location of voters
- Redesignation of partial precincts to reflect the current process

Additionally, KPB 4.50.015 requires amendment to accurately reflect voter turnout in the designated absentee by-mail precincts. The code currently limits precincts that may be designated as absentee by-mail to those with a voter turnout of less than 75 votes in the previous regular election. Since designation in 1998, the absentee by-mail precincts have increased in voter turnout annually which demonstrates the current practice is successful. This ordinance would amend KPB 4.50.015 to increase the maximum prior year voter turnout to 200, and provide exceptions to allow the new Fox River and Kachemak Bay/Seldovia precincts to be designated by-mail. The total voter turnout may have been less than 200 in these precincts, but this is impossible to determine as they were not precincts in the last regular election.

Your consideration is appreciated.

Introduced by: Date: Hearing: Action: Vote: Mayor 04/03/12 05/01/12

KENAI PENINSULA BOROUGH ORDINANCE 2012-10

AN ORDINANCE AUTHORIZING A LAND EXCHANGE TO FACILITATE A JOINT PLAN OF SUBDIVISION WITH COOK INLET REGION, INC. FOR WIDGEON WOODS PHASE 2 SUBDIVISION

1	WHEREAS,	the Kenai Peninsula Borough has relocated one-half mile of Woods Drive in the
2		Ciechanski area onto borough land; and
3	WHEREAS,	a joint plan of subdivision has been developed in cooperation with Cook Inlet
4		Region, Inc (CIRI) to meet land management objectives of both parties; and
5	WHEREAS,	under the joint plan of subdivision, six lots would be created that contain both KPB
6		and CIRI land; and
7	WHEREAS,	it is planned for three of these lots to be owned by the KPB and the other three lots
8		are to be owned by CIRI as an equal exchange; and
9	WHEREAS,	the KPB Planning Commission at its regularly scheduled meeting of April 9, 2012
10		recommended
11	NOW, THE	REFORE, BE IT ORDAINED BY THE ASSEMBLY OF THE KENAI
12	PENINSULA	BOROUGH:
13	SECTION 1.	That the Assembly finds that exchanging property interests within Section 13 T5N,
1/1		P11WSM State of Alaska as further described below pursuant to KPB 17 10 100

14 R11W S.M., State of Alaska, as further described below pursuant to KPB 17.10.100
15 (C) is in the best interest of the borough:

1		Property to be conveyed to CIRI:		
2		Lots 3, 4, and 6 Block 4 Widgeon Woods Phase 2 Subdivision according to		
3		preliminary plat KPB No. 2008-254 subject to the recordation of said plat		
4		Property to be conveyed to the Kenai Peninsula Borough:		
5		Lots 1 and 5 Block 4 and Lot 7 Block 1 Widgeon Woods Phase 2 Subdivision		
6		according to preliminary plat KPB No. 2008-254 subject to the recordation of said		
7		plat		
8	SECTION 2.	That the best interest of the borough finding is based on the following facts:		
9		a) The exchange of property interests is necessary to reconsolidate ownership		
10		interests under a joint plan of subdivision.		
11		b) The joint plan of subdivision achieves contiguous right-of-way dedication for the		
12		realigned Woods Drive.		
13		c) The joint plan of subdivision creates marketable residential lots that can be made		
14		available for future disposal.		
15		d) The exchange will add value to each party's landholdings for their respective		
16		purposes.		
17		e) This negotiated exchange benefits both parties fairly.		
18	SECTION 3.	That the Assembly makes an exception to KPB 17.10.110 requiring notice of a		
19		disposition of land. This exception is based on the following findings of fact		
20		pursuant to KPB 17.10.230:		

.

1		Special circumstances or conditions exist.		
2 3		A. This ordinance authorizes a land exchange with CIRI on a non- competitive basis pursuant to KPB 17.10.100(c).		
4 5		2. That the exception is necessary for the preservation and enjoyment of a substantial property right and is the most practical manner of complying with		
6		the intent of this chapter.		
7		A. The purpose of the KPB 17.10.110 advertising requirement is to notify		
8		the public of an opportunity to purchase or lease KPB land, and		
9		advertising this sole source exchange will not serve a useful purpose.		
10		3. That the granting of the exception will not be detrimental to the public		
11		welfare or injurious to other property in the area.		
12		A. This exchange is consistent with the land's "Residential" classification		
13		and the management intent for the Widgeon Woods Subdivision project.		
14	SECTION 4.	That the mayor is authorized to execute the Joint Subdivision and Exchange		
15	Agreement substantially in the form of the one accompanying this ordinance and			
16		any and all documents necessary to effectuate this ordinance.		
17	SECTION 5.	That the land interest acquired by the borough through this exchange shall be		
18	classified "Residential" consistent with KPB Resolution 2007-053.			

- 1 SECTION 6. That the exchange of property interests is substantially equal in value and no 2 additional monetary consideration is required. For the borough's financial recording 3 purposes, the value of the land interests acquired shall be noted as \$35,000 and the 4 value of the land interests disposed shall be noted as \$35,000. Recording costs and 5 any other closing costs shall be charged to the Land Trust Fund in the FY12 budget.
- 6 **SECTION 7.** That this ordinance takes effect immediately upon its enactment.

7 ENACTED BY THE ASSEMBLY OF THE KENAI PENINSULA BOROUGH THIS * DAY 8 OF * 2012.

Gary Knopp, Assembly President

ATTEST:

Johni Blankenship, Borough Clerk

Yes:

No:

Absent:



KENAI PENINSULA BOROUGH

Planning Department • Land Management Division 144 North Binkley Street • Soldotna, Alaska 99669-7520 PHONE: (907) 714-2200 • FAX: (907) 714-2378 Toll-free within the Borough: 1-800-478-4441, Ext. 2200 www.borough.kenai.ak.us

> MIKE NAVARRE BOROUGH MAYOR

MEMORANDUM

TO:Gary Knopp, Assembly PresidentKenai Peninsula Borough Assembly Members

THRU: Mike Navarre, Mayor MN Max Best, Planning Director months Marcus Mueller, Land Management Officer months

FROM: *K* Keith Snarey, Land Management Agent

DATE: March 22, 2012

SUBJECT: Ordinance 2012-<u>10</u> Authorizing a land exchange to facilitate a joint plan of subdivision with Cook Inlet Region, Inc. for Widgeon Woods Phase 2 Subdivision

The Woods Drive relocation and Widgeon Woods Subdivision project is nearly complete. Approximately 3000 feet of category IV road was realigned onto KPB owned land in 2011. Roads and utilities have been installed to serve a 45-lot subdivision that was designed in cooperation with the adjacent owner, Cook Inlet Region, Inc. The original alignment of Woods Drive intersected approximately one-quarter mile of Cook Inlet Region, Inc. ("CIRI") land. By relocating Woods Drive and combining CIRI's useable land with KPB land in the same subdivision, the parties are able to maximize the value and utility of the land for their respective purposes.

The resulting subdivision created six lots created joint ownership. Three are to be owned by CIRI and three are to owned by KPB. Approximately three acres are subject to the exchange with each party receiving interest in approximately 1.5 acres.

The attached ordinance authorizes the Mayor to enter into an agreement to exchange KPB's interest in three parcels of land for CIRI's interest in three parcels of land in Widgeon Woods Subdivision. Your consideration of this ordinance is appreciated.

JOINT SUBDIVISION AND EXCHANGE AGREEMENT

This Agreement ("Agreement") is made this ______ of _____, 2012, by and between the KENAI PENINSULA BOROUGH, an Alaska municipal corporation, whose address is 144 North Binkley Street, Soldotna, Alaska 99669 (hereinafter referred to as "KPB"), pursuant to KPB Ordinance 2012-_____ enacted ______, and COOK INLET REGION, INC whose address is P.O. Box 93330, Anchorage, Alaska 99509-3330 (hereinafter referred to as "CIRI"), with CIRI and KPB collectively referred to as "the Parties" herein.

Recitals

- A. CIRI and KPB own adjoining lands within the proposed Widgeon Woods Phase II Subdivision, KPB Preliminary Plat No. 2008-2541;
- B. The proposed subdivision was designed in cooperation by the parties;
- C. Upon approval and recordation of the plat by the parties, certain lots created by the subdivision would be in joint ownership of the parties;
- D. The parties have negotiated an exchange of lands within the subdivision that would preserve the interests of each party; and
- E. The parties desire to finalize the subdivision plat and implement the land exchange.

Agreement

- 1. <u>Joint Subdivision</u>. The parties agree to execute a subdivision plat in a form identical in all material respects to Exhibit A, Widgeon Woods Phase II Subdivision, KPB Preliminary Plat No. 2008-254. KPB shall be responsible for all surveying and recording fees.
- 2. <u>KPB Conveyance.</u> KPB agrees to convey and CIRI agrees to accept all interest it has, if any, in Lots 3, 4, & 6, Block 4 Widgeon Woods Phase II Subdivision, KPB Preliminary Plat No. 2008-254 (the "KPB Property")¹, to CIRI upon the terms and conditions set forth in this Agreement. The KPB Property is more particularly described and depicted on Exhibit A attached hereto. The KPB Property will be conveyed by quitclaim deed in a form identical in all material respects to Exhibit B attached hereto.
- 3. <u>CIRI Conveyance.</u> CIRI agrees to convey and KPB agrees to accept all surface estate interest it has, if any, excluding the reservation of mineral, sand, and gravel interests, in

¹ The parcels subject to the exchange agreement are currently legally described as being located within Tract A Widgeon Woods Phase One, Plat No. 207-84 and the NE1/4 SE1/4 of Section 13 T5N, R11W S.M., Kenai Recording District, Third Judicial District, State of Alaska.

Lots 1 and 5 Block 4 and Lot 7 Block 1 Widgeon Woods Phase II Subdivision, KPB Preliminary Plat No. 2008-254 (the "CIRI Property")¹, upon the terms and conditions set forth in this Agreement. The CIRI Property is more particularly described and depicted on Exhibit A hereto. The CIRI Property will be conveyed by quitclaim deed in a form identical in all material respects to Exhibit C attached hereto. CIRI covenants and agrees that it will not exercise its reservation of mineral, sand, and gravel interests in a manner that will interfere with residential development.

- 4. <u>Consideration</u>. The Parties agree that the exchanged property rights are substantially equivalent in value and that said exchanged property rights represent the entire compensation due each party for the respective property rights being exchanged.
- 5. <u>Valid Existing Rights.</u> The Easement will be granted and KPB Property conveyed subject to valid existing rights.
- 6. <u>CIRI Subsurface Rights.</u> KPB hereby affirms its understanding that CIRI reserves its rights to explore for and develop any and all subsurface resources underlying the CIRI Property, as more specifically described in Exhibit C attached hereto.
- 7. <u>Property Taxes</u>. CIRI acknowledges that the portion of its Alaska Native Claims Settlement Act ("ANCSA") land embraced by the Widgeon Woods Subdivision will be subject to real property tax recapture pursuant to 43 U.S.C. § 1636 (d) (5). KPB acknowledges that the portion of CIRI's ANCSA lands outside of the Widgeon Woods Subdivision shall not be deemed to be "developed" or "leased", as those terms are used in the Alaska Native Claims Settlement Act (43 U.S.C. § 1601).
- 8. <u>Escrow and Closing Costs.</u> Unless agreed otherwise, KPB and CIRI will share closing costs, if any, on an equal basis.
- 9. <u>Closing.</u> Unless otherwise agreed in writing, closing ("Closing") will occur at a time and place mutually agreed by the Parties, but in no event later than 180 days after execution of recordation of the subdivision plat. At the Closing:
 - (a) KPB shall execute and deliver to CIRI the deed to the KPB Property in the form attached as Exhibit B;
 - (b) CIRI shall execute and deliver to KPB the deed to the CIRI Property in the form attached as Exhibit C.
- 10. <u>No Material Changes</u>. As of the date of Closing, there shall have been no material adverse changes related to or connected with the property rights of either Party.
- 11. <u>Possession</u>. Possession of the KPB Property and the CIRI Property shall be delivered at time of recording, which will occur simultaneously.
- 12. <u>Representations and Warranties</u>. The KPB Property and the CIRI Property will be conveyed without warranties of any kind, express or implied, and neither CIRI nor KPB shall assume any liability whatsoever regarding the CIRI Property or KPB Property

respectively. This mutual disclaimer of warranties shall include, without limitation, title matters, the presence or absence of hazardous materials on the properties, soil conditions, water drainage, access, natural or artificial hazards that may exist, or the merchantability, profitability or fitness of the CIRI Property or of the KPB Property for any particular purpose. The Parties will accept the conveyance respectively after having had a full opportunity to inspect the condition of the CIRI Property and the KPB Property, as well as associated title records, and having determined them suitable for the purposes addressed by this Agreement.

- 13. <u>Hazardous Materials.</u> Notwithstanding anything to the contrary herein, the Parties covenant and agree that no hazardous substances or wastes shall be located on or stored on the KPB Property or the CIRI Property, nor shall any such substance be stored, used, or disposed of on the KPB Property or the CIRI Property by either Party, their agents, employees, contractors, or invitees, between the time of execution of this Agreement and the Closing.
- 14. <u>Assignments.</u> This Agreement may not be assigned by one Party without prior written approval by the other Party.
- 15. <u>Notice</u>. All notices required or permitted to be given shall be in writing and shall be deemed given and received upon personal service or deposit in the United States mail, certified or registered mail, postage prepaid, return receipt requested, addressed as follows:

To CIRI:	Attn: Land & Resources Dept.	To KPB:	Land Management
	Cook Inlet Region, Inc. (CIRI)		Kenai Peninsula Borough
	P.O. Box 93330		144 North Binkley Street
	Anchorage, AK 99509-3330		Soldotna, AK 99669
	Fax: 907-263-5559		Fax: 907.714.2378
	Telephone: 907-263-5140		Telephone: 907.714.2200

16. Miscellaneous

- a. <u>Residential Real Property Transfers Act</u>. The parties mutually agree that this transfer of property rights provided for herein will not be covered by the Residential Real Property Transfers Act, AS 34.70.010 et seq.
- b. <u>Time</u>. Time is of the essence in performance of this Agreement.
- c. <u>Construction</u>. This Agreement shall be deemed to have been jointly drafted by both Parties. It shall be constructed according to the fair intent of the language as a whole, not for or against any party. The interpretation and enforcement of this Agreement shall be governed by the laws of the State of Alaska. The titles of sections in this Agreement are not to be construed as limitations of definitions but are for identification purposes only.
- d. <u>Entire Agreement</u>. This Agreement and the documents referred to herein contain the entire Agreement of the Parties with respect to the subject matter hereof. Any changes additions or deletions hereto must be made in writing and signed by KPB

and CIRI or their respective successors in interest. Provisions of this Agreement, unless inapplicable on their face, shall be covenants constituting terms and conditions of the exchange, and shall continue in full force and effect and will survive closing.

This Agreement has been executed by the Parties on the day and year first above written.

KENAI PENINSULA BOROUGH:

COOK INLET REGION, INC:

Mike Navarre, Mayor

Ethan Schutt, Senior Vice President

ATTEST:

APPROVED AS TO FORM AND LEGAL SUFFICIENCY:

Johni Blankenship Borough Clerk Holly B. Montague Deputy Borough Attorney

NOTARY ACKNOWLEDGMENTSTATE OF ALASKA)ss.THIRD JUDICIAL DISTRICT

The foregoing instrument was acknowledged before me this _____day of

_____, 2012, by Mike Navarre, Mayor of the Kenai Peninsula Borough, an Alaska municipal corporation, for and on behalf of the corporation.

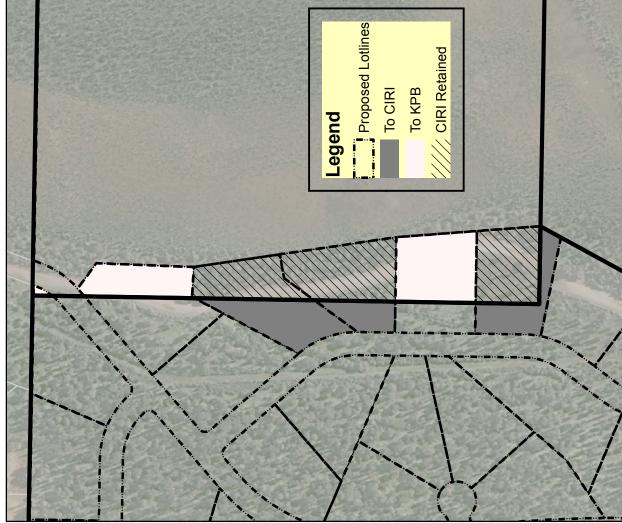
Notary Public in and for Alaska My commission expires:

NOTARY ACKNOWLEDGMENT STATE OF ALASKA))ss. THIRD JUDICIAL DISTRICT)

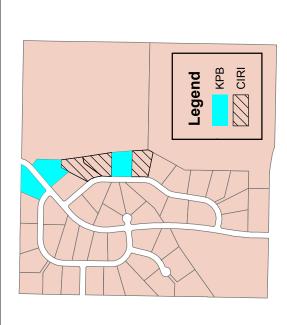
The foregoing instrument was acknowledged before me this ____ day of _____ 2012, by Ethan Schutt, Senior Vice President of Cook Inlet Region, Inc, an Alaska Native Corporation, for and on behalf of the corporation.

Notary Public in and for Alaska My commission expires: _____



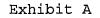




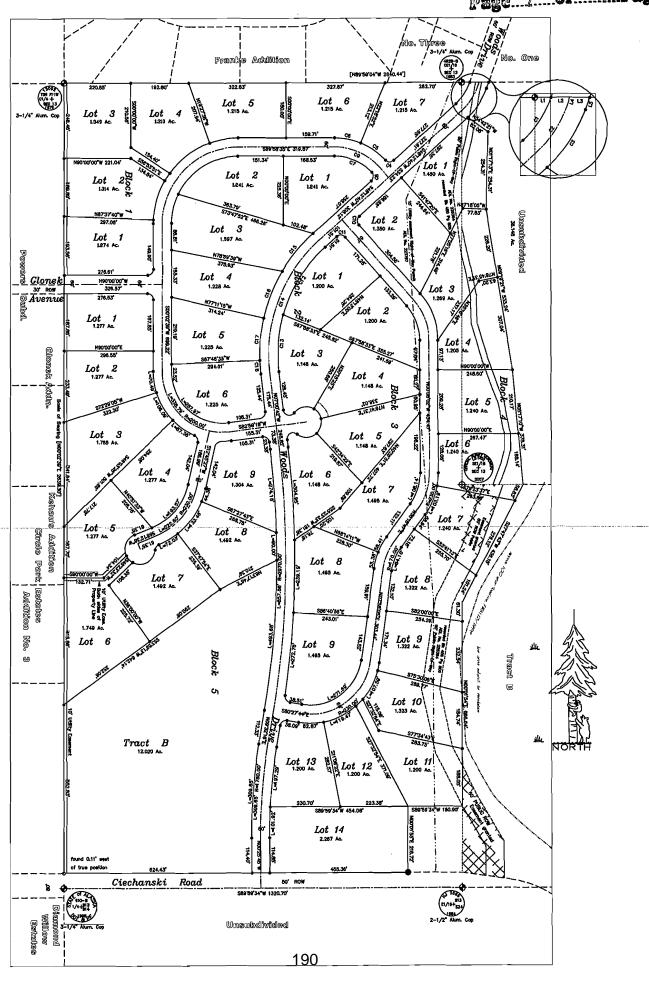


Vicinity Map









			Page 2. of 2 Pages
	 MALTENEL LISCO.2. That B Block 5 is at least 200,000 server and the order of mominal 5 cores in size and conditions may not be suitched for antike waterenter treatment and discosed. Any waterenter that the regulatory requirements of the Alaska Department of Environment (a conservation. Any waterenter but the Alaska Department of Environment (a reacredic in Book 449 Page 552. This essenties is located with the FST/4 SE1/4 SE1/4 Section 15 west of the austification was and of the austification was and of the austification was of the austification was and anothing traveled way commonly known as Woods Dive. B There is a 25 fL building setbock from the right-of-ward within Lot 4 Block 3 as shown. a structures are permitted within the ponhandle portion of the fig lot(s). 		KPB FILE No. 2008-254 KPB FILE No. 2008-254 Widgeon VoodS WoodS Phase Two Aubidiation of Tract A, Midgeon Woods - Prines One pits Int. 2007-84, 5 & M. Konai Facordy District. Konai Pennaula Bocough, Masaa. A subdiation of Tract A, Midgeon Woods - Prines One pits Int. 2007-84, 5 & M. Konai Facordy District. Konai Pennaula Bocough, Masaa. Cortaining 82.321 Acres Sintlegging Many Manogry, Masaa. Containing 82.321 Acres Sintlegging Manogry, Masaa. Sinternes Manography, Managa 39911-19002 Sinternes Mane, Com) 353-6601 Managa Man, 2013 Acres Managa Man, Masaa Masaa Managa Managa Managa
CERTIFICATE of OWNERSHIP and DEDICATION we hereby crafty that we are the owner(s) of the real property show and described that we hereby adopt this plane we absorved who by ours there and gravity all every the use show.	Imid Menoger Land Menoger Code Nationager No. Box 93330 P. OK 93330 99568 Mathings, Moreia 99568 North Region, Inc. NIC1/4 SE1/4 Sec. 13) NOTARY'S ACKNOWLEDGMENT SUBSCRIBED AND SWORN BEFORE ME THIS DAY OF	Notary public for alaska My commission eddires	RECORDED The construction of the method of the
CERTIFICATE QIND DE REHEREN CERTIFT TAT WE ARE SHOWN AND BY OWN THE WE FUNT AND FUELIC AFEAS TO PUEL THE USE SHOWL	David R. Carey, Mayor Kanal Peninabia Decoupt 144 N. Binkley Strant Sadodra, Alaska 93611 (Titock A) NOTARY'S ACKNOWLEDGMENT NOTARY'S ACKNOWLEDGMENT SUBSCRIBED AND SWORN BEFORE ME THISDAY OF 2012 FORDAY OF	NOTARY PUBLIC FOR ALASKA MY COMMISSION EOPTRES	LEGEND: © 2-1/2" Brass Cap GLO Manument (found) © 2-1/2" Brass Cap GLO Manument (found) © 2-1/2" Aum. Cap Monument (est) © 5/5" Rabor (cund) © 5/5" Rabor (sei) Mines Corner Meendo Corner S/5" Rabor (sei) [] Record Dotum remner Lot Une Pheilne Eusement: Book 449, Page 552

 $^{\text{A}}$

...

exmibit

191

Exhibit **B**

QUITCLAIM DEED

The GRANTOR, KENAI PENINSULA BOROUGH, an Alaska municipal corporation, whose address is 144 North Binkley Street, Soldotna, Alaska 99669, for ten dollars (\$10.00) and other good and valuable consideration, receipt of which is hereby acknowledged, and pursuant to Assembly Ordinance 2012-___, enacted _____, 2012, conveys and quitclaims unto the GRANTEE, COOK INLET REGION INC., an Alaska Native Corporation whose address is PO Box 93330, Anchorage, AK 99509, all interest it has, if any, in the following described real property located in the Kenai Recording District, Third Judicial District, State of Alaska, and more particularly described as follows:

Lots 3, 4, & 6, Block 4 of Widgeon Woods Subdivision Plat 2012-___

TOGETHER WITH all the improvements thereon, if any, and all rights of the Grantor to any and all hereditaments and appurtenances hereto, and

SUBJECT TO any taxes and assessments, exceptions, reservations, restrictions, conditions, covenants, easements, rights-of-way, encroachments either of record or ascertainable by physical inspection.

Dated this _____ day of _____, 2012.

KENAI PENINSULA BOROUGH:

Mike Navarre, Kenai Peninsula Borough Mayor

Kenai Peninsula Borough, Alaska Quitclaim Deed - KPB/CIRI Page 1 of 2.

ATTEST:

Johni Blankenship, Borough Clerk

NOTARY ACKNOWLEDGMENT

STATE OF ALASKA

))ss.)

THIRD JUDICIAL DISTRICT

The foregoing instrument was acknowledged before me this _____day of ______, 2012 by Mike Navarre, Mayor of the Kenai Peninsula Borough, an Alaska municipal corporation, for on behalf of the corporation.

Notary Public in and for Alaska My commission expires:

Please return to: Cli

CIRI – Attn Dara Glass PO Box 93330 Anchorage, AK 99509

Kenai Peninsula Borough, Alaska Quitclaim Deed - KPB/CIRI Page 2 of 2.

NOTARY ACKNOWLEDGEMENT

STATE OF ALASKA)) ss. THIRD JUDICIAL DISTRICT)

THIS IS TO CERTIFY that on the _____ day of _____, 2012, before me, the undersigned, a Notary Public in and for the State of Alaska, personally appeared Ethan G. Schutt, to me known and known to me to be the Senior Vice-President, Land & Energy Development, Cook Inlet Region, Inc., and he acknowledged to me that he had in his official capacity, executed the foregoing instruction as the free act and deed of the said corporation for the uses and purposes therein stated, and that he was duly authorized to do so on behalf of said corporation.

WITNESS MY HAND and official seal.

[Notary Public] My commission expires: _____

Please return to:

Land Management Kenai Peninsula Borough 144 North Binkley Street Soldotna AK 99669

CIRI Deed #____

EXHIBIT C

JOINT SUBDIVISION AND EXCHANGE AGREEMENT

QUITCLAIM DEED

COOK INLET REGION, INC., an Alaska corporation (hereinafter called "CIRI" or "GRANTOR"), whose business address is P.O. Box 93330, Anchorage, Alaska, 99509-3330, for an in consideration of Ten Dollars (\$10.00) and other good and valuable consideration, the receipt of which is hereby acknowledged, does hereby convey and quitclaim to the GRANTEE, the Kenai Peninsula Borough, whose address is 144 North Binkley Street, Soldotna, Alaska 99669, by these presents does remise, release and quitclaim the surface estate unto the said GRANTEE, its successors and assigns, the following described land situated in the Kenai Recording District, Third Judicial District, State of Alaska, and described as follows:

Lot 1 and 5 Block 4 and Lot 7 Block 1 of the Widgeon Woods Subdivision, Plat 2012-____

EXCEPTING AND RESERVING to the GRANTOR the subsurface estate as defined by the Alaska Native Claims Settlement Act, 43 U.S.C. §1601 *et seq.*, as amended, including sand and gravel, in the above described property and all rights appurtenant thereto;

CIRI shall not disrupt the surface estate, disturb the lateral or subjacent support of the Property or exercise any of its rights to the Subsurface Estate to a vertical depth of 250 feet below the Surface Estate;

CIRI shall not object to the entry and use of the Property by the Surface Owner:

- 1. To a depth not to exceed two hundred fifty (250) feet from the natural surface contour of the Property as of the date of this Non-Development Covenant for purposes of excavation for and placement and maintenance of foundations, pilings, pipe and septic systems and utility facilities;
- 2. To such a greater depth than two hundred fifty (250) feet as may be necessary or convenient for purposes of drilling a well to produce a sufficient and adequate supply of water for use on the premises of the property; and,
- 3. CIRI does not and shall not authorize any extraction or use of resources, other than water, from the Subsurface Estate of the Property;

CIRI shall not object to an Incidental Use of Gravel Resources on, within or under the Property, for the purposes of fill for grade and contour leveling and road construction, backfill for foundations and the construction of building pads and driveways. Commercial and/or Off-Premises uses by the Surface Owner are prohibited.

SUBJECT TO the reservations, rights, privileges, immunities, easements, taxes and assessments, covenants, rights-of-way, encroachments either of record or ascertainable by physical inspection.

TOGETHER WITH all the tenements, hereditaments, and appurtenances thereunto belonging or in anywise appertaining.

DATED THIS ______ day of _____, 2012.

COOK INLET REGION, INC.

Ethan G. Schutt Sr. Vice-President Land & Energy Development

CIRI Deed #_____

NOTARY ACKNOWLEDGEMENT

STATE OF ALASKA)) ss. THIRD JUDICIAL DISTRICT)

THIS IS TO CERTIFY that on the _____ day of ______, 2012, before me, the undersigned, a Notary Public in and for the State of Alaska, personally appeared Ethan G. Schutt, to me known and known to me to be the Senior Vice-President, Land & Energy Development, Cook Inlet Region, Inc., and he acknowledged to me that he had in his official capacity, executed the foregoing instruction as the free act and deed of the said corporation for the uses and purposes therein stated, and that he was duly authorized to do so on behalf of said corporation.

WITNESS MY HAND and official seal.

[Notary Public] My commission expires: _____

Please return to:

Land Management Kenai Peninsula Borough 144 North Binkley Street Soldotna AK 99669

CIRI Deed #_____

Introduced by:	Mayor
Date:	04/17/12
Shortened Hearing:	05/01/12
Action:	
Vote:	

KENAI PENINSULA BOROUGH ORDINANCE 2012-11

AN ORDINANCE AUTHORIZING THE ACCEPTANCE OF THE FY2013 LATE-FILED SENIOR CITIZEN GRANT APPLICATION FOR THE SELDOVIA SENIOR CITIZEN **PROGRAM**

- 1 WHEREAS, pursuant to KPB 5.22.010 the Kenai Peninsula Borough may provide for grants to 2 senior citizen centers located within the Kenai Peninsula Borough; and
- 3 WHEREAS, KPB 5.22.060 requires grant applications be filled out and submitted not later 4 than March 15 of each year; and
- 5 WHEREAS, due to drastic staff changes and difficulties in dealing with a technology upgrade, 6 the grant application requesting funding of the FY2013 Seldovia senior citizen 7 program was not submitted until March 27, 2012; and
- 8 WHEREAS, because the deadline requirement to submit the application is established by 9 ordinance, an exception to it can only be granted by ordinance;

10 NOW, THEREFORE, BE IT ORDAINED BY THE ASSEMBLY OF THE KENAI 11 **PENINSULA BOROUGH:**

- 12 SECTION 1. That the assembly authorizes the acceptance of the FY2013 late- filed Seldovia 13 senior citizen grant application.
- 14 SECTION 2. That this ordinance takes effect immediately upon its enactment.

1 ENACTED BY THE ASSEMBLY OF THE KENAI PENINSULA BOROUGH THIS *

2 **DAY OF * 2012.**

Gary Knopp, Assembly President

ATTEST:

Johni Blankenship, Borough Clerk

Yes:

No:

Absent:



144 North Binkley Street ● Soldotna, Alaska 99669-7520 Toll-free within the Borough: 1-800-478-4441 **PHONE**: (907) 262-4441 ● **FAX**: (907) 262-1892 www.borough.kenai.ak.us

> MIKE NAVARRE BOROUGH MAYOR

MEMORANDUM

TO:Gary Knopp, Assembly President
Members, Kenai Peninsula Borough Assembly

THRU: Mike Navarre, Mayor

FROM: Craig Chapman, Director of Finance Chap

DATE: April 5, 2012

SUBJECT: Ordinance 2012-<u>11</u>, authorizing the acceptance of the late-filed grant application for the Seldovia senior citizen program

KPB 5.22.010 authorizes the Kenai Peninsula Borough to provide grants to senior citizen centers located within the Kenai Peninsula Borough. To receive funding, the grant applications provided by the Borough's Director of Finance are be filled out and submitted not later than March 15 of each year.

The FY2013 grant application for the Seldovia senior citizen program was not submitted until March 27, 2012. Because the requirement to submit the application is established by ordinance, an exception can only be granted by ordinance.

Attached please find a letter from the City of Seldovia requesting the borough accept its latefiled application.

This ordinance requests that the assembly authorize the acceptance of the late-filed FY2013 grant application for the Seldovia senior citizen program.

Shortened hearing is requested so these funds can be included in the FY2013 proposed budget.



City of Seldovia

P.O. Drawer B, Seldovia, Alaska 99663 Phone: (907) 234-7643, Fax: (907) 234-7430 financc@cityofseldovia.com

April 2, 2012

Mike Navarre Kenai Peninsula Borough 144 N. Binkley Soldotna, Alaska 99669

Dear Mr. Mayor,

The City of Seldovia is requesting that the Kenai Peninsula Borough accepts our latefiled application for the senior citizen grant program. This past year has been challenging for our office as we endured a transition internally that restructured our already small staff. Due to the drastic changes in staff and in the growing pains of a technology upgrade, we incurred deficiencies within several areas of our structure, including this grant program.

Please accept our sincere apologies for the irrefutable tardiness of our application, and please keep us in consideration for the program as it is a critical function in our community.

Thank you in advance for your time and consideration in this matter,

anio

Cassidi Little Treasurer



144 North Binkley Street ● Soldotna, Alaska 99669-7520 Toll-free within the Borough: 1-800-478-4441 **PHONE**: (907) 262-4441 ● **FAX**: (907) 262-1892 www.borough.kenai.ak.us

> MIKE NAVARRE BOROUGH MAYOR

April 5, 2012

Tim Dillon City Manager City of Seldovia P.O. Box B Seldovia, AK 99663

RE: Requested acceptance of late-filed senior citizen grant application

Dear Tim:

I am sponsoring an ordinance requesting that the assembly authorize the administration to accept the City of Seldovia's late-filed application for the senior citizen grant program. I understand how important those funds are to the community and can appreciate the administrative challenges you have faced.

However, please be advised that if any applications for this grant program are filed late in the future I will recommend imposing a ten percent penalty as a condition of acceptance. My intent is to encourage timely filing for all applicants.

Sincerely,

Like Mavane

Mike Navarre Mayor

Mayor 05/01/12

KENAI PENINSULA BOROUGH RESOLUTION 2012-033

A RESOLUTION AUTHORIZING ROAD SERVICE AREA CAPITAL IMPROVEMENT PROJECT: RAVENWOOD STREET #W7RAV CONTRACT AWARD AND ALLOCATION

1	WHEREAS,	the Kenai Peninsula Borough Road Service Area (RSA) annually prioritizes a list
2		of capital improvement projects that includes the estimated total cost for each
3		project; and

- 4 WHEREAS, the total project cost including design services, contract services, inter-5 departmental charges, and contingencies is to be allocated to the project; and
- 6 WHEREAS, at its regular meeting of August 10, 2010, the Road Service Area Board
 7 recommended by unanimous vote approval of Road Service Area Resolution
 8 2010-10, Approving Fiscal Year 2011 Capital Improvement Projects; and
- 9 WHEREAS, total project cost funds are available from the following:
- 10 434.33950.9STIP.49999
- 434.33950.11252.49999
- WHEREAS, the RSA has solicited and received ten (10) bids for the RSA Capital
 Improvement Project: Ravenwood Street Project #W7RAV; and
- WHEREAS, the bids have been reviewed by the RSA and the low responsive bid was
 submitted by CIC, Inc.;

NOW, THEREFORE, BE IT RESOLVED BY THE ASSEMBLY OF THE KENAI PENINSULA BOROUGH:

- SECTION 1. That the mayor is authorized to award a contract to CIC, Inc. to perform the work
 for RSA Capital Improvement Project: Ravenwood Street #W7RAV for the bid
 amount of \$96,077.35.
- 6 SECTION 2. That the mayor is authorized to allocate project cost, \$129,256.00, to account
 7 number 434.33950.W7RAV.49999.
- 8 SECTION 3. That the mayor is authorized to execute all documents and make all agreements 9 deemed necessary to complete this project in accordance with this resolution and 10 contract documents.
- 11 SECTION 4. That this resolution shall take effect immediately upon its adoption.

12 ADOPTED BY THE ASSEMBLY OF THE KENAI PENINSULA BOROUGH THIS 1ST 13 DAY OF MAY, 2012.

ATTEST:

Gary Knopp, Assembly President

Johni Blankenship, Borough Clerk

Yes:

No:



Road Service Area 47140 E. Poppy Lane ● Soldotna, Alaska 99669 Toll-free within the Borough: 1-800-478-4427 **PHONE**: (907) 262-4427 ● **FAX**: (907) 262-6090 www.borough.kenai.ak.us

MIKE NAVARRE BOROUGH MAYOR

MEMORANDUM

TO:Gary Knopp, Assembly President
Members of the Kenai Peninsula Borough Assembly

THRU: Mike Navarre, Mayor PO. In M.N. Craig Chapman, Director of Finance Chapman Mark Fowler, Purchasing & Contracting Director UM

FROM: Doug Schoessler, Roads Director

DATE: April 17, 2012

SUBJECT: Resolution 2012-<u>033</u>, Road Service Area Capital Improvement Project: Ravenwood Street #W7RAV Contract Award and Allocation

On March 12, 2012, the Kenai Peninsula Borough Road Service Area formally solicited bids for Ravenwood Street Capital Improvement Project #W7RAV for completion in summer 2012. The invitation to bid was advertised in the Peninsula Clarion on March 12, 15 and 18, 2012.

On the due date of April 12, 2012, ten (10) bids were received and reviewed to ensure that all the specifications and delivery schedules were met. Attached is a copy of the bid tabulation sheet.

The low responsive bid was received from CIC, Inc. in the amount of \$96,077.35. The total costs for this project are \$129,256.00 which includes design services, contract services, inter-departmental charges, and contingencies.

The project award is submitted to the assembly for approval because the funds for CIPs have only been appropriated by the assembly but not yet allocated. This project has been approved through Road Service Area Resolution 2010-10, Approving the FY2011 Capital Improvement Projects.

This resolution authorizes the project to proceed, allocates funds to the project, and awards the project to the lowest, qualified, responsive, and responsible contractor.

FINANCI	E DEPARTMENT FUNDS VERIFIED
Amount:	<u>\$129,256.00</u>
Acct. #	434.33950.9STIP.49999
	434.33950.11252.49999
By:	3.0 Date: 4/18/12-

KENAI PENINSULA BOROUGH PURCHASING & CONTRACTING

BID TAB FOR: ITB12-043 RSA CIP Ravenwood Street #W7RAV

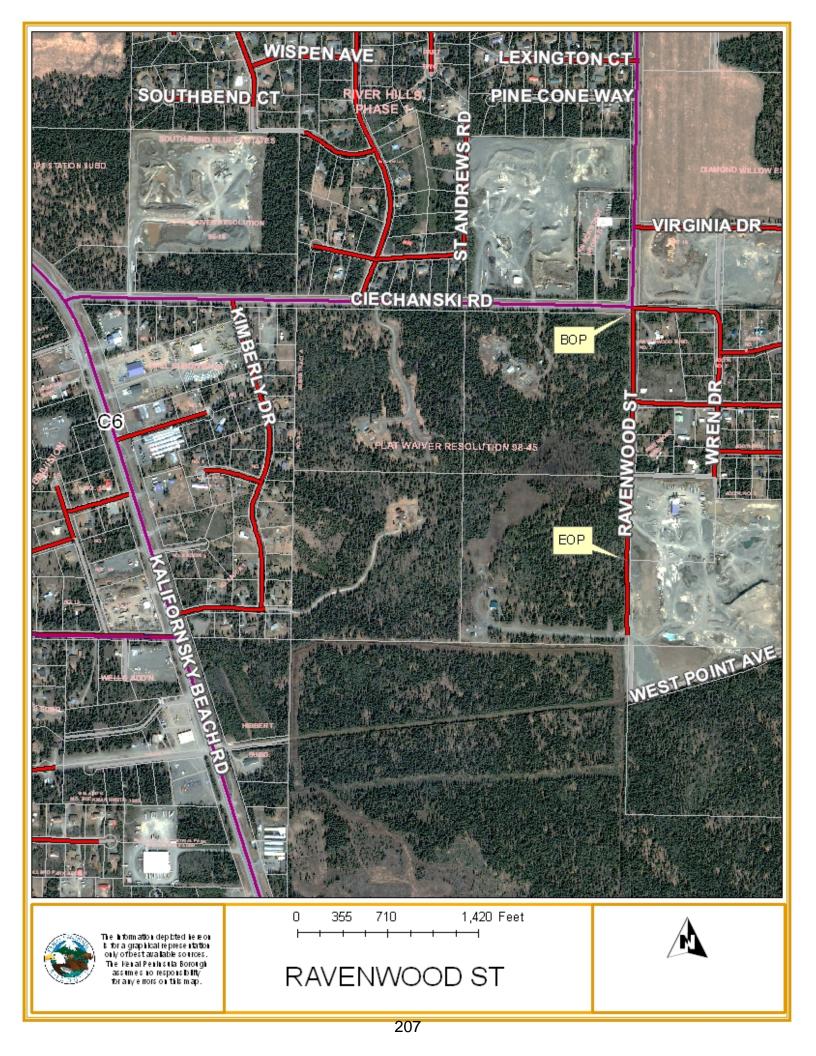
CONTRACTOR	BASE BID
Ross Services	\$151,464.75
G&H Construction	\$98,455.00
Hammond Trucking	\$105,425.25
CIC Inc	\$96,077.35
S&R Enterprises	\$98,960.80
Peninsula Construction	\$116,147.25
Glacier Construction	\$114,209.00
Foster Construction	\$109,162.00
Alaska RoadBuilders	\$112,437.00
Wolverine Supply	\$139,665.50
Engineers Estimate	\$126,830.00

DUE DATE: April 12, 2012 @ 4:00 PM

ľ

KPB OFFICIAL:

Mark Fowler, Purchasing & Contracting Officer



Mayor 05/01/12

KENAI PENINSULA BOROUGH RESOLUTION 2012-034

A RESOLUTION AUTHORIZING ROAD SERVICE AREA CAPITAL IMPROVEMENT PROJECT: YALE STREET AND PRINCETON AVENUE #W6YAL CONTRACT AWARD AND ALLOCATION

1	WHEREAS,	the Kenai Peninsula Borough Road Service Area (RSA) annually prioritizes a list
2		of capital improvement projects that includes the estimated total cost for each
3		project; and
4	WHEREAS,	the total project cost including design services, contract services, inter-
5		departmental charges, and contingencies is to be allocated to the project; and
6	WHEREAS,	at its regular meeting of August 10, 2010, the Road Service Area Board
7		recommended by unanimous vote approval of Road Service Area Resolution
8		2010-10, Approving Fiscal Year 2011 Capital Improvement Projects; and
9	WHEREAS,	total project cost funds are available from the following:
10		• 434.33950.9STIP.49999
11	WHEREAS,	the RSA has solicited and received eleven (11) bids for the RSA Capital
12		Improvement Project: Yale Street and Princeton Avenue Project #W6YAL; and
13	WHEREAS,	the bids have been reviewed by the RSA and the low responsive bid was
14		submitted by CIC, Inc.;
15	NOW, THEI	REFORE, BE IT RESOLVED BY THE ASSEMBLY OF THE KENAI
16	PENINSULA	BOROUGH:

- SECTION 1. That the mayor is authorized to award a contract to CIC, Inc. to perform the work
 for RSA Capital Improvement Project: Yale Street and Princeton Avenue
 #W6YAL for the bid amount of \$73,551.30.
- SECTION 2. That the mayor is authorized to allocate project cost, \$96,272.00, to account
 number 434.33950.W6YAL.49999.
- 6 SECTION 3. That the mayor is authorized to execute all documents and make all agreements
 7 deemed necessary to complete this project in accordance with this resolution and
 8 contract documents.
- 9 SECTION 4. That this resolution shall take effect immediately upon its adoption.

10 ADOPTED BY THE ASSEMBLY OF THE KENAI PENINSULA BOROUGH THIS 1ST 11 DAY OF MAY, 2012.

ATTEST:

Gary Knopp, Assembly President

Johni Blankenship, Borough Clerk

Yes:

No:



Road Service Area 47140 E. Poppy Lane ● Soldotna, Alaska 99669 Toll-free within the Borough: 1-800-478-4427 **PHONE**: (907) 262-4427 ● **FAX**: (907) 262-6090 www.borough.kenai.ak.us

> MIKE NAVARRE BOROUGH MAYOR

MEMORANDUM

TO:Gary Knopp, Assembly PresidentMembers of the Kenai Peninsula Borough Assembly

THRU: Mike Navarre, Mayor P.O. In M.N. Craig Chapman, Director of Finance Chappen Mark Fowler, Purchasing & Contracting Director in

FROM: Doug Schoessler, Roads Director

DATE: April 17, 2012

SUBJECT: Resolution 2012-<u>034</u>, Road Service Area Capital Improvement Project: Yale Street and Princeton Avenue #W6YAL Contract Award and Allocation

On March 12, 2012, the Kenai Peninsula Borough Road Service Area formally solicited bids for Yale Street and Princeton Avenue Capital Improvement Project #W6YAL for completion in summer 2012. The invitation to bid was advertised in the Peninsula Clarion on March 12, 15 and 18, 2012.

On the due date of April 11, 2012, eleven (11) bids were received and reviewed to ensure that all the specifications and delivery schedules were met. Attached is a copy of the bid tabulation sheet.

The low responsive bid was received from CIC, Inc. in the amount of \$73,551.30. The total costs for this project are \$96,272.00 which includes design services, contract services, inter-departmental charges, and contingencies.

The project award is submitted to the assembly for approval because the funds for CIPs have only been appropriated by the assembly but not yet allocated. This project has been approved through Road Service Area Resolution 2010-10, Approving the FY2011 Capital Improvement Projects.

This resolution authorizes the project to proceed, allocates funds to the project, and awards the project to the lowest, qualified, responsive, and responsible contractor.

FINANCE	DEPARTMENT FUNDS VERIFIED
Amount: Acct. #	<u>\$96,272.00</u> 434.33950.9STIP.49999
By: 2103	W Date: <u>4/18/12</u>

KENAI PENINSULA BOROUGH PURCHASING & CONTRACTING

BID TAB FOR: ITB12-039 RSA 2012 CIP Yale Street & Princeton Avenue #W6YAL

CONTRACTOR	BASE BID
Ross Services	\$115,189.50
G&H Construction	\$86,868.00
Southcentral Construction	\$99,999.00
Peninsula Construction	\$75,926.25
Hammond Trucking	\$105,564.70
Glacier Construction	\$98,709.50
CIC Inc	\$73,551.30
S&R Enterprises	\$76,352.60
Foster Construction	\$82,673.00
Great Northern Construction	\$85,626.00
Alaska RoadBuilders	\$105,810.00
Engineers Estimate	\$112,899.00

DUE DATE: April 11, 2012 @ 4:00 PM

Mark Fowler, Purchasing & Contracting Officer KPB OFFICIAL



KENAI PENINSULA BOROUGH RESOLUTION 2012-035

A RESOLUTION AUTHORIZING ROAD SERVICE AREA CAPITAL IMPROVEMENT PROJECT: RUFFED GROUSE ROAD #W1RUF CONTRACT AWARD AND ALLOCATION

1	WHEREAS,	the Kenai Peninsula Borough Road Service Area (RSA) annually prioritizes a list
2		of capital improvement projects that includes the estimated total cost for each
3		project; and
4	WHEREAS,	the total project cost including design services, contract services, inter-
5		departmental charges, and contingencies is to be allocated to the project; and
6	WHEREAS,	at its regular meeting of September 13, 2011, the Road Service Area Board
7		recommended by unanimous vote approval of Road Service Area Resolution
8		2011-15, Approving Fiscal Year 2012 Capital Improvement Projects; and
9	WHEREAS,	total project cost funds are available from the following:
10		• 434.33950.9STIP.49999
11	WHEREAS,	the RSA has solicited and received eight (8) bids for the RSA Capital
12		Improvement Project: Ruffed Grouse Road Project #W1RUF; and
13	WHEREAS,	the bids have been reviewed by the RSA and the low responsive bid was
14		submitted by Glacier Construction Services;

15 NOW, THEREFORE, BE IT RESOLVED BY THE ASSEMBLY OF THE KENAI 16 PENINSULA BOROUGH:

- SECTION 1. That the mayor is authorized to award a contract to Glacier Construction Services
 to perform the work for RSA Capital Improvement Project: Ruffed Grouse Road
 #W1RUF for the bid amount of \$72,805.00.
- SECTION 2. That the mayor is authorized to allocate project cost, \$96,879.00, to account
 number 434.33950.W1RUF.49999.
- 6 SECTION 3. That the mayor is authorized to execute all documents and make all agreements
 7 deemed necessary to complete this project in accordance with this resolution and
 8 contract documents.
- 9 SECTION 4. That this resolution shall take effect immediately upon its adoption.

10 ADOPTED BY THE ASSEMBLY OF THE KENAI PENINSULA BOROUGH THIS 1ST 11 DAY OF MAY, 2012.

Gary Knopp, Assembly President

ATTEST:

Johni Blankenship, Borough Clerk

Yes:

No:



Road Service Area 47140 E. Poppy Lane ● Soldotna, Alaska 99669 Toll-free within the Borough: 1-800-478-4427 **PHONE**: (907) 262-4427 ● **FAX**: (907) 262-6090 www.borough.kenai.ak.us

MIKE NAVARRE BOROUGH MAYOR

MEMORANDUM

TO:Gary Knopp, Assembly PresidentMembers of the Kenai Peninsula Borough Assembly

THRU: Mike Navarre, Mayor P.O. Jun M. U. Craig Chapman, Director of Finance Chapman Mark Fowler, Purchasing & Contracting Director

FROM: Doug Schoessler, Roads Director

DATE: April 17, 2012

SUBJECT: Resolution 2012-<u>035</u>, Road Service Area Capital Improvement Project: Ruffed Grouse Road #W1RUF Contract Award and Allocation

On March 12, 2012, the Kenai Peninsula Borough Road Service Area formally solicited bids for Ruffed Grouse Road Capital Improvement Project #W1RUF for completion in summer 2012. The invitation to bid was advertised in the Peninsula Clarion on March 12, 15 and 18, 2012.

On the due date of April 11, 2012, eight (8) bids were received and reviewed to ensure that all the specifications and delivery schedules were met. Attached is a copy of the bid tabulation sheet.

The low responsive bid was received from Glacier Construction Services in the amount of \$72,805.00. The total costs for this project are \$96,879.00 which includes design services, contract services, inter-departmental charges, and contingencies.

The project award is submitted to the assembly for approval because the funds for CIPs have only been appropriated by the assembly but not yet allocated. This project has been approved through Road Service Area Resolution 2011-15, Approving the FY2012 Capital Improvement Projects.

This resolution authorizes the project to proceed, allocates funds to the project, and awards the project to the lowest, qualified, responsive, and responsible contractor.

FINANCI	E DEPARTMENT FUNDS VERIFIED
Amount: Acct. #	<u>\$96,879.00</u> 434.33950.9STIP.49999
By: 215	<u>BU</u> Date: <u>4/18/12</u>

KENAI PENINSULA BOROUGH PURCHASING & CONTRACTING

BID TAB FOR: ITB12-040 RSA 2012 CIP Ruffed Grouse Rd.

CONTRACTOR	BASE BID
Peninsula Construction	\$74,086.00
Glacier Construction	\$72,805.00
G&H Construction	\$81,149.40
CIC Inc	\$88,572.50
Great Northern Construction	\$86,706.00
Alaska RoadBuilders	\$118.000.00
Foster Construction	\$83.260.00
Ross Services	\$124.918.00
Engineers Estimate	\$89,060.00

DUE DATE: April 11, 2012 @ 2:00 PM

V **KPB OFFICIAL:**

Mark Fowler, Purchasing & Contracting Officer



Mayor 05/01/12

KENAI PENINSULA BOROUGH RESOLUTION 2012-036

A RESOLUTION AUTHORIZING ROAD SERVICE AREA CAPITAL IMPROVEMENT PROJECT: JUEL AVENUE, NIELSON STREET AND KENAITZE AVENUE #W1JUE CONTRACT AWARD AND ALLOCATION

1	WHEREAS,	the Kenai Peninsula Borough Road Service Area (RSA) annually prioritizes a list
2		of capital improvement projects that includes the estimated total cost for each
3		project; and
4	WHEREAS,	the total project cost including design services, contract services, inter-
5		departmental charges, and contingencies is to be allocated to the project; and
6	WHEREAS,	at its regular meeting of September 23, 2008, the Road Service Area Board
7		recommended by unanimous vote approval of Road Service Area Resolution
8		2008-10, Approving Fiscal Year 2009 Capital Improvement Projects; and
9	WHEREAS,	total project cost funds are available from the following:
10		• 434.33950.9STIP.49999
11	WHEREAS,	the RSA has solicited and received ten (10) bids for the RSA Capital
12		Improvement Project: Juel Avenue, Nielson Street and Kenaitze Avenue Project
13		#W1JUE; and
14	WHEREAS,	the bids have been reviewed by the RSA and the low responsive bid was

15 submitted by Glacier Construction Services;

NOW, THEREFORE, BE IT RESOLVED BY THE ASSEMBLY OF THE KENAI PENINSULA BOROUGH:

3	SECTION 1.	That the mayor is authorized to award a contract to Glacier Construction Services
4		to perform the work for RSA Capital Improvement Project: Juel Avenue, Nielson
5		Street and Kenaitze Avenue #W1JUE for the bid amount of \$132,335.50.
6	SECTION 2.	That the mayor is authorized to allocate project cost, \$184,999.00, to account
7		number 434.33950.W1JUE.49999.
8	SECTION 3.	That the mayor is authorized to execute all documents and make all agreements
9		deemed necessary to complete this project in accordance with this resolution and
10		contract documents.

11 **SECTION 4.** That this resolution shall take effect immediately upon its adoption.

12 ADOPTED BY THE ASSEMBLY OF THE KENAI PENINSULA BOROUGH THIS 1ST 13 DAY OF MAY, 2012.

Gary Knopp, Assembly President

ATTEST:

Johni Blankenship, Borough Clerk

Yes:

No:



Road Service Area 47140 E. Poppy Lane ● Soldotna, Alaska 99669 Toll-free within the Borough: 1-800-478-4427 **PHONE**: (907) 262-4427 ● **FAX**: (907) 262-6090 www.borough.kenai.ak.us

MIKE NAVARRE BOROUGH MAYOR

MEMORANDUM

TO:Gary Knopp, Assembly President
Members of the Kenai Peninsula Borough Assembly

THRU: Mike Navarre, Mayor P.O. Jan M.N. Craig Chapman, Director of Finance Chapman Mark Fowler, Purchasing & Contracting Director

FROM: Doug Schoessler, Roads Director

DATE: April 17, 2012

SUBJECT: Resolution 2012-<u>036</u>, Road Service Area Capital Improvement Project: Juel Avenue, Nielson Street and Kenaitze Avenue #W1JUE Contract Award and Allocation

On March 12, 2012, the Kenai Peninsula Borough Road Service Area formally solicited bids for Juel Avenue, Nielson Street and Kenaitze Avenue Capital Improvement Project #W1JUE for completion in summer 2012. The invitation to bid was advertised in the Peninsula Clarion on March 12, 15 and 18, 2012.

On the due date of April 12, 2012, ten (10) bids were received and reviewed to ensure that all the specifications and delivery schedules were met. Attached is a copy of the bid tabulation sheet.

The low responsive bid was received from Glacier Construction Services in the amount of \$132,335.50. The total costs for this project are \$184,999.00 which includes design services, contract services, inter-departmental charges, and contingencies.

The project award is submitted to the assembly for approval because the funds for CIPs have only been appropriated by the assembly but not yet allocated. This project has been approved through Road Service Area Resolution 2008-10, Approving the FY2009 Capital Improvement Projects.

This resolution authorizes the project to proceed, allocates funds to the project, and awards the project to the lowest, qualified, responsive, and responsible contractor.

FINANCE	DEPARTMENT FUNDS VERIFIED
Amount: Acct. #	<u>\$184,999.00</u> 434.33950.9STIP.49999
By: 220	Date: 4/18/12

KENAI PENINSULA BOROUGH PURCHASING & CONTRACTING

BID TAB FOR: ITB12-041 RSA CIP Juel Avenue, Nielson Street & Kenaitze Avenue #W1JUE.

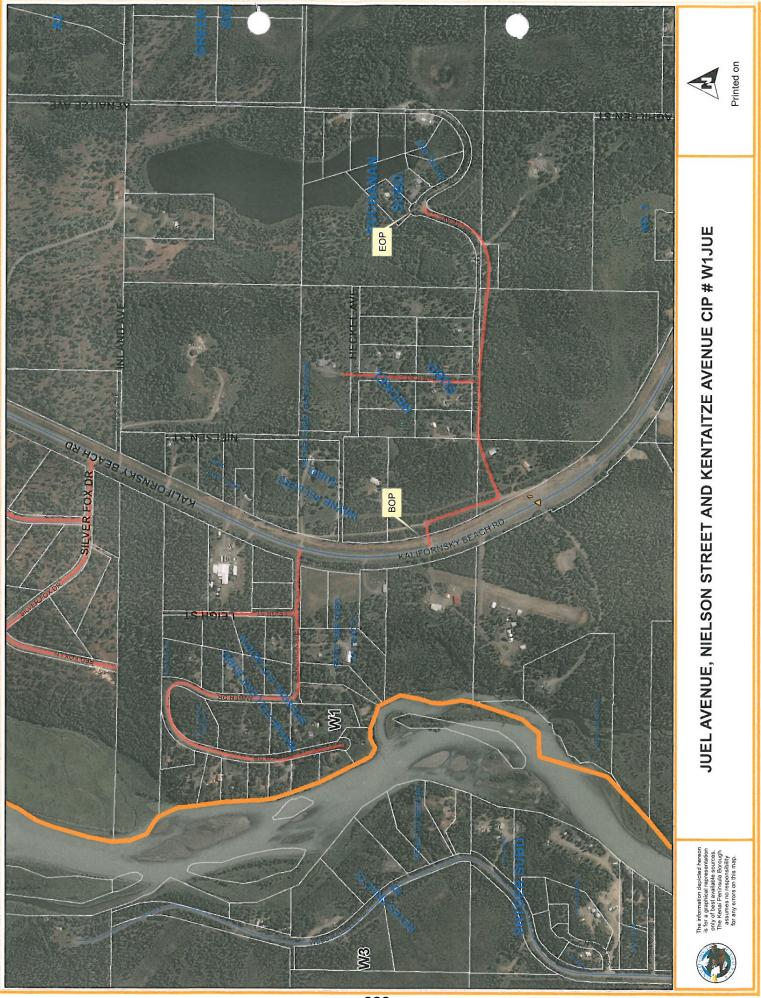
CONTRACTOR	BASE BID
JC Johnson & Sons	\$167,118.00
CIC Inc	\$164,440.30
Ross Services	\$213,592.25
Peninsula Construction	\$139,664.15
Southcentral Construction	\$194,079.60
G&H Construction	\$167,196.90
Foster Construction	\$178,709.50
Wolverine Supply	\$183,226.60
Glacier Construction	\$132,335.50
Alaska RoadBuilders	\$262,948.50
Engineer Estimate	\$186,603.25

Mark Fowler, Purchasing & Contracting Officer

DUE DATE: April 12, 2012 @ 2:00 PM

1

KPB OFFICIAL:



Mayor 05/01/12

KENAI PENINSULA BOROUGH RESOLUTION 2012-037

A RESOLUTION AUTHORIZING ROAD SERVICE AREA CAPITAL IMPROVEMENT PROJECT: GOLDEN EAGLE AVENUE AND CHISIK STREET #C5GOL CONTRACT AWARD AND ALLOCATION

1	WHEREAS,	the Kenai Peninsula Borough Road Service Area (RSA) annually prioritizes a list
2		of capital improvement projects that includes the estimated total cost for each
3		project; and
4	WHEREAS,	the total project cost including design services, contract services, inter-
5		departmental charges, and contingencies is to be allocated to the project; and
6	WHEREAS,	at its regular meeting of August 10, 2010, the Road Service Area Board
7		recommended by unanimous vote approval of Road Service Area Resolution
8		2010-10, Approving Fiscal Year 2011 Capital Improvement Projects; and
9	WHEREAS,	total project cost funds are available from the following:
10		• 434.33950.9STIP.49999
11		• 434.33950.11252.49999
12	WHEREAS,	the RSA has solicited and received nine (9) bids for the RSA Capital
13		Improvement Project: Golden Eagle Avenue and Chisik Street Project #C5GOL;
14		and
15	WHEREAS,	the bids have been reviewed by the RSA and the low responsive bid was
16	· · · · ·	submitted by G & H Construction;

NOW, THEREFORE, BE IT RESOLVED BY THE ASSEMBLY OF THE KENAI PENINSULA BOROUGH:

- SECTION 1. That the mayor is authorized to award a contract to G & H Construction to
 perform the work for RSA Capital Improvement Project: Golden Eagle Avenue
 and Chisik Street #C5GOL for the bid amount of \$84,291.50.
- 6 SECTION 2. That the mayor is authorized to allocate project cost, \$126,645.00, to account
 7 number 434.33950.C5GOL.49999.
- 8 SECTION 3. That the mayor is authorized to execute all documents and make all agreements 9 deemed necessary to complete this project in accordance with this resolution and 10 contract documents.
- 11 **SECTION 4.** That this resolution shall take effect immediately upon its adoption.

ADOPTED BY THE ASSEMBLY OF THE KENAI PENINSULA BOROUGH THIS 1ST DAY OF MAY, 2012.

Gary Knopp, Assembly President

ATTEST:

Johni Blankenship, Borough Clerk

Yes:

No:



Road Service Area 47140 E. Poppy Lane ● Soldotna, Alaska 99669 Toll-free within the Borough: 1-800-478-4427 **PHONE**: (907) 262-4427 ● **FAX**: (907) 262-6090 www.borough.kenai.ak.us

> MIKE NAVARRE BOROUGH MAYOR

MEMORANDUM

TO:Gary Knopp, Assembly President
Members of the Kenai Peninsula Borough Assembly

THRU: Mike Navarre, Mayor P.O. Jun M.U. Craig Chapman, Director of Finance C Chapman Mark Fowler, Purchasing & Contracting Director

FROM: Doug Schoessler, Roads Director

DATE: April 17, 2012

SUBJECT: Resolution 2012-<u>037</u>, Road Service Area Capital Improvement Project: Golden Eagle Avenue and Chisik Street #C5GOL Contract Award and Allocation

On March 12, 2012, the Kenai Peninsula Borough Road Service Area formally solicited bids for Golden Eagle Avenue and Chisik Street Capital Improvement Project #C5GOL for completion in summer 2012. The invitation to bid was advertised in the Peninsula Clarion on March 12, 15 and 18, 2012.

On the due date of April 12, 2012, nine (9) bids were received and reviewed to ensure that all the specifications and delivery schedules were met. Attached is a copy of the bid tabulation sheet.

The low responsive bid was received from G & H Construction in the amount of \$84,291.50. The total costs for this project are \$124,645.00 which includes design services, contract services, inter-departmental charges, and contingencies.

The project award is submitted to the assembly for approval because the funds for CIPs have only been appropriated by the assembly but not yet allocated. This project has been approved through Road Service Area Resolution 2010-10, Approving the FY2011 Capital Improvement Projects.

This resolution authorizes the project to proceed, allocates funds to the project, and awards the project to the lowest, qualified, responsive, and responsible contractor.

FINANCI	E DEPARTMENT FUNDS VERIFIED
Amount: Acct. #	<u>\$124,645.00</u> <u>434.33950.9STIP.49999</u> <u>434.33950.11252.49999</u>
By: 225	13W Date: 4/18/12

KENAI PENINSULA BOROUGH PURCHASING & CONTRACTING

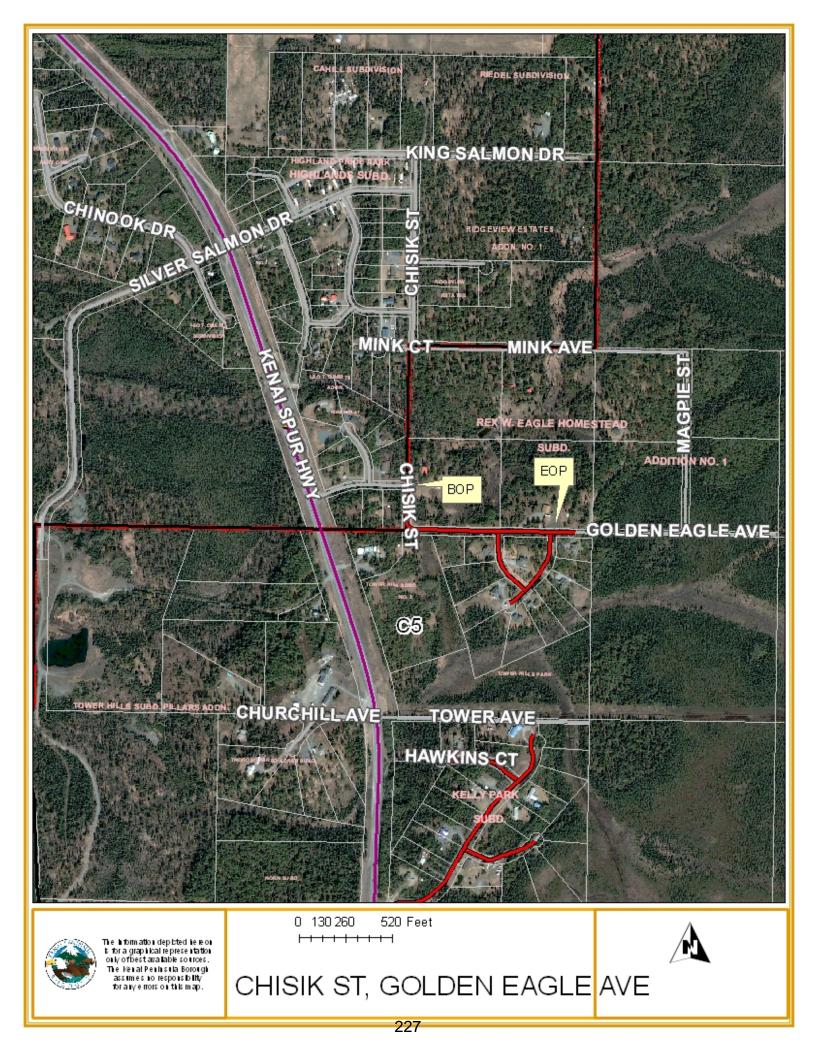
BID TAB FOR: ITB12-042 RSA 2012 CIP Golden Eagle Avenue & Chisik Street #C5GOL

	BASE BID
G&H Construction	\$84,291.50
Hammond Trucking	\$99,669.00
CIC Inc.	\$105,684.40
S&R Enterprises	\$99,348.00
Peninsula Construction	\$89,590.00
Glacier Construction	\$92,249.00
Foster Construction	\$98,540.00
Alaska RoadBuilders	\$103,738.00
Wolverine Supply	\$119,556.00
Engineers Estimate	\$99,245.00

DUE DATE: April 12, 2012 @ 4:00 PM

auch KPB OFFICIAL: ✓

Mark Fowler, Purchasing & Contracting Officer



Mayor 05/01/12

KENAI PENINSULA BOROUGH RESOLUTION 2012-038

A RESOLUTION SUPPORTING THE SEWARD/KENAI PENINSULA HIGHWAY TRANSPORTATION CORRIDOR SAFETY INITIATIVE

1	WHEREAS,	the Seward and Sterling highways are among the most critical and heavily
2		travelled traffic corridors in the State of Alaska; and
3	WHEREAS,	the Seward and Sterling highways provide access for all visitors and users to
4		Kenai Peninsula communities and state resources; and
5	WHEREAS,	geography, weather and roadway configurations combine to make the traffic
6		corridors from Anchorage to Seward and Homer very dangerous; and
7	WHEREAS,	a well-conceived, funded and implemented plan for upgrades and improvements
8		for the Seward and Sterling highways will result in fewer traffic accidents and
9		fatalities; and
10	WHEREAS,	improved traveling safety for our families, children, businesses and visitors is a
11		high priority;
12	NOW, THE	REFORE, BE IT RESOLVED BY THE ASSEMBLY OF THE KENAI
13	PENINSULA	BOROUGH:
14	SECTION 1.	That the Kenai Peninsula Borough Assembly supports convening a
15		comprehensive group of stakeholders committed to securing safe ground
16		transportation from Anchorage to Seward and the Kenai Peninsula.

- SECTION 2. That the Kenai Peninsula Borough Assembly supports preparation of a
 Memorandum of Agreement to define the objectives of the Stakeholder Group.
- SECTION 3. The Memorandum of Agreement shall be signed by all stakeholders and
 communicated to all pertinent local, state and federal agencies with special
 attention to those agencies responsible to take timely action.
- 6 SECTION 4. Citizen user groups will be educated regarding the extent of the problems and
 7 fully engaged in identifying and implementing solutions to the problem.
- 8 SECTION 5. A stakeholders' oversight group shall be formed to follow implementation of
 9 solutions to a timely conclusion.
- 10 **SECTION 6.** This resolution shall become effective immediately upon its adoption.

ADOPTED BY THE ASSEMBLY OF THE KENAI PENINSULA BOROUGH THIS 1ST DAY OF MAY, 2012.

Gary Knopp, Assembly President

ATTEST:

Johni Blankenship, Borough Clerk

Yes:

No:



144 North Binkley Street ● Soldotna, Alaska 99669-7520 Toll-free within the Borough: 1-800-478-4441 **PHONE**: (907) 262-4441 ● **FAX**: (907) 262-1892 www.borough.kenai.ak.us

> MIKE NAVARRE BOROUGH MAYOR

MEMORANDUM

TO:	Gary Knopp, Assembly President
	Members, Kenai Peninsula Borough Assembly

FROM: Mike Navarre, Mayor P.O. Jon M.N.

DATE: April 19, 2012

SUBJECT: Resolution 2012-<u>038</u>, supporting the Seward/Kenai Peninsula Highway Transportation Corridor Safety Initiative

The Kenai Peninsula Highway Transportation Corridor Safety Initiative resulted from a meeting organized by Senator Mark Begich on April 10, 2012, in the KPB Assembly chambers. Senator Begich encouraged the Kenai Peninsula Borough to participate in a group of stakeholders including state and local entities to prepare and implement a plan of action to improve the safety of the Seward Highway. Currently the geography, weather, and roadway configuration make the traffic corridor from Anchorage to Homer very dangerous resulting in an elevated number of accidents and fatalities each year.

The primary objective of this initiative is to provide a safe ground transportation corridor from Anchorage to Seward and the Kenai Peninsula including pedestrian access. To achieve the stated goals Senator Begich is encouraging interested parties to enter into a memorandum of agreement in which all parties agree to outline problems and solutions to mitigate the safety issues on the Seward and Sterling Highways starting with adoption of a resolution committing the borough to support the initiative.

The goal is to develop a plan with broad support from user groups, community groups and organizations, law enforcement agencies, state and federal transportation officials and local governments to improve traffic safety on major transportation corridors. Benefits could include identifying scheduled upgrades and timelines, coordinating state and federal resources, and focusing on and accelerating priority safety upgrades.

Your support of this resolution is appreciated.

Haggerty, Smith 05/01/12

KENAI PENINSULA BOROUGH RESOLUTION 2012-039

A RESOLUTION URGING THE NORTH PACIFIC FISHERY MANAGEMENT COUNCIL TO ADOPT MEASURES THAT REDUCE THE HALIBUT PROHIBITED SPECIES CATCH IN THE GULF OF ALASKA GROUNDFISH FISHERIES

1	WHEREAS,	limits on halibut bycatch, which is a Prohibited Species Catch, in the Gulf of
2		Alaska groundfish fisheries have not been significantly changed since 1989; and
3	WHEREAS,	currently there is a halibut bycatch limit of 2,300 metric tons in the Gulf of
4		Alaska—or just over 5 million pounds; and
5	WHEREAS,	a maximum reduction in the halibut Prohibited Species Catch limit of 15 percent
6		is being considered by the North Pacific Fishery Management Council for final
7		action in June 2012; and
8	WHEREAS,	exploitable biomass, the portion of the halibut population that is available for
9		harvest, has declined by 58 percent over the past decade; and
10	WHEREAS,	every pound of halibut caught as bycatch results in a direct loss of yield and
11		spawning biomass of the halibut resource; and
12	WHEREAS,	cuts in catch limits have and will continue to have dramatic effects on Kenai
13	·	Peninsula Bouough fisheries, businesses, economies and communities that depend
14		on the halibut resource; and
15	WHEREAS,	halibut play a key role in the economy of the Kenai Peninsula Borough;

NOW, THEREFORE, BE IT RESOLVED BY THE ASSEMBLY OF THE KENAI PENINSULA BOROUGH:

- SECTION 1. That the Kenai Peninsula Borough Assembly urges the North Pacific Fishery
 Management Council to take meaningful final action now by reducing Gulf of
 Alaska halibut bycatch by at least 15 percent.
- 6 SECTION 2. That copies of this resolution be provided to Governor Sean Parnell and all
 7 members of the North Pacific Fishery Management Council.
- 8 **SECTION 3.** That this resolution takes effect immediately upon its adoption.

9 ADOPTED BY THE ASSEMBLY OF THE KENAI PENINSULA BOROUGH THIS 1ST 10 DAY OF MAY, 2012.

Gary Knopp, Assembly President

ATTEST:

Johni Blankenship, Borough Clerk

Yes:

No:

Kenai Peninsula Borough Assembly

144 North Binkley Street Soldotna, AK 99669 Phone 907-714-2160 Fax 907-714-2388

Gary Knopp, Assembly President Charlie Pierce, Vice President

MEMORANDUM

TO:Gary Knopp, Assembly PresidentKenai Peninsula Borough Assembly Members

Mako Haggerty, Assembly Member Mako Hazar Bill Smith, Assembly Sill Salar FROM:

DATE: May 1, 2012

RE: Resolution 2012-039, Urging the North Pacific Fishery Management Council to Adopt Measures that Reduce the Halibut Prohibited Species Catch in the Gulf of Alaska Groundfish Fisheries

The groundfish fishery in the Gulf of Alaska can be a very unselective fishery, especially with the trawl gear type. Unfortunately there has been little change in the restrictions of by-catch for the last 20 years. The removal of millions of juvenile halibut by the trawl fishery has had an adverse impact on the recruitment of halibut into our commercial and charter fisheries.

For several years now there has been a growing tension between the commercial halibut fleet and the charter fleet over halibut allocation. Homer and Seward have been in the top ports for halibut landings for years. The charter fleet that operates out of Ninilchik, Homer, Seldovia and Seward are key components to a vibrant summer tourism economy. Both of these fisheries are very important to the economy of the Kenai Peninsula.

This reduction of halibut catch has pitted fleet against fleet, neighbor against neighbor, creating an unworkable relationship with the various user-groups that operate out of our harbors here on the Kenai Peninsula.

This resolution urges the North Pacific Fishery Management Council to take a small step toward ending that tension.

Your consideration is appreciated.

Mayor 05/01/12

KENAI PENINSULA BOROUGH RESOLUTION 2012-040

A RESOLUTION AUTHORIZING COMMUNITY REVENUE SHARING PROGRAM EXPENDITURES FOR THE UNINCORPORATED COMMUNITY OF NANWALEK

1	WHEREAS,	the State Legislature has provided funding to municipalities and unincorporated
2		communities through the Community Revenue Sharing Program (hereinafter
3		referred to as "Program"); and

WHEREAS, AS 29.60.865 and 3 AAC 180.070 requires the assembly of a borough or unified
municipality to adopt a resolution identifying those unincorporated communities
located within their municipal boundaries that the assembly determines meet the
Program eligibility criteria established under AS 29.60.865, AS 29.60.879, and 3
AAC 180.110; and

- 9 WHEREAS, the Program allows funds to be used for any public purpose at the discretion of 10 the local governing body and as allowed by State statutes and borough code; and
- WHEREAS, the assembly approved the program eligibility requirements for Nanwalek by way
 of Resolutions 2009-029, 2010-025 and 2011-043; and

WHEREAS, the assembly approved acceptance of Program funds to a project contingency
 account through enactment of Ordinances 2009-19-06, 2010-19-14, 2011-19-06
 and 2011-19-56; and

WHEREAS, Project GRAD, a non-profit organization in Nanwalek has submitted a grant
 application to fund public projects in the community;

NOW, THEREFORE, BE IT RESOLVED BY THE ASSEMBLY OF THE KENAI PENINSULA BOROUGH:

- SECTION 1. That the Mayor is authorized to enter into a grant agreement and any other
 documents necessary to disburse the Community Revenue Sharing program funds
 for public projects to the unincorporated community of Nanwalek.
- 6 SECTION 2. That Project GRAD, a nonprofit organization representing the unincorporated
 7 community of Nanwalek, shall enter into a grant agreement with the borough in
 8 the amount of \$65,545 prior to receipt of any revenue sharing funds.
- 9 **SECTION 3.** This resolution shall become effective immediately upon adoption.

10 ADOPTED BY THE ASSEMBLY OF THE KENAI PENINSULA BOROUGH THIS 1ST 11 DAY OF MAY, 2012.

Gary Knopp, Assembly President

ATTEST:

Johni Blankenship, Borough Clerk

Yes:

No:



Grants Management

144 N. Binkley Street • Soldotna, AK 99669 (907)714-2153 • Fax (907)714-2377 • bahlberg@borough.kenai.ak.us

MEMORANDUM

MIKE NAVARRE BOROUGH MAYOR

- **TO:** Gary Knopp, Assembly President Members of the Assembly
- **THRU:** Mike Navarre Mayor **P.O.** for M.N. Craig Chapman, Director of Finance Chappen
- **FROM:** Brenda Ahlberg, Community & Fiscal Projects Manager

DATE: April 19, 2012

SUBJECT: Resolution 2012-<u>040</u>, authorizing Community Revenue Sharing Program expenditures for the unincorporated community of Nanwalek

The Alaska State Legislature has approved funding to municipalities and unincorporated communities through the Community Revenue Sharing Program ("Program"). The borough awards the funds to eligible nonprofits or tribal entities that reside within the unincorporated communities for the purpose of completed public projects that benefit the residents.

For fiscal years FY10, FY11 and FY12, funds have been available to the community of Nanwalek:

FY10	\$19,604	O2009-19-06
FY11	\$19,604	O2010-19-14
FY12	\$19,604	O2011-19-06
FY12	6,733	O2011-19-56
		one-time proportional payment
	\$65,545	TOTAL

During this fiscal year the borough has made positive contacts with eligible entities to explain the Program benefits and accounting obligations. On March 26, 2012, a public meeting was held to discuss possible projects to be completed and a deadline of April 16, 2012, was established to submit Program applications. Applications were given to Nanwalek Tribal Council and Project GRAD.

Project GRAD, a nonprofit organization in Nanwalek, was the only entity to submit an

application. They will conduct after school educational programs for local youth, provide resources for the community library and assist students in the Native Youth Olympics. Upon resolution adoption, the borough will enter into agreement with Project GRAD, awarding the organization \$65,545 for the youth program.

FINANCE DEPARTMENT FUNDS VERIFIED スフリ、GUG10.10 Rev. 43011 Acct. No. ユコレ、GUG10.11 Rev. 435711 Acct. No. ユコレ、GUG10.12 Rev. 43501
Amount \$65.545.00
By: (BU) Date: 4/19/12

Introduced by: Date: Action: Vote: Mayor 05/01/12

KENAI PENINSULA BOROUGH RESOLUTION 2012-041

A RESOLUTION AUTHORIZING UNEXPENDED FUNDS FROM THE PORT GRAHAM LANDFILL FEASIBILITY STUDY CAPITAL PROJECT BE TRANSFERRED TO THE CENTRAL PENINSULA LANDFILL TRUCK SCALE REPLACEMENT CAPITAL PROJECT TO COVER COST IN EXCESS OF THE BUDGETED AMOUNT

- WHEREAS, Ordinance 2012-19 appropriated \$250,000 for replacement of the scale at the
 Central Peninsula Landfill; and
- WHEREAS, the Kenai Peninsula Borough Capital Projects Department solicited and received
 two (2) bids for replacement of the scale at the Central Peninsula Landfill; and
- 5 WHEREAS, the bids have been reviewed by Capital Projects personnel; and the low 6 responsive bid was submitted by Endries Company in the amount of \$286,500; 7 and
- 8 WHEREAS, the total estimated cost including contingency and project management is now 9 estimated at \$310,000; and
- WHEREAS, \$185,000 was previously appropriated for the Port Graham Landfill feasibility
 study and the project has been completed; the resulting unspent funds of
 \$117,232 are available for transfer to cover cost on other projects; and
- WHEREAS, KPB 5.04.100 requires that transfers in excess of 5 percent of the project cost be
 approved by resolution;

NOW, THEREFORE, BE IT RESOLVED BY THE ASSEMBLY OF THE KENAI PENINSULA BOROUGH:

SECTION 1. That \$60,000 in unexpended funds from the Port Graham Landfill Feasibility
 Solid Waste Capital Project No. 411.32220.11PTG.49999 are transferred to Solid
 Waste Capital Projects No. 411.32122.12SCL.49999 for construction cost
 associated with the replacement of the scale at the Central Peninsula Landfill
 Capital Project.

8 **SECTION 2.** That this resolution takes effect immediately upon its adoption.

9 ADOPTED BY THE ASSEMBLY OF THE KENAI PENINSULA BOROUGH THIS 1ST 10 DAY OF MAY, 2012.

Gary Knopp, Assembly President

ATTEST:

Johni Blankenship, Borough Clerk

Yes:

No:

Absent:



144 North Binkley Street ● Soldotna, Alaska 99669-7520 Toll-free within the Borough: 1-800-478-4441 **PHONE**: (907) 262-4441 ● **FAX**: (907) 262-1892 www.borough.kenai.ak.us

> MIKE NAVARRE BOROUGH MAYOR

MEMORANDUM

TO: Gary Knopp, Assembly President Members, Kenai Peninsula Borough Assembly

THRU: Mike Navarre, Mayor \mathcal{R} . \mathcal{O} . \mathcal{M} . \mathcal{M} . \mathcal{N} .

FROM: Craig C. Chapman, Director of Finance Chap-Jack Maryott, Director of Solid Waste M Kevin Lyon, Capital Projects Director 737

DATE: April 19, 2012

 \mathcal{L}

SUBJECT: Resolution 2012-<u>041</u>, replacement of the scale at the Central Peninsula Landfill

As part of the FY2012 Solid Waste Capital Budget \$250,000 was appropriated for replacement of the scale at the Central Peninsula Landfill.

The Kenai Peninsula Borough Capital Projects Department issued an request for proposals for this project and two bids were received. The low responsive bid was submitted by Endries Company in the amount of \$286,500. Including project management and contingency, the total cost of this project is now estimated to be \$310,000.

Funds in the amount of \$185,000 were previously appropriated for the Port Graham Landfill Feasibility Study. Once the site investigation was completed at the identified site, it was determined there was not enough suitable land inside the 160 acre footprint, due to unsuitable soil conditions and problems with surface water. At that point the contract cancelled and the project was considered completed. The resulting unspent funds of \$117,232 are available for transfer to cover cost on other projects.

This resolution is requesting that \$60,000 of the unspent funds from the Port Graham Landfill Feasibility project be transferred to the Central Peninsula Landfill Scale Replacement project.

239

FINANCE DEPARTMENT FUNDS VERIFIED
Acct. No. <u>411, 32220, 11 PTG. 4999</u> 9 Amount 9 (a0, 000.0D
By: Date:/19/12_

Introduced by: Date: Hearing: Action: Vote: Mayor 05/01/12 06/05/12

KENAI PENINSULA BOROUGH ORDINANCE 2011-19-86

AN ORDINANCE ACCEPTING AND APPROPRIATING A GRANT IN THE AMOUNT OF \$432,837 FROM THE STATE OF ALASKA DIVISION OF HOMELAND SECURITY AND EMERGENCY MANAGEMENT ON BEHALF OF THE ROAD SERVICE AREA TO COMPLETE A CATCH BASIN AND CULVERT DRAINAGE PROJECT

WHEREAS, the Federal Emergency Management Agency, Hazard Mitigation Grant Program
 (HMGP) is a statewide competitive grant program that makes federal pass through awards to eligible applicants for critical mitigation projects that limit the
 loss to life and property in the event of future disasters; and

- 5 WHEREAS, the HMGP application requirements for projects are intensive, including 6 submission of detailed and thorough scopes of work, comprehensive cost 7 estimates with supporting documentation, environmental/historic preservation 8 plans, and demonstration that the project is technically feasible and ready to 9 implement; and
- WHEREAS, the borough applied for HMGP funds on behalf of the Road Service Area to
 complete a catchment basin and culvert project in the Lowell Point area; and
- WHEREAS, notice has been received from the Alaska Division of Homeland Security and
 Emergency Management that a grant in the amount of \$432,837 has been awarded
 to the borough on behalf of the service area for the project; and
- WHEREAS, at its meeting on April 10, 2012, the Road Service Area Board passed a motion
 recommending grant acceptance;

NOW, THEREFORE, BE IT ORDAINED BY THE ASSEMBLY OF THE KENAI PENINSULA BOROUGH:

SECTION 1. That the mayor is authorized to accept, on behalf of the Road Service Area, a Hazard Mitigation Grant from the Alaska Division of Homeland Security and Emergency Management in the amount of \$432,837 for a drainage and culvert project in the Lowell Point area and is authorized to execute a grant agreement and any other documents deemed necessary to accept and expend the grant and to fulfill the intents and purposes of this ordinance.

9 SECTION 2. That funds in the amount of \$432,837 are appropriated to
10 434.33950.18436.49999, a project account.

- SECTION 3. That due to the length and nature of this project, the appropriations established
 through this ordinance shall not lapse at the end of any particular fiscal year.
- 13 SECTION 4. This ordinance shall become effective immediately upon its enactment.

14 ENACTED BY THE ASSEMBLY OF THE KENAI PENINSULA BOROUGH THIS * 15 DAY OF * 2012.

Gary Knopp, Assembly President

ATTEST:

Johni Blankenship, Borough Clerk

Yes:

No:

Absent:



Road Service Area

MEMORANDUM

TO:	Gary Knopp, Assembly President	Mike Navarre BOROUGH MAYOR
THRU:	Members of the Kenai Peninsula Borough Assembly Mike Navarre, Mayor P.O. for U.U. Craig Chapman, Finance Director C.Chappen Brenda Ahlberg, Community & Fiscal Projects Manager	
FROM:	Doug Schoessler, RSA Director	
DATE:	April 16, 2012	
SUBJECT:	Ordinance 2011-19- <u>36</u> , accepting and appropriating a gran \$432,837 from the State of Alaska Division of Homeland Se Emergency Management on behalf of the Road Service Area basin and culvert drainage project	curity and

The borough applied for funds through the Federal Emergency Management Agency, Hazard Mitigation Grant Program to complete a drainage and culvert project in the Lowell Point area. Award notification in the amount of \$432,837 was recently received from the Alaska Division of Homeland Security & Emergency Management.

The project, located on Beach Drive, consists of a catchment basin and outflow culvert system that will improve water conveyance from a section of the road that is regularly flooded due to heavy rain storms, snow melt and tidal surges.

At its meeting of April 10, 2012, the Road Service Area (RSA) board passed a motion recommending acceptance of the grant. The project performance period ends February 2013. Henry Knackstedt, RSA Road Engineer/Project Engineer, is the project manager and will provide grant oversight and project completion.

Attachments: award notification

FINANCE DEPARTMENT
Acct. No. <u>434,33750,18436,49999</u>
Amount <u>N/A</u> By: <u>CBW</u> Date: <u>4/18/12</u>

U.S. Department of Homeland Security Region X 130 228th Street, SW Bothell, WA 98021-9796



April 2, 2012

John W. Madden, Director Division of Homeland Security and Emergency Management Alaska Department of Military and Veteran Affairs P.O. Box 5750 Fort Richardson, Alaska 99505-5750

RE: Hazard Mitigation Grant Program (HMGP) for DR-1843-AK Approval of Project 1843-6-R – Amendment #1 - KPB Beach Drive Catchment Basin and Culvert Project

Dear Mr. Madden:

The U.S. Department of Homeland Security's Federal Emergency Management Agency (FEMA) Region 10 has obligated additional funding for the Kenai Peninsula Borough Beach Drive Catchment Basin and Culvert project submitted under the HMGP for Disaster DR-1843-AK. This Kenai Peninsula Borough Beach Drive Catchment Basin and Culvert project will direct storm water flooding from Beach Drive to the Resurrection Bay, creating necessary drainage and conveyance that will alleviate road damage and/or improve road use for residents and emergency or other critical services. The original award inadvertently excluded the costs associated with Pre-Award Administrative Costs and Project Management Costs. The correction adds an additional \$12,770.00 to the overall budget, with \$9,578.00 being Federal Funds.

Total Project Cost:	\$432,837.00
Federal share (75%):	\$324,628.00
State match (25%):	\$108,209.00

The project was originally approved on February 16, 2012. The Period of Performance is 36 months, to February 16, 2015. The new Obligation was made on March 16, 2012, and the paperwork is enclosed. The Terms and Conditions of the original award remain in effect.

For further assistance, please contact Sonny Kunchick at (425) 949-2012.

Sincerely,

ustan, Acting DD

Mark Carey, Director Mitigation Division

Enclosures

SK:bb

cc: Pat Contraro, FEMA GPD Ann Gravier, SHMO AK DHS & EM Brent Nichols, AK DHS & EM

www.fema.gov

Introduced by:
Date:
Hearing:
Action:
Vote:

McClure 05/01/12 06/05/12

KENAI PENINSULA BOROUGH ORDINANCE 2012-13

AN ORDINANCE STATING NON-OBJECTION TO THE LOWELL POINT VOLUNTEER FIRE DEPARTMENT BEING RECOGNIZED BY THE STATE AS A VOLUNTEER FIRE DEPARTMENT TO PROVIDE FIRE PROTECTION IN THE LOWELL POINT AREA OF THE KENAI PENINSULA BOROUGH

1	WHEREAS,	fire departments located within the boundaries of recognized municipalities are
2		required by 13 AAC 52.030 to be authorized by municipal ordinance to perform
3		their duties in order to be registered by the state; and
4	WHEREAS,	the Lowell Point Volunteer Fire Department was registered with the state under
5		the auspices of the Lowell Point Emergency Service Area; and
6	WHEREAS,	the Lowell Point Emergency Service Area will be abolished effective July 1, 2012
7		as approved by the voters in the October 4, 2011 general election;
8	WHEREAS,	once the service area is abolished, the Lowell Point Volunteer Fire Department
9		will need authorization from the Kenai Peninsula Borough to continue to provide
10		services; and
11	WHEREAS,	in 2005 the State of Alaska accepted Kenai Peninsula Borough Ordinance 2005-
12		42 for purposes of 13 AAC 52.030, in which the borough stated its non-objection
13		to numerous other volunteer fire departments located in the borough but having
14		no affiliation with the borough; and

WHEREAS, while the Lowell Point Volunteer Fire Department will have no affiliation with
 the Kenai Peninsula Borough after the service area is abolished, the Kenai
 Peninsula Borough has no objection to the existence of this fire department or to
 its provision of fire protection services within the Kenai Peninsula Borough;

5 NOW, THEREFORE, BE IT ORDAINED BY THE ASSEMBLY OF THE KENAI 6 PENINSULA BOROUGH:

- SECTION 1. The Kenai Peninsula Borough Assembly has no objection to the Lowell Point
 Volunteer Fire Department registering with the Alaska State Department of Public
 Safety, Division of Fire Protection as a volunteer fire department within the Kenai
 Peninsula Borough.
- 11
- SECTION 2. That nothing in this ordinance shall be construed to impose any relationship whatsoever between this fire department and the Kenai Peninsula Borough, and the borough assumes no responsibility whatsoever for its acts or omissions. This ordinance is adopted solely to substantially comply with 13 AAC 52.030(a) to enable this fire department to register with the State of Alaska.
- 17 **SECTION 3.** That this ordinance takes effect July 1, 2012.

18 ENACTED BY THE ASSEMBLY OF THE KENAI PENINSULA BOROUGH THIS * 19 DAY OF * 2012.

Gary Knopp, Assembly President

ATTEST:

Johni Blankenship, Borough Clerk

Yes:

No:

Absent:

Kenai Peninsula Borough Assembly

144 North Binkley Street Soldotna, AK 99669 Phone 907-714-2160 Fax 907-714-2388

Gary Knopp, Assembly President Charlie Pierce, Vice President

MEMORANDUM

TO: Gary Knopp, Assembly President Kenai Peninsula Borough Assembly Members

Sue McClure, Assembly member $\beta_{for} \neq M$. FROM:

DATE: May 1, 2012

RE: Ordinance 2012-13, Stating Non-Objection to the Lowell Point Volunteer Fire Department Being Recognized by the State as a Volunteer Fire Department to Provide Fire Protection in the Lowell Point Area of the Kenai Peninsula Borough

The Lowell Point Emergency Service Area will be abolished effective July 1, 2012. After that date, the Lowell Point Volunteer Fire Department plans to continue providing fire rescue and protection services to the Lowell Point community. Alaska regulations require that fire departments operating within a municipality be authorized by municipal ordinance to perform their duties in the municipality. However, once the service area is abolished the borough will not have the authority to "authorize" this volunteer fire departments in the borough were situation arose in 2005 when several other volunteer fire departments in the borough were notified that they needed our authorization to provide services. The state accepted Ordinance 2005-42 in which the borough assembly stated its non-objection to the operation of these volunteer fire departments in the borough.

This proposed ordinance is similar to Ordinance 2005-42 and will enable the Lowell Point Volunteer Fire Department to be fully registered with the state in compliance with 13 AAC 52.030.

Your favorable consideration would be appreciated.

Introduced by:
Date:
Hearing:
Action:
Vote:

Mayor 05/01/12 06/05/12

KENAI PENINSULA BOROUGH ORDINANCE 2012-14

AN ORDINANCE AMENDING KPB 16.20.010 TO REVISE THE LEGAL DESCRIPTION OF THE KACHEMAK EMERGENCY SERVICE AREA BOUNDARY TO MAKE IT CONSISTENT WITH THE RECENTLY AMENDED KACHEMAK CITY BOUNDARY LEGAL DESCRIPTION DUE TO ANNEXATION

1	WHEREAS,	on September 15, 2011, the Local Boundary Commission approved annexation
2		of approximately 50 acres of land by the City of Kachemak; and
3	WHEREAS,	on February 9, 2012, the annexation was made effective based on notification of
4		non-objection to the Local Boundary Commission by the U.S. Justice
5		Department; and
6	WHEREAS,	a portion of the northern City of Kachemak boundary is shared with a portion of
7		the southern Kachemak Emergency Service Area boundary; and
8	WHEREAS,	on April 2, 2012, a Certificate of Amended Boundaries of the City of Kachemak
9		was approved by the Alaska Department of Commerce, Community, and
10		Economic Development, which revised the legal description of the City of
11		Kachemak boundary; and
12	WHEREAS,	it is necessary for the Kenai Peninsula Borough to adopt an amended legal
13		description for the Kachemak Emergency Service Area boundary;
14	WHEREAS,	in accordance with law, the Kachemak Emergency Service Area boundary
15		should be amended to align with the new City of Kachemak boundary to prevent
16		the duplication of services and taxation;

1	NOW, THERI	EFORE, BE IT ORDAINED BY THE ASSEMBLY OF THE KENAI
2	PENINSULA E	3OROUGH:
3	SECTION 1. T	That KPB 16.20.010 is amended to read as follows:
4	1	.6.20.010 Boundaries.
5	Т	There is established a service area within the borough designated as the
6	"]	Kachemak Emergency Service Area" in that portion of the borough described as
7	a	ll the following referenced to the Seward Meridian, Alaska:
8	В	Beginning at the north 1/16 line of section 35, T5S, R15W, and the mean high
9	W	vater line on the westerly shore of Cook Inlet;
10	Т	Thence Easterly along the 1/16 line to the north 1/16 corner common to section 32
11	a	nd 33, T5S, R14W;
12	Т	hence north along the section line to the intersection of the thread of Anchor
13	R	liver;
14	Т	hence easterly along the thread of Anchor River to the point of intersection with
15	th	ne line common to section 36, T4S, R12W and section 31, T4S, R11W;
16	T	hence north to the Northwest corner of T4S, R11W;
17	T	hence east along the township line to the section corner common to section 35
18	ar	nd 36, T3S, R11W, and section 1 and 2, T4S, R11W;
19	T	hence north to the section corner common to section 1, 2, 11, and 12, T3S,
20	R	11W;

1	Thence east to the section corner common to section 5, 6, 7, and 8, T3S, R9W;
2	Thence south to the section corner common to section 19, 20, 29, and 30, T3S,
3	R9W;
4	Thence southeasterly on a projected line toward the section corner common to
5	section 28, 29, 32 and 33, T3S, R9W to the thread of the Fox River;
6	Thence southwesterly along the thread of the Fox River to the Mean High Water
7	Line of the Kachemak Bay;
8	Thence southwesterly along the Mean High Water Line also being the north shore
9	of Kachemak Bay to intersection of T6S, R12W, and T6S, R13W also being
10	Kachemak City east boundary;
11	Thence north along the Kachemak City boundary to the south 1/16 corner
12	common to section 1, T6S, R13W, and section 6, T6S, R12W;
13	Thence west along the Kachemak City boundary to the center south 1/16 corner
14	[COMMON TO] <u>of</u> Section 1, [AND 2], T6S, R13W;
15	Thence north to the center 1/4 corner of Section 1, T6s, R13W,
16	Thence west to the center west 1/16 corner of Section 1, T6S, R13W,
17	Thence south to the northeast corner of Tract A-1 Deitz Home Estates No. 12,
18	Thence along the northerly boundary of said Tract A-1 to the northwest corner of
19	said Tract A-1, on the easterly edge of China Poot St. Right-of-Way,

250

1 2	Thence along said easterly edge of China Poot St. along a non-tangent curve 74.14 feet,
3	Thence crossing said China Poot St. Right-of-Way to the southeast corner of
4	Tract A-3 Deitz Home Estates No. 13,
5	Thence southwesterly along the southern boundary of said Tract A-3 to the
6	northwest corner of Lot 4 Deitz Home Estates No. 4,
7 8	Thence southeasterly along the western boundary of said Lot 4 to the north edge of Deitz Lane Right-of-Way,
9 10	Thence southwesterly along the northern edge of said Right-of-Way to the south 1/16 corner common to Sections 1 and 2, T6S, R13W,
11 12	Thence south along the Kachemak City boundary to the section corner common to section 1, 2, 11, and 12, T6S, R13W;
13	Thence west to the W-W-E 1/256 corner common to Sections 3, 10, T6S, R13W;
14	Thence south to the C-W-E-NE 1/256 of Section 10, T6S, R13W;
15	Thence west to northwest 1/16 corner of Section 10, T6S, R13W;
16	Thence north to the north edge of Skyline Drive right-of-way;
17	Thence southwesterly along the north edge of Skyline Drive right-of-way to the
18	intersection of the north 1/16 line of Section 10, T6S, R13W;
19	Thence west to the northwest 1/16 corner of Section 9, T6S, R13W;

1	Thence north to the west 1/16 corner common to Sections 4, 9, T6S, R13W;
2	Thence west to the section corner common to Sections 4, 5, 8, 9, T6S, R13W;
3	Thence south to the $\frac{1}{4}$ corner common to Sections 8, 9, T6S, R13W;
4	Thence west to the center east 1/16 corner of Section 8, T6S, R13W;
5	Thence south to the north edge of Skyline Drive right-of-way;
6	Thence southwesterly along the north edge of Skyline Drive to the intersection of
7	the south 1/16 line of Section 8, T6S, R13W;
·	
8	Thence west to the west 1/16 corner of Sections 7, 8, T6S, R13W;
9	Thence north to the N-N-N 1/256 corner of Sections 7, 8, T6S, R13W;
10	Thence east to the C-N-N-NW 1/256 corner of Section 8, T6S, R13W;
11	Thence south to the C-N-NW 1/64 corner of Section 8, T6S, R13W;
12	Thence east to the N-CN 1/64 corner of Section 8, T6S, R13W;
13	Thence north to the ¹ / ₄ corner common to Sections 5, 8, T6S, R13W; Thence east
13	to the W-E 1/64 corner common to Sections 5, 8, T6S, R13W;
- •	· ··· · · · · · · · · · · · · ·
15	Thence north to the SW-SE 1/64 corner of Section 5, T6S, R13W;
16	Thence west to the S-SC 1/64 corner of Section 5, T6S, R13W;
17	Thence south to the C-S-S-SW 1/64 corner of Section 5, T6S, R13W;

1	Thence west to the C-S-S-SW 1/256 corner of Section 5, T6S, R13W;
2	Thence north to the C-S-SW 1/64 corner of Section 5, T6S, R13W;
3	Thence west to the S-S 1/64 corner common to Sections 5, 6, T6S, R13W;
4	Thence north to the N-S-S 1/256 corner common to Sections 5, 6, T6S, R13W;
5	Thence west to the C-N-S-SE 1/256 corner of Section 6, T6S, R13W;
6	Thence south to the north edge of Crossman Road right-of-way;
7 8	Thence southwesterly along the north edge of Crossman Road right-of-way to the intersection of the north edge of Skyline Drive right-of-way;
9 10	Thence southwesterly along the north edge of Skyline Drive right-of-way to the Section line common to Sections 7, 12, T6S, R14W;
11 12	Thence south along the section line to the section corner common to Sections 12, 13, T6S, R14W and Sections 7, 18, T6S, R13W;
13	Thence west to the west 1/16 corner common to Sections 12, 13, T6S, R14W;
14	Thence south to the northwest 1/16 corner of Section 13, T6S, R14W;
15	Thence west to the north 1/16 corner of Sections 15, 16, T6S, R14W;
16 17	Thence south along the section line to the intersection of the Mean High Water Line of Cook Inlet;

1 Thence Northwesterly along the Mean High Water Line and the Cook to 2 intersection of the north 1/16 line of section 35, T5S, R15W, the point of 3 beginning.

- 4 **SECTION 2.** That this ordinance takes effect immediately upon its enactment.
- 5 ENACTED BY THE ASSEMBLY OF THE KENAI PENINSULA BOROUGH THIS *
 6 DAY OF * 2012.

Gary Knopp, Assembly President

ATTEST:

Johni Blankenship, Borough Clerk

Yes:

No:

Absent:



144 North Binkley Street ● Soldotna, Alaska 99669-7520 Toll-free within the Borough: 1-800-478-4441 **PHONE**: (907) 262-4441 ● **FAX**: (907) 262-1892 www.borough.kenai.ak.us

> MIKE NAVARRE BOROUGH MAYOR

MEMORANDUM

TO: Gary Knopp, Assembly President Members, Kenai Peninsula Borough Assembly

THRU: Mike Navarre, Mayor MN Max Best, Director of Planning

FROM: Crista Cady, Planner &

- **DATE:** April 19, 2012
- **SUBJECT:** Ordinance 2012-14, amending KPB 16.20.010 to revise the legal description of the Kachemak Emergency Service Area boundary to make it consistent with the recently amended Kachemak City boundary legal description due to annexation

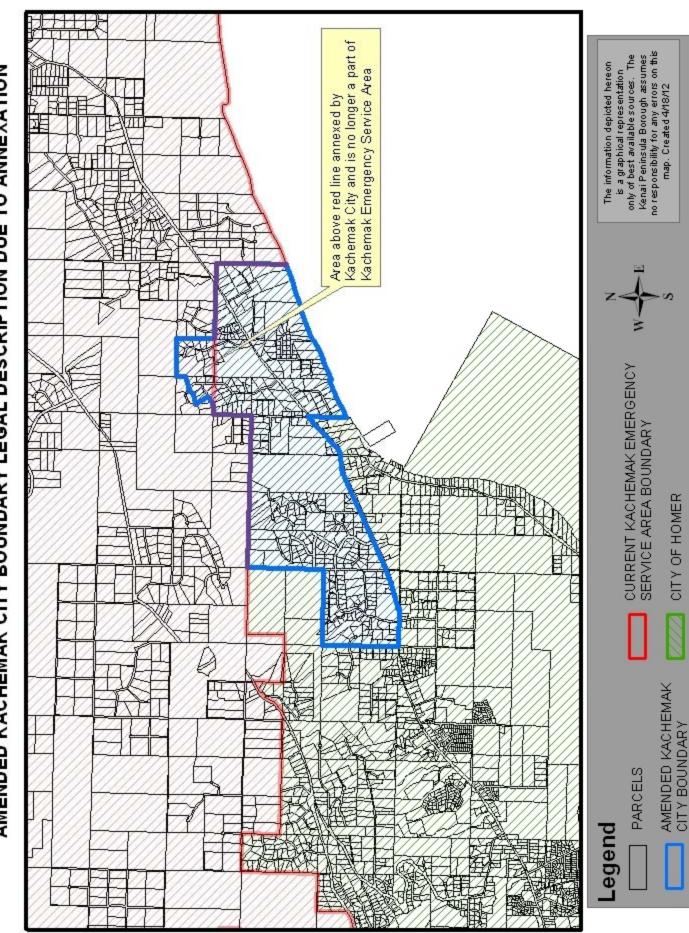
On September 15, 2011, the Local Boundary Commission of Alaska approved annexation of approximately 50 acres of land by the City of Kachemak. On February 9, 2012, the annexation was made effective based on notification of non-objection to the Local Boundary Commission by the U. S. Justice Department. A portion of the northern City of Kachemak boundary is shared with a portion of the southern Kachemak Emergency Service Area boundary. On April 2, 2012, a Certificate of Amended Boundaries of the City of Kachemak was approved by the Alaska Department of Commerce, Community, and Economic Development, which revised the legal description of the City of Kachemak boundary.

It is necessary for the Kenai Peninsula Borough to adopt an amended legal description for the Kachemak Emergency Service Area boundary. In accordance with law, the Kachemak Emergency Service Area boundary should be amended to align with the new City of Kachemak boundary to clarify local services and taxation issues.

Your consideration of this corrected legal description is appreciated.

Kenai Peninsula Borough Assembly Ordinance 2012-14

KACHEMAK EMERGENCY SERVICE AREA BOUNDARY TO MAKE IT CONSISTENT WITH THE RECENTLY AN ORDINANCE AMENDING KPB 16.20.010 TO REVISE THE LEGAL DESCRIPTION OF THE AMENDED KACHEMAK CITY BOUNDARY LEGAL DESCRIPTION DUE TO ANNEXATION



Introduced by: Date: Hearings: Action: Vote:

KENAI PENINSULA BOROUGH ORDINANCE 2012-19

AN ORDINANCE APPROPRIATING FUNDS FOR FISCAL YEAR 2013

1	WHEREAS,	Alaska Statute 29.35.100 and KPB 05.04.020 require that the mayor present a
2		budget proposal to the assembly for the next fiscal year during or prior to the
3		eighth week preceding the first day of the fiscal year; and

WHEREAS, the assembly is empowered with making appropriations for the General Fund, the
Special Revenue Funds, the Debt Service Funds, the Capital Projects Funds, the
Enterprise Funds, and the Internal Service Funds of the borough;

NOW, THEREFORE, BE IT ORDAINED BY THE ASSEMBLY OF THE KENAI PENINSULA BOROUGH:

9 SECTION 1. That \$73,104,303 is appropriated in the General Fund for the fiscal year
 10 beginning July 1, 2012 and ending June 30, 2013 as follows:

11	General Government Operations	\$16,852,574
12	Transfer to School District for Operations and In-kind Services	43,500,000
13	Transfer to School Debt Service	2,571,245
14	Transfer to Special Revenue Funds:	
15	Solid Waste	8,043,557
16	Post Secondary Education	667,189
17	Land Trust Fund	57,692
18	911 Communications Fund	309,065
19	Nikiski Senior Service Area	52,981
20	Transfer to Capital Projects Funds:	

1,050,000

School Revenue

2

SECTION 2.

3		operations purposes and in-kind services:	
4		A. Local Effort	\$34,306,586
5		B. Maintenance	7,038,861
6		C. School District Utilities	81,145
7		D. School District Insurance	1,884,254
8		E. School District Audit	60,000
9		F. Custodial Services	<u>129,1</u> 54
10		Total Local Contribution per AS 14.17.410	\$ <u>43,500,000</u>
10			Φ <u>13,200,000</u>
11	SECTION 3.	Disbursements from Section 2 item (A) shall be made mor	uthly, and only as
12		needed to supplement other revenues available and receiv	ed by the school
13		district to fund the operations portion of the school dist	trict budget. Any
14		available balance remaining at the end of the fiscal year shall	then be disbursed
15		to the school district, provided that the total amount disburse	d shall not exceed
16		the amount allowed under AS 14.17.410 as determined after	actual enrollment
17		numbers are known.	
18	SECTION 4.	That the appropriations for the Special Revenue Funds for	or the fiscal year
19		beginning July 1, 2012 and ending June 30, 2013 are as follow	/S:
20		Nikiski Fire Service Area	\$4,093,126
21		Bear Creek Fire Service Area	382,011
22		Anchor Point Fire and Emergency Medical Service Area	579,093
23		Central Emergency Service Area	7,921,471
24		Central Peninsula Emergency Medical Service Area	8,716
25		Kachemak Emergency Service Area	907,770
26		Seward Bear Creek Flood Service Area	263,597

The following is appropriated to the school fund from local sources for

1		911 Communications	1,884,300
2		Kenai Peninsula Borough Road Service Area	6,255,036
3		Engineer's Estimate Fund	2,000
4		North Peninsula Recreation Service Area	1,601,493
5		Seldovia Recreation Service Area	42,189
6		Post-Secondary Education	667,189
7		Land Trust	1,128,756
8		Nikiski Senior Service Area	261,210
9		Solid Waste	9,036,945
10		Central Kenai Peninsula Hospital	3,846,139
11		South Kenai Peninsula Hospital	3,541,916
12	SECTION 5.	That \$2,571,245 is appropriated in the School Debt Service	Fund for the fiscal
13		year beginning July 1, 2012 and ending June 30, 2013.	
14	SECTION 6.	That \$1,881,950 is appropriated in the Solid Waste Debt Ser	rvice Fund for the
15		fiscal year beginning July 1, 2012 and ending June 30, 2013.	
16	SECTION 7.	That \$190,378 is appropriated in the Central Emergency Service	vices Debt Service
17		Fund for the fiscal year beginning July 1, 2012 and ending Jur	ne 30, 2013.
18	SECTION 8.	That \$3,625,975 is appropriated in the Central Kenai Peninsul	a Hospital Service
19		Area Debt Service Fund for the fiscal year beginning July 1	, 2012 and ending
20		June 30, 2013.	
21	SECTION 9.	That \$1,986,872 is appropriated in the South Kenai Peninsula	a Hospital Service
22		Area Debt Service Fund for the fiscal year beginning July 1	, 2012 and ending
23		June 30, 2013.	
24	SECTION 10.	That appropriations for the Capital Projects Funds for the fise	cal year beginning
25		July 1, 2012 and ending June 30, 2013 are as follows:	

1			
2		School Revenue	\$1,050,000
3		Solid Waste	70,000
4		General Government	376,059
5		Service Areas:	
6		Nikiski Fire	95,000
7		Anchor Point Fire and Emergency	60,000
8		Central Emergency	832,800
9		Kachemak Emergency	30,000
10		North Peninsula Recreation	20,000
11		South Kenai Peninsula Hospital	1,365,497
12	SECTION 11.	That appropriations for the Internal Service Funds for the	fiscal year beginning
13		July 1, 2012 and ending June 30, 2013 are as follows:	
14		Insurance and Litigation	\$3,427,581
15		Health Insurance Reserve	6,178,536
16		Equipment Replacement	700,000
17	SECTION 12.	That the FY2013 budget of the Kenai Peninsula Borough	h, as submitted to the
18		Assembly on May 1, 2012, is incorporated as a part	of this ordinance to
19		establish the appropriations assigned to the various depa	artments and accounts
20		and the positions authorized therein.	
21	SECTION 13.	That funds reserved for outstanding encumbrances as o	of June 30, 2012 are
22		reappropriated for the fiscal year beginning July 1, 2012	and ending June 30,
23		2013.	
24	SECTION 14.	That this ordinance takes effect at 12:01 a.m. on July 1, 20	12.

1

1 ENACTED BY THE ASSEMBLY OF THE KENAI PENINSULA BOROUGH THIS *

2 **DAY OF * 2012.**

Gary Knopp, Assembly President

ATTEST:

Johni Blankenship, Borough Clerk

Yes:

No:

Absent:



144 North Binkley Street ● Soldotna, Alaska 99669-7520 Toll-free within the Borough: 1-800-478-4441 **PHONE**: (907) 262-4441 ● **FAX**: (907) 262-1892 www.borough.kenai.ak.us

> MIKE NAVARRE BOROUGH MAYOR

MEMORANDUM

TO: Gary Knopp, Assembly President Members, Kenai Peninsula Borough Assembly

Mike Navarre, Mayor P.O. Jan M.N. **THRU:**

FROM: Craig Chapman, Director of Finance Cchapma

DATE: April 18, 2012

SUBJECT: Ordinance 2012-19, Appropriating Funds for Fiscal Year 2013

Ordinance 2012-19 appropriates the money necessary to fund the borough's annual budget for fiscal year July 1, 2012 to June 30, 2013 (FY13). The amounts included in the ordinance correspond with those appearing in the FY13 Kenai Peninsula Borough Proposed Budget as presented to the assembly on May 1, 2012.

Public hearings on May 15, 2012 and on June 5, 2012 are requested.

Office of the Borough Clerk

144 North Binkley Street Soldotna, AK 99669 Phone 907-714-2160 Fax 907-714-2388 Johni Blankenship, MMC Borough Clerk

MEMORANDUM

To:	Assembly President Gary Knopp
	Members of the Assembly

Thru: Johni Blankenship, Borough Clerk

From: Katie Ring, Borough Clerk Secretary k p

Date: May 1, 2012

Re: Protest of Liquor License Renewal Due to Unpaid Taxes

In accordance with KPB 7.10.020, the Borough Assembly shall cause protest to be filed with the State Alcohol Beverage Control Board on any type of application submitted for the sale of alcoholic beverages, when Borough records indicate the applicant is in violation of Borough tax ordinances and regulations. The KPB Finance Department has reviewed the tax account listed below and found it to be in arrears as follows:

TKL Associates LLC dba Trophy King Lodge......Due \$ 7815.36

RECOMMENDATION:

That the Assembly protest the renewal of the above listed liquor license due to unpaid taxes due to the Borough.

cc: Above - named applicant

Memorandum

То:	Johni Blankenship, Borough Clerk
Thru:	Craig Chapman, Finance Director CChyp
From:	W Lauri Lingafelt, Delinquent Accounts Specialist
Date:	April 19, 2012
Subject:	Liquor License Renewal

The Finance Department has reviewed all relevant tax accounts related to the following businesses and found the licensees to be delinquent as follows:

License Location---Kenai Peninsula Borough License #4563 Lodge TKL Associates LLC dba <u>Trophy King Lodge</u> 6756 Lupine Cr Arvada, CO 80007 (Premise: 24915 Driftwood Court)

Real Property Tax #15914128 (premise)	\$7,516.02
Real Property Tax #15914122	<u>\$ 299.34</u>
Total Due	\$7,815.36

Office of the Borough Clerk

144 North Binkley Street Soldotna, AK 99669 Phone 907-714-2160 Fax 907-714-2388 Johni Blankenship, MMC Borough Clerk

MEMORANDUM

то:	Gary Knopp, Assembly President Kenai Peninsula Borough Assembly Members
THRU:	Johni Blankenship, Borough Clerk 🔑
FROM:	Katie Ring, Borough Clerk Secretary KR
DATE:	April 19, 2012
RE:	Protest of Liquor License Renewal – Longemere Lake Liquor Store

The KPB Finance Department has reviewed all relevant tax accounts related to **LL Liquor Store**, **Inc. dba Longmere Lake Liquor Store** and found that they are not currently/properly registered for sales tax collection.

Pursuant to KPB 7.10.020(A)(1) and (B), the assembly shall cause a protest to be filed with the Alaska Beverage Control Board for renewal of a liquor license when Borough records indicate that the applicant and/or transferor is in violation of Borough sales, and/or personal and real property tax ordinances and regulations, and has failed to comply with any of the filing, reporting or payment provisions of Borough ordinances or regulations.

RECOMMENDATION:

That the Assembly protest the renewal of the referenced liquor license due to non-compliance of Borough ordinances and regulations.

cc: Above-named applicant

Memorandum

То:	Johni Blankenship, Borough Clerk
Thru:	Craig Chapman, Finance Director
From:	VLauri Lingafelt, Delinquent Accounts Specialist
Date:	April 19, 2012
Subject:	Liquor License Renewal

The Finance Department has reviewed all relevant tax accounts related to the following business and found the licensee not to be in compliance as follows:

License Location---Kenai Peninsula Borough License #1644 Package Store LL Liquor Store Inc. dba Longmere Lake Liquor (Premise: 36590 Balsma Fir Cir Soldotna, AK 99669) PO Box 671091 Chugiak, AK 99567

Reason of Protest:

Owner of Liquor License application is not currently registered for sales tax collection.

Kenai Peninsula Borough Assembly Committees 2011 – 2012

ASSEMBLY COMMITTEES

- Finance Committee Bill Smith, Chair Ray Tauriainen, Vice Chair Gary Knopp
- Lands Committee
 Sue McClure, Chair
 Brent Johnson, Vice Chair
 Ray Tauriainen
- Policies & Procedures Committee Mako Haggerty, Chair Charlie Pierce, Vice Chair Linda Murphy
- Legislative Committee Hal Smalley, Chair Linda Murphy, Vice Chair All Assembly Members
- President Pro Tem Bill Smith

OTHER BOROUGH & SCHOOL DISTRICT COMMITTEES

- KPB Emergency Planning [VACANT] Gary Knopp, Alternate
- Planning Commission Representative
 Ray Tauriainen
 Bill Smith, Alternate
- School Board Charlie Pierce Brent Johnson, Alternate Ray Tauriainen, Alternate

SERVICE AREA BOARD LIAISONS

- Anchor Point Fire & EMS Mako Haggerty
- Bear Creek Fire Sue McClure
- CES/CPEMS Brent Johnson
- Central Peninsula General Hospital
 Gary Knopp, Charlie Pierce, Linda Murphy
- Kachemak Emergency Service Area
 Mako Haggerty
- KPB Roads Gary Knopp, Charlie Pierce
- Lowell Point Emergency SA Sue McClure
- Nikiski Seniors Ray Tauriainen
- Nikiski Fire Ray Tauriainen
- North Peninsula Recreation Ray Tauriainen
- Seward/Bear Creek Flood SA Sue McClure
- South Peninsula Hospital Mako Haggerty, Bill Smith

NON-BOROUGH COMMITTEES

- Cook Inlet Aquaculture
 Brent Johnson
 [VACANT], Alternate
- Cook Inlet R.C.A.C. Grace Merkes, Term Expires March, 2014
- Economic Development District Linda Murphy, Term Expires 12/31/13 Hal Smalley, Term Expires 12/31/14
- Kenai Peninsula College Council Hal Smalley, Term Expires 06/30/14
- Kenai River Special Management Area Advisory Board Brent Johnson [VACANT], Alternate
- Prince William Sound R.C.A.C. Blake Johnson, Term Expires May, 2013